

U.S. Department of Housing and Urban Development

451 Seventh Street, SW Washington, DC 20410 www.hud.gov

espanol.hud.gov

Environmental Assessment Determinations and Compliance Findings for HUD-assisted Projects 24 CFR Part 58

Project Information

Project Name: CDBG-DR Bagpipe Road Improvements

Responsible Entity: Lexington County

State/Local Identifier: South Carolina/Lexington County

Preparer: Cliff Jarman, Tetra Tech, Inc.

Certifying Officer Name and Title: Lynn Sturkie, County Administrator

Consultant (if applicable): Tetra Tech, Inc.

Point of Contact: John Bock, john.bock@tetratech.com

Project Location: Bagpipe Road, Lexington County (see Project Area Map in Appendix A)

Additional Location Information: None

Direct Comments to: Sandy Fox, Grants Manager; sfox@lex-co.com

Description of the Proposed Project [24 CFR 50.12 & 58.32; 40 CFR 1508.25]:

The proposed project will improve the resiliency of a section of Bagpipe Road, approximately 5.1 miles southeast of Batesburg-Leesville, Lexington County, South Carolina. Bagpipe Road is a dirt road that runs northeast-southwest between Quattlebaum Road and Samaria Highway.

The proposed project involves improvement of approximately 1.3 miles of Bagpipe Road between Quattlebaum Road and Fairview Road (US Highway 178). The improved road would primarily follow the existing alignment. A new alignment would be constructed for the portion of the road that currently crosses the pond dam just south of the intersection with Bright Leaf Road. A new crossing of Thrasher Branch would be constructed just downstream (southeast) of the pond dam.

Where the new road alignment crosses Thrasher Branch, a culvert or culverts would be installed, and the road would be elevated above grade to accommodate those culverts; while the design is still in development, possible culvert configurations are two 36-inch culverts or one 48-inch culvert. A new roadway would be constructed to route Bagpipe Road southeast of its existing

alignment over the new stream crossing and connect it back to the existing road. The existing portions of Bagpipe Road (between Fairview Road and the new alignment and between the new alignment and Quattlebaum Road) would be widened, regraded, and paved.

Where the new road alignment crosses Lightwood Knot Creek, the existing corrugated metal pipe culverts would be replaced with box culverts or bridge-sized culverts, though the design is still in development. Depth of disturbance is expected to be no more than 8 feet below the current ground surface.

Currently, Lexington County does not have a uniform, dedicated, right-of-way (ROW) along the existing road. A new 50-foot ROW (25 feet on either side of the road center) would be acquired for the improved road. Except for the new alignment, the improved road would primarily follow the existing alignment. Additional ROW may be needed for drainage easements at portions of the road; these easements are estimated to add an additional 25 feet on either side of the road centerline. This 100-foot-wide project corridor is expected to encompass all project activity areas, including those needed for staging equipment, vehicles, and supplies.

As for the proposed improvements to the existing road, the new stream crossing and road alignment would affect up to a 100-foot-wide project corridor. Because the specific road alignment and the stream crossing design or exact location have not been finalized, a larger potential project area is evaluated in this assessment to encompass the potential location of the future stream crossing and connecting road segments. The larger project area extends up to 500 feet north and south of the pond dam and 200 feet southeast of the centerline of the current road.

Construction activities for the new stream crossing include excavating/reshaping the streambed and banks to allow for installation of culvert(s), burial of the culvert(s), and construction of a paved crossing over the culvert(s). Depth of disturbance is expected to be no more than 8 feet below the current ground surface.

Construction of the new connecting road segments to allow for smooth transition to and from the existing road would include grading and filling along new road paths and surfacing by use of 2-inch Hot Mix Asphalt Surface Course Type C and 6-inch Graded Aggregate Base Course. Depth of disturbance is expected to be no more than 6 feet below the current ground surface. Following completion of these project activities, the segment of Bagpipe Road that currently crosses the dam would no longer be used for through traffic and would no longer be maintained by Lexington County. Depth of disturbance is expected to be no more than 6 feet below the current ground surface.

Construction activities for the improvements to the existing road include clearing vegetation, grubbing, relocating utility infrastructure, fine grading, and surfacing by use of 2-inch Hot Mix Asphalt Surface Course Type C and 6-inch Graded Aggregate Base Course. The new road and associated drainage would be designed and constructed to carry a 25-year storm event. Where needed, the project also would involve erosion repairs and slope stabilization. Depth of disturbance is expected to be no more than 6 feet below the current ground surface.

In total, the proposed project would result in roughly 1.3 miles of new paved road with improved drainage.

The design of the intersection of Bagpipe Road with Fairview Road calls for minimal change to the current intersection. Subject to approval by the South Carolina Department of Transportation, no new turn lanes or acceleration/deceleration lanes would be constructed. If necessary, detour plans for resident and emergency access would be determined during design phase.

Modification of existing utilities, including movement of existing lines, will be coordinated with the utility providers. Easements for utilities would be the responsibility of the individual utility providers.

Details presented in this review represent bounding conditions such that any changes to the project are expected to result in a smaller construction footprint and fewer impacts. Any other substantive changes to the scope of work of the proposed activity would require reevaluation of compliance with the National Environmental Policy Act (NEPA) and other laws and Executive Orders.

This review addresses all U.S. Department of Housing and Urban Development (HUD) NEPA requirements under 24 CFR Part 58. However, it does not address all federal, state, and local requirements. Acceptance of federal funding requires the recipient to comply with all federal, state, and local laws, and obtain all appropriate federal, state, and local environmental permits and clearances for this project.

Statement of Purpose and Need for the Proposal [40 CFR 1508.9(b)]:

Bagpipe Road is vulnerable to flooding and erosion issues that affect public safety response and access for citizens and cause temporary road closures. Storms in 2015 washed out a crossline culvert pipe under Bagpipe Road near Quattlebaum Road. The purpose of the proposed project is to mitigate effects of future flooding and erosion issues by stabilizing the road surface and improving existing storm drainage features. This would limit the number of temporary road closures affecting public safety response and access for residents. Without the proposed project, Bagpipe Road would remain vulnerable to flooding and erosion.

Existing Conditions and Trends [24 CFR 58.40(a)]:

Bagpipe Road is a dirt road that runs northeast-southwest between Quattlebaum Road and Samaria Highway. The road crosses over two perennial water courses: Thrasher Branch and Lightwood Knot Creek. The road crosses the dam of a man-made water body 3,000 feet northeast of Fairview Road. The road is graded and is wide enough for two vehicles to pass each other. Portions of the road have drainage ditches along one or both sides of the road. This disturbed area is up to 26 feet wide along the road corridor. A portion of the project area is undeveloped, is densely populated with trees and other vegetation, and includes part of Thrasher Branch.

Funding Information

Grant Number	HUD Program	Funding Amount
5IN001	CGBG-DR	\$2,116,957.50

Estimated Total HUD Funded Amount:

\$2,116,957.50

Estimated Total Project Cost (HUD and non-HUD funds) [24 CFR 58.32(d)]: \$2,116,957.50

Compliance with 24 CFR 50.4, 58.5, and 58.6 Laws and Authorities

Record below the compliance or conformance determinations for each statute, executive order, or regulation. Provide credible, traceable, and supportive source documentation for each authority. Where applicable, complete the necessary reviews or consultations and obtain or note applicable permits of approvals. Clearly note citations, dates/names/titles of contacts, and page references. Attach additional documentation as appropriate.

Compliance Factors: Statutes, Executive Orders, and Regulations listed at 24 CFR §58.5 and §58.6	Are formal compliance steps or mitigation required?	Compliance determinations
STATUTES, EXECUTIVE Ol and 58.6	RDERS, AND R	EGULATIONS LISTED AT 24 CFR 50.4
Airport Hazards 24 CFR Part 51 Subpart D	Yes No	Requirements of 24 CFR Part 51 Subpart D prohibit incompatible land uses on property within runway protection zones, clear zones, and accident potential zones. Projects require additional review if they are within 2,500 feet of a civil airport or 15,000 feet of a military airport.
		The project would not involve incompatible uses, such as construction of new homes, substantial rehabilitation of existing homes, acquisition of undeveloped land, activities that significantly prolong the physical or economic life of existing incompatible facilities or change uses of the facilities to incompatible uses, activities that significantly increase density or number of people at the site, or activities that introduce explosive, flammable, or toxic materials to the area.
		The National Plan of Integrated Airport Systems (NPIAS) was reviewed for civil, commercial service airports near the project area. As shown on the Airport Map in Appendix A, no civilian airports are within 2,500 feet of the project area, and no military airports are within 15,000 feet of the project area.
		No further compliance activities are necessary.
G (IR) P		Source: Appendix A: Airports Map
Coastal Barrier Resources Coastal Barrier Resources Act, as amended by the Coastal Barrier	Yes No	HUD financial assistance may not be used for most activities in units of the Coastal Barrier Resources System (CBRS). There are 584 CBRS units, encompassing approximately 1.3 million

Improvement Act of 1990 [16 USC 3501]			acres of land and associated aquatic habitat, 23 of which are along the Atlantic coast of South Carolina. The proposed project area is not within a CBRS unit.
			Source: Appendix A: Coastal Barrier Resources Map
Flood Insurance Flood Disaster Protection Act of 1973 and National Flood Insurance Reform Act of 1994 [42 USC 4001-4128 and 42 USC 5154a]	Yes	No 🖂	A portion of the project area is in the 100-year Special Flood Hazard Area (SFHA), as indicated on the Federal Emergency Management Agency (FEMA) Flood Insurance Rate Map (FIRM) Community Panel Number 45063C0330J, effective on July 5, 2018. Approximately 0.62 acre of the project area at the eastern end of Bagpipe Road is in 100-year floodplain zone A.
			Lexington County is a participant in the National Flood Insurance Program (NFIP) requiring adoption and enforcement of floodplain management regulations that meet or exceed the minimum NFIP standards and requirements.
			The project would not involve construction of any insurable buildings. Lexington County would ensure that all project activities meet local flood damage prevention requirements.
			No further compliance activities are necessary.
			Source: Appendix A: Floodplain Management Map
STATUTES, EXECUTIVE ORD	ERS, AN	D REGU	ULATIONS LISTED AT 24 CFR 50.4 & 58.5
Clean Air Clean Air Act, as amended, particularly section 176(c) & (d); 40 CFR Parts 6, 51, 93	Yes	No	According to the U.S. Environmental Protection Agency (EPA) Green Book Criteria Pollutant Nonattainment Summary Report, Lexington County, South Carolina, is not within a nonattainment area or maintenance area for any of the criteria pollutants.
			Air quality effects related to the project would be limited to the area and duration of construction. Implementation of standard best management practices (BMP) would control dust and other emissions during construction activities. Increases in traffic are not anticipated as a result of the project, and therefore would not be likely to contribute to air emissions.
			No further compliance activities are necessary.
			Source: Appendix C

Coastal Zone Management Coastal Zone Management Act, sections 307(c) & (d)	Yes No	The project area is not within the Coastal Zone Management Act as defined by the State's Coastal Zone Management Program. The project would not adversely affect the coastal zone. No further compliance activities are necessary. Source: Appendix A: Coastal Zone Map
Contamination and Toxic Substances 24 CFR Part 50.3(i) & 58.5(i)(2)	Yes No	HUD policy requires that project sites and adjacent areas be free of hazardous materials, contamination, toxic chemicals and gases, and radioactive substances that could affect the health and safety of property occupants. Under 24 CFR Part 58.5(i)(2)(i), a review was completed to determine whether hazardous materials, contamination, toxic chemicals and gases, or radioactive substances are present and may affect the health and safety of occupants or conflict with the intended property use.
		The project would not remove or add residents from the vicinity of these listed facilities and, therefore, would not expose new populations to hazards or nuisances. The intended use of the project area, similar to the existing use, would not be affected by listed facilities.
		A site inspection of the original project area conducted on March 22, 2021, did not find indications of petroleum storage, polychlorinated biphenyls (PCB), hazardous operations, or other evidence of site contamination or recognized environmental conditions (RECs). On December 12, 2021, an additional site inspection of the portion of the project area where the new alignment would be constructed, just south of the intersection with Bright Leaf Road, also did not find evidence of petroleum storage, PCBs, hazardous operations, site contamination, or other RECs.
		Site contamination was evaluated by examining EPA's NEPAssist mapping and the EPA Facility Registry Service (FRS): Facility Interests Dataset digital spatial data for Superfund (National Priority List [NPL]) and Brownfields (Assessment Cleanup and Redevelopment Exchange System [ACRES]) sites within 1 mile of the project area and Resource Conservation and Recovery Act (RCRA), Toxic Release Inventory System (TRIS), and Toxic Substances

		G . 14 . (TGG!)
		Control Act (TSCA) sites within 3,000 feet of the project area.
		No NPL or ACRES facilities were identified within 1 mile of the project area. No FRS listings were identified within 3,000 feet of the project area.
		Lexington County would implement measures to minimize exposure of workers and the public to any hazardous materials that may be discovered during construction, including preparation of a soil management plan to manage any contaminated soil that may be encountered during construction.
		Source: Appendix A: Contamination and Toxic Substances Maps
Endangered Species Endangered Species Act of 1973, particularly section 7; 50 CFR Part 402	Yes No	Review of this project area was completed using an Official Species List from the U.S. Fish and Wildlife Service's (USFWS) Information for Planning and Consultation (IPaC) website. Identified species of concern in the vicinity of the project area are:
		 Red-cockaded woodpecker (<i>Picoides borealis</i>, endangered) Smooth coneflower (<i>Echinacea laevigata</i>, endangered) Monarch butterfly (<i>Danaus plexippus</i>) – candidate.
		No critical habitats have been designated for these species, and no critical habitats were identified within the project area.
		The South Carolina Department of Natural Resources (SCDNR) Rare, Threatened and Endangered Species Inventory (RTESI) contains current records of the red-cockaded woodpecker within Lexington County. The SCDNR RTESI reports that the last reported instance of a red-cockaded woodpecker in Lexington County occurred more than 40 years ago.
		Smooth coneflower occurs primarily in open woods, cedar barrens, roadsides, dry limestone bluffs, utility line ROWs, and other sunny to partly sunny situations in North Carolina, South Carolina, Virginia, and Georgia. Per the 2011 USFWS Smooth Coneflower 5-year Review: Summary and Evaluation, no populations are present in Lexington County. Additionally, the smooth coneflower is not listed as an

		endangered, threatened, or at-risk (under review) species in Lexington County per the USFWS Charleston Field Office Monarch butterflies undertake long-distance migration and overwinter as adults at forested locations in Mexico and California. Adult monarch butterflies feed on nectar from a wide variety of flowers, while reproduction depends on presence of milkweed, the sole food source for larvae. In accordance with Section 7 of the Endangered Species Act, Lexington County sent a letter to USFWS dated April 26, 2021, which requested USFWS concurrence with the County's determination that this project would not likely adversely affect either the red-cockaded woodpecker or the smooth coneflower. On April 29, 2021, USFWS responded that it had found no known occurrences of any threatened or endangered species within, or in close proximity to, the project area. Following expansion of the project area, Lexington County sent a new letter to USFWS dated March 30, 2022, which requested USFWS concurrence with the County's determination that this project would not likely adversely affect the red-cockaded woodpecker and would not affect the smooth coneflower. On May 26, 2022, following its May 19 site visit that identified no habitat for the red-cockaded woodpecker, USFWS suggested via e-mail that a determination of no effect may be made for that species and that a USFWS clearance letter could be applied.
		No further compliance activities are necessary.
		Source: Appendix D
Explosive and Flammable Hazards 24 CFR Part 51 Subpart C	Yes No	Locations of HUD-assisted projects involving new residents, an increase in residential density, or introduction of new explosive and flammable hazards must have acceptable separation distances (ASD) between residences and the stationary hazardous operations that store, handle, or process chemicals or petrochemicals of an explosive or flammable nature. The proposed project does not include a hazardous facility (i.e., one that mainly stores, handles, or processes flammable or combustible

		chemicals like bulk fuel storage facilities or
		refineries). Planned activities at the project area do not include installation of storage tanks. Furthermore, the scope of the proposed project does not include development, construction, conversion, or rehabilitation activities that would increase residential densities. The project would not introduce new housing or sensitive public uses in the project area that could be exposed to explosive or flammable hazards.
		No further compliance activities are necessary.
Farmlands Protection Farmland Protection Policy Act of 1981, particularly sections 1504(b) and 1541; 7 CFR Part 658	Yes No	The Farmland Protection Policy Act (FPPA) pertains to conversion of farmland (directly or indirectly) to nonagricultural use. For the purpose of FPPA, farmland includes prime farmland, unique farmland, land of statewide or local importance, forest land, pastureland, cropland, or other land, but not water or urban built-up land. The project area contains no prime farmland soils and 10.0 acres of farmland of statewide importance. This is approximately 9.11 acres more than are currently disturbed by the existing roadway.
		The project would convert undisturbed farmland soils to non-agricultural uses. Because the project would disturb more than the 3 acres of these protected soils, it would not fall under the Natural Resources Conservation Service (NRCS) small acreage exemption of 3 acres or less.
		Form NRCS-CPA-106 for corridor projects was submitted to the NRCS for evaluation on March 16, 2021. On March 18, 2021, the NRCS provided its land evaluation information regarding the project area and foresaw no significant impact on prime and statewide important farmlands in the County.
		Following expansion of the project area, Lexington County submitted a revised Form NRCS-CPA-106 to the NRCS on August 9, 2021. On May 31, 2022, the NRCS provided its land evaluation information regarding the project area. Total scores for the relative value of farmland and the total value of the corridor were below the maximum for adverse impacts on farmland. Therefore, the proposed conversion is consistent with the FPPA. NRCS foresaw no significant impact on prime and statewide important farmlands in the County because only

		0.02 percent would be converted by the proposed project. Source: Appendix A: Farmland Soils Map and
Floodplain Management Executive Order 11988, particularly section 2(a); 24 CFR Part 55	Yes No	Appendix E A portion of the project area is in the 100-year SFHA, as indicated on the FEMA FIRM Community Panel Number 45063C0330J, effective on July 5, 2018. Approximately 0.62 acre of the project area at the eastern end of Bagpipe Road is in 100-year floodplain zone A.
		In accordance with 24 CFR Part 55, an eight-step floodplain and wetland analysis identified no practicable alternatives to the proposed project. An early public notice was published on March 4, 2021, with a comment period of 15 days. A final public notice with a 7-day comment period was published on June 3, 2021. No comments were received in response to either notice.
		No further compliance activities are necessary.
		Source: Appendix A: Floodplain Management Map and Appendix F
Historic Preservation National Historic Preservation Act of 1966, particularly sections 106 and 110; 36 CFR Part 800	Yes No	No National Register of Historic Places (NRHP)-listed or -eligible historic resources or historic districts are within or adjacent to the project area. Consultation with the South Carolina State Historic Preservation Office (SHPO) under Section 106 of the National Historic Preservation Act regarding the project began with a consultation request to that office dated February 11, 2021. On February 23, 2021, the SHPO concluded that based on the description of the proposed undertaking's Area of Potential Effect (APE) and results of an effort to identify historic properties within the APE, the project would affect no properties listed in or eligible for listing in the NRHP.
		Additional consultation was requested on March 30, 2022, regarding expansion of the project arear. On April 13, 2022, the SHPO responded and stated that its original feedback had not changed based on the new project information.
		Consultations with the Catawba Indian Nation, the Eastern Band of Cherokee Indians, and the Muscogee (Creek) Nation began with letters to

		those tribes dated April 9, 2021; no responses to those letters were received.
		No further compliance activities are necessary.
		Source: Appendix G
Noise Abatement and Control Noise Control Act of 1972, as amended by the Quiet Communities Act of 1978; 24 CFR Part 51 Subpart B	Yes No	HUD guidance at 24 CFR Part 51 requires review of potential noise generators in the vicinity of a project site, including major roadways (greater than 10,000 vehicles per day) within 1,000 feet, railroads within 3,000 feet, and military or Federal Aviation Administration-regulated airfields within 15 miles. According to the HUD Noise Guidebook, the acceptable day/night noise level (DNL) is 65 decibels (dB). The purpose of this review is to ascertain the impacts of existing noise sources in the area on new residents or other sensitive receptors.
		The CDBG-DR Bagpipe Road Improvements project would not involve establishment of new residences, an increase in residents, or introduction of other noise-sensitive uses. The project does not require further evaluation under HUD's noise regulation.
		No further compliance activities are necessary.
Sole Source Aquifers Safe Drinking Water Act of 1974, as amended, particularly section 1424(e); 40 CFR Part 149	Yes No	According to the EPA Source Water Protection, Sole Source Aquifer Protection Program, Lexington County has no sole source aquifers. The closest sole source aquifer is the Volusia-Floridan Aquifer System, approximately 343 miles south of the project area. Also, the project involves no activities that could affect sole source aquifers.
		No further compliance activities are necessary.
		Source: Appendix A: Sole Source Aquifers Map
Wetlands Protection Executive Order 11990, particularly sections 2 and 5	Yes No	As shown on the Wetlands Protection Map in Appendix A, approximately 1.90 acres of wetlands are within the project area, according to the National Wetlands Inventory (NWI) database: 0.16 acre of freshwater pond (PUBHh) and 1.74 acres of freshwater forested/shrub wetland (PFO1C) associated with Thrasher Branch and Lightwood Knot Creek. Approximately 0.21 acre of these wetlands has been disturbed by the existing road.
		A wetland and stream delineation was completed on December 19, 2021. Six wetlands (totaling 2.2 acres), a pond (0.5 acres), an intermittent

		stream (Thrasher Branch with 225.2 linear feet), and a perennial stream (Lightwood Knot Creek with 130.7 linear feet) were found within the project area. The delineation report concluded the wetlands, ponds, and streams likely would be considered jurisdictional by the U.S. Army Corps of Engineers (USACE). On January 20, 2022, Tetra Tech, on behalf of Lexington County, submitted a request for a Preliminary Jurisdictional Determination for the proposed project to the USACE Charleston District. The submittal requested evaluation and confirmation of the delineated boundaries within the proposed project area. A response has not yet been received. In accordance with 24 CFR Part 55, Floodplain Management and Protection of Wetlands, an eight-step floodplain and wetland analysis
		occurred for the project to identify possible impacts and methods to minimize potential adverse impacts in a wetland. The analysis found no practicable alternatives to the proposed project. An early public notice was published on March 4, 2021, with a comment period of 15 days. A final public notice with a 7-day comment period was published on June 3, 2021. No comments were received in response to either notice.
		To minimize impacts on the wetlands, Lexington County would obtain permits and agency approvals in accordance with Sections 401 and 404 of the Clean Water Act and implement any mitigation measures required by those permits and approvals. In addition, Lexington County would take actions during construction to preclude contamination of the wetlands by suspended solids, sediments, or any other environmentally deleterious materials; these actions would include but not be limited to implementation and maintenance of erosion and sedimentation control measures sufficient to prevent deposition of sediment and eroded soil.
		Source: Appendix A: Wetlands Map and Appendix F
Wild and Scenic Rivers	Yes No	No federally designated Wild and Scenic Rivers are within or in the immediate vicinity of the project area.

Wild and Scenic Rivers Act of		No further compliance activities are necessary.
1968, particularly section 7(b) and (c)		Source: Appendix A: Wild and Scenic Rivers Map
ENVIRONMENTAL JUSTIC	E	
Environmental Justice Executive Order 12898	Yes No	Environmental justice means assurance of protection of the environment and human health equally for all people regardless of race, color, national origin, or income. Executive Order 12898, "Federal Actions to Address Environmental Justice in Minority Populations and Low-income Populations," requires HUD to consider how federally assisted projects may exert disproportionately high and adverse human health or environmental effects on minority and low-income populations.
		The minority and low-income screening factors in EPA's EJSCREEN data were used to identify potential environmental justice populations in the area of the project. The tool uses demographic factors as general indicators of a community's potential susceptibility to environmental factors. The minority population is the percent of individuals in a block group who list their Census racial status as a race other than white alone and/or list their ethnicity as Hispanic or Latino. Low-income in this case is the percent of a Census block group's population in households where the household income is less than or equal to twice the federal poverty level. A percentage of these populations in the project area higher than the state averages is an indicator of relatively high concentrations of susceptible populations in the project area.
		The South Carolina average minority population in the EJSCREEN 2021 data was 36 percent, and the state average low-income population was 36 percent. In the area surrounding the project area, the minority population percentage is 17 percent, which is below the state average. The low-income population percentage is 52 percent, which is above the state average.
		The project would not generate adverse resource or health effects or adversely impact residential, commercial, or community facilities or services that may be of importance to environmental justice communities. The project would not disproportionately generate adverse

environmental impacts on environmental justice communities. The project would benefit these populations by stabilizing the road surface and reducing the number of temporary road closures affecting public safety response and access for residents during times of flooding. This project does not conflict with the goals of Executive Order 12898. No further compliance activities are necessary. Source: Appendix A: EPA EJSCREEN –
Minority Map, EPA EJSCREEN – Low Income Map, and EJSCREEN Report

Environmental Assessment Factors [24 CFR 58.40; Ref. 40 CFR 1508.8 &1508.27] Recorded below is the qualitative and quantitative significance of the effects of the proposal on the character, features and resources of the project area. Each factor has been evaluated and documented, as appropriate and in proportion to its relevance to the proposed action. Verifiable source documentation has been provided and described in support of each determination, as appropriate. Credible, traceable and supportive source documentation for each authority has been provided. Where applicable, the necessary reviews or consultations have been completed and applicable permits of approvals have been obtained or noted. Citations, dates/names/titles of contacts, and page references are clear. Additional documentation is attached, as appropriate. All conditions, attenuation or mitigation measures have been clearly identified.

Impact Codes: Use an impact code from the following list to make the determination of impact for each factor.

- (1) Minor beneficial impact
- (2) No impact anticipated
- (3) Minor Adverse Impact May require mitigation
- (4) Significant or potentially significant impact requiring avoidance or modification which may require an Environmental Impact Statement

Environmental Assessment Factor	Impact Code	Impact Evaluation
LAND DEVELO		Impact D Automator
Conformance with Plans / Compatible Land Use and Zoning / Scale and Urban Design	2	Lexington County does not have zoning in the project area. Bagpipe Road is an existing road. The project would not require any changes in zoning. The project is one of several road maintenance/improvement projects planned by Lexington County.
		The western end of the road goes through Inverness subdivision on the south side of the road and the Rosie Corner subdivision on the north side of the road.
		The project requires establishment of a larger easement to accommodate the wider road. Land use in parcels adjacent to Bagpipe Road would not change as a result of improvements to the existing road. The area to the southeast of the pond dam is rural undeveloped. The new stream crossing and connecting road segments would result in a change from undeveloped to transportation.
Soil Suitability/ Slope/ Erosion/ Drainage/ Storm Water Runoff	3	Bagpipe Road is vulnerable to flooding and erosion issues. The purpose of the proposed project is to mitigate effects of future flooding and erosion issues by stabilizing the road surface and improving existing storm drainage features.
		The design of the road includes drainage ditches and other features to control stormwater runoff and minimize soil erosion where needed.

		Lexington County would complete a geotechnical investigation and implement all resulting recommended measures. Additionally, surface runoff and ponding would be controlled during construction with proper site grading, berm construction around exposed areas, and installation of sump pits with pumps.
Hazards and Nuisances including Site Safety and Noise	3	The proposed project, once constructed, would not create any new hazards or nuisances or create any new site safety or noise issues. During construction, access roads, driveways, and utilities would be temporarily disturbed while they are realigned to the new road footprint. During implementation of the project, grading, paving, and revegetation activities may result in temporary elevation of ambient noise levels in immediate areas around active construction areas. Noise impacts would be addressed by conducting these activities in accordance with local noise regulations and with proper construction equipment maintenance.
Energy Consumption	2	The project would not involve any change in energy demand. Regional energy use would not change

Environmental	Impact				
Assessment Factor	Code	Impact Evaluation			
SOCIOECONOM	IIC				
Employment and Income Patterns	1	Temporary employment of workers related to construction activities would result, but no new permanent jobs would be created as a result of this project. These workers are expected to come from the greater region. The proposed project would not negatively impact employment or income patterns.			
Demographic Character Changes, Displacement	2	The proposed project would not result in demographic character changes or displacement. Due to the nature of the project area, no relocations or demolition of residential structures or businesses would take place as part of this project.			

Environmental	Impact	
Assessment Factor	Code	Impact Evaluation
COMMUNITY F.	ACILITIE	S AND SERVICES
Educational and Cultural Facilities	2	The project would not result in any change to regional or local area educational and cultural facilities or increase demand for them.
Commercial Facilities	3	Any commercial facilities along Bagpipe Road may be impacted slightly due to temporary access difficulties during construction. The resulting long-term beneficial impact would be better access during rain events. The project would not increase demand for commercial facilities.

Health Care and Social Services	2	Health care and social services facilities would not be impacted by the proposed project. The proposed project would benefit access to health care and social services by the public, as well as emergency vehicle access to the area during storm events. The project would not increase demand for these facilities.
Solid Waste Disposal / Recycling	3	Grubbing and grading along the existing road would generate solid waste. Project-wide salvaging/recycling of materials would occur as determined feasible with other program requirements. All other waste materials would be taken to the appropriate landfills. A solid waste management plan would be developed and implemented to ensure all potentially hazardous solid waste is handled properly, and that daily capacities of landfills and other solid waste facilities would not be exceeded.
Waste Water / Sanitary Sewers	3	The proposed project could temporarily impact wastewater and sewer service because of possible necessary movement of utilities to adjust to the new road and easements. The project would not increase demand for service.
Water Supply	3	The proposed project could temporarily impact water service because of possible necessary movement of utilities to adjust to the new road and easements. The project would not increase demand for service.
Public Safety - Police, Fire and Emergency Medical	1	The proposed project would improve access by police, fire, and emergency medical resources to the area during flood events. The project would not increase demand for these services.
Parks, Open Space and Recreation	2	The proposed project would not create or destroy any new parks, open space, or recreational activities. It also would not increase use of those facilities.
Transportation and Accessibility	3	The proposed project would result in minor temporary traffic increases and access issues during construction. A traffic and transportation management plan would be implemented to address those short-term traffic effects and to indicate the safest routes during construction. The long-term impacts would be beneficial because of improved access during heavy rain events. The road widening and drainage improvements would allow emergency service providers access to residents and businesses.

Environmental	Impact				
Assessment Factor	Code	Impact Evaluation			
NATURAL FEATU	RES				
Unique Natural	2	No unique natural features or groundwater resources are present			
Features,		in the project area or would be affected by the proposed project.			
Water Resources		The project would affect surface water resources because of			
		necessity to cross two streams, Thrasher Branch and Lightwood			
		Knot Creek. The new road would no longer cross the dam of the			
		man-made pond on the northwestern side of Bagpipe Road drains			

		into Thrasher Branch. The new stream crossing would include a culvert for the surface water flow. Project effects on the streams would be minor.
Vegetation, Wildlife	3	Most proposed project activities would occur along the existing road. Widening of the road would necessitate some grubbing adjacent to the existing road, resulting in removal of some wildlife habitat.
		The Migratory Bird Treaty Act of 1918 (MBTA) prohibits taking, attempting to take, capturing, killing, selling/purchasing, possessing, transporting, and importing migratory birds (including ground-nesting species), their eggs, parts, and nests, except when specifically authorized by the Department of the Interior. The MBTA also prohibits harassment of nesting birds and young during the breeding season. Removal of trees and other vegetation during project construction may affect migratory birds. Prior to any vegetation clearing that would occur between March 15 and September 15, Lexington County would employ a qualified biologist to conduct pre-construction surveys for bird nests and eggs to avoid impacts on migratory birds.
Other Factors		No other factors were identified that would be affected by the proposed project.

Additional Studies Performed:

None

Field Inspection (Date and completed by):

Lee Harley performed site inspections of the project area on March 22 and December 12, 2021.

List of Sources, Agencies and Persons Consulted [40 CFR 1508.9(b)]:

List of Appendices

Appendix A: Maps

Appendix B: Site Inspection Report

Appendix C: Clean Air

Appendix D: Endangered Species Appendix E: Farmlands Protection

Appendix F: Floodplain Management and Wetlands Protection

Appendix G: Historic Preservation

List of Permits Obtained:

None

Public Outreach [24 CFR 50.23 & 58.43]:

An early floodplain notice appeared in the *Lexington Chronicle* on March 4, 2021. A final floodplain notice appeared in the *Lexington Chronicle* on June 3, 2021. A combined Notice of

Finding of No Significant Impact and Notice of Intent to Request Release of Funds will appear in a local newspaper. All known interested parties will receive copies of that public notice.

Cumulative Impact Analysis [24 CFR 58.32]:

The proposed project is one of several road and drainage improvement and flood mitigation projects that Lexington County expects to undertake to mitigate damage, reduce future risk of flooding, increase public safety, and create more resilient infrastructure. Lexington County proposes similar projects on Charles Town Road, Culler Road, Volliedale Drive, Gary Hallman Circle, and Crout Pond Way/Nathan Miller Road. Collectively, these projects would improve approximately 9.6 miles of road subject to repeated flooding. The CDBG-DR Bagpipe Road Improvements project would contribute to these beneficial impacts. However, it and the abovecited projects also would adversely affect air quality, noise, wetlands, utilities, and traffic and transportation, although these adverse effects are expected to be insignificant because the abovecited projects are not in similar geographic locations, are not likely to overlap temporally, and would implement mitigation measures and BMPs to reduce their impacts. Associated reductions in flooding, erosion, and roadway damage are unlikely to result in increased use and would not result in increased potential for development in the immediate area in the long-term.

Alternatives [24 CFR 58.40(e); 40 CFR 1508.9]

Due to the location of the existing road, the No Action Alternative is the only alternative to the Proposed Action. Because its purpose is to improve the existing road, the proposed project is limited to the location of Bagpipe Road, and no other location was considered.

No Action Alternative [24 CFR 58.40(e)]:

Under the No Action Alternative, Bagpipe Road would remain vulnerable to flooding and erosion due to storm events. Impairment of public safety vehicle access would continue. Residents, structures, and infrastructure would remain subject to damaging floods, and exposure of residents to health and safety hazards and economic hardships from flooding would continue.

Summary of Findings and Conclusions:

This Environmental Assessment finds that proposed activities for this project would exert no significant adverse impact on quality of the human environment. The proposed project would be an appropriate use of Community Development Block Grant – Disaster Recovery (CDBG-DR) funds. The project's financial component would increase resiliency of the immediate area and help area families and business owners during heavy rain events. The proposed project does not require preparation of an Environmental Impact Statement.

Mitigation Measures and Conditions [40 CFR 1505.2(c)]

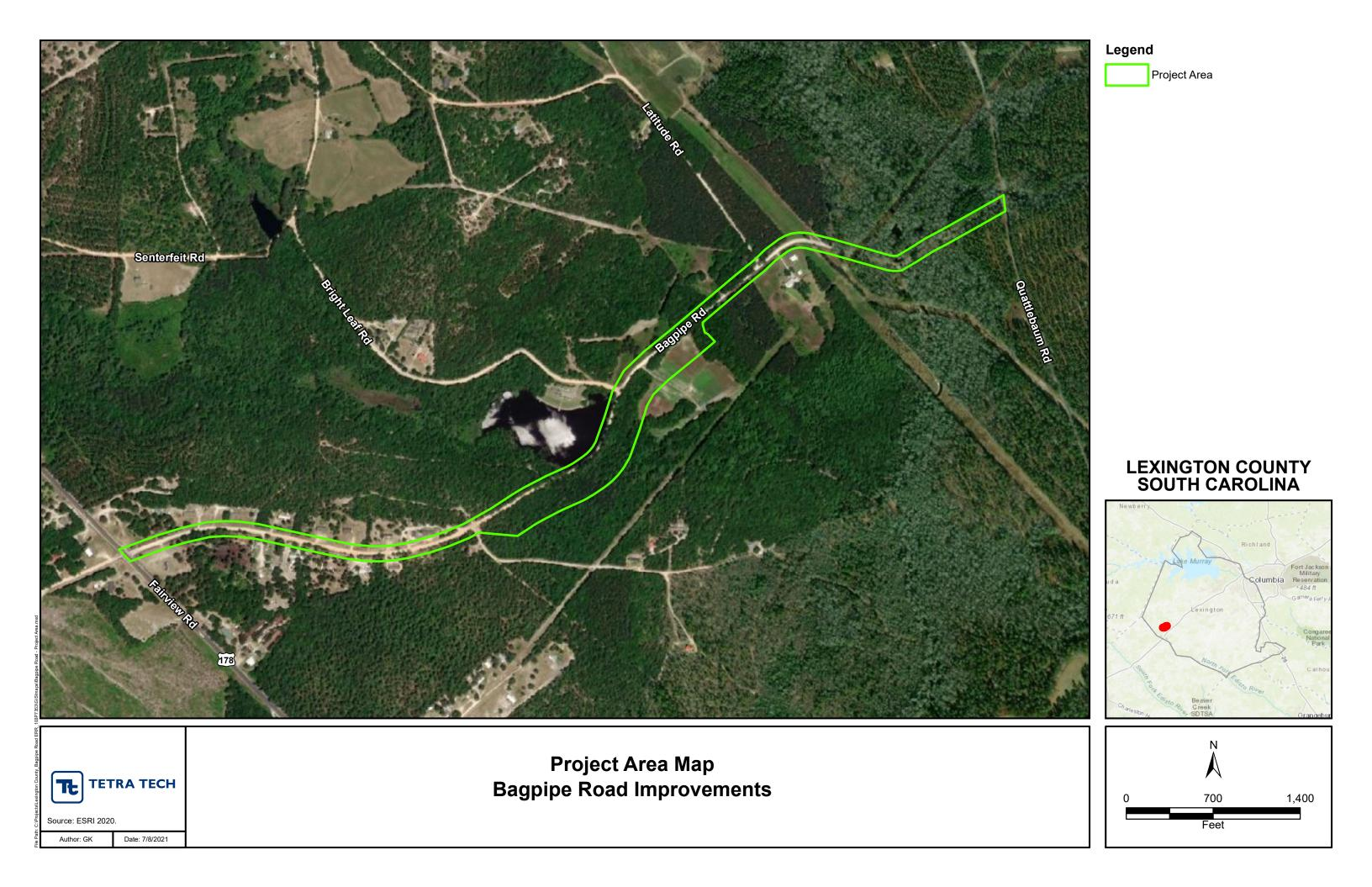
Summarize below all mitigation measures adopted by the Responsible Entity to reduce, avoid, or eliminate adverse environmental impacts and to avoid non-compliance or non-conformance with the above-listed authorities and factors. These measures/conditions must be incorporated into project contracts, development agreements, and other relevant documents. The staff responsible for implementing and monitoring mitigation measures should be clearly identified in the mitigation plan.

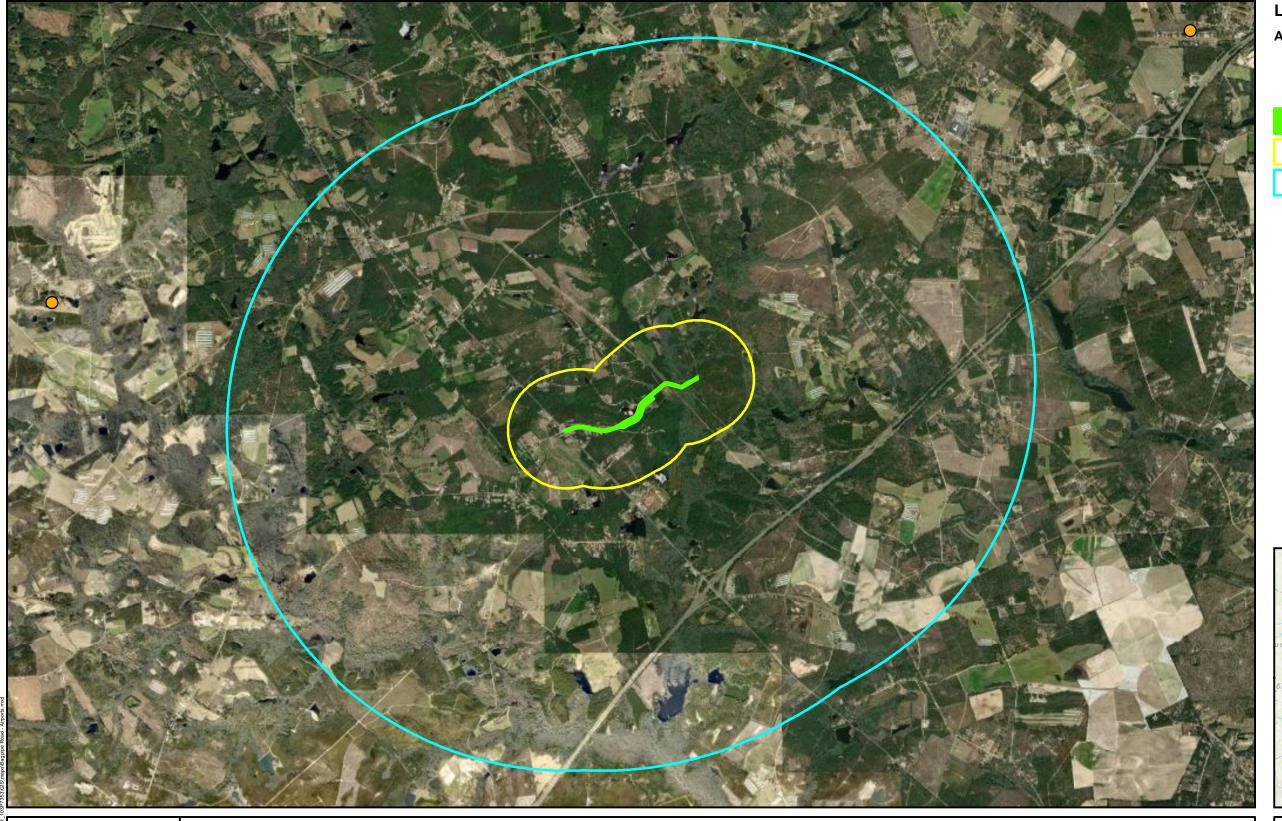
Law, Authority, or Factor	Mitigation Measure
Wetlands Protection	Where project activities encounter wetlands and other jurisdictional waters, Lexington County would limit them to the existing width of disturbance along Bagpipe Road, wherever possible. In addition, Lexington County would take actions during construction to preclude contamination of the wetlands by suspended solids, sediments, or any other environmentally deleterious materials, including but not limited to implementing and maintaining erosion and sedimentation control measures sufficient to prevent deposition of sediment and eroded soil.
Wetlands Protection	Lexington County would obtain permits and agency approvals in accordance with Sections 401 and 404 of the Clean Water Act and implement any mitigation measures required by those permits and approvals.
Soil Suitability/ Slope/ Erosion/ Drainage/ Storm Water Runoff	Lexington County would complete a geotechnical investigation and implement all resulting recommended measures.
Hazards and Nuisances including Site Safety and Noise	Lexington County would conduct project activities in accordance with local noise regulations and would properly maintain its construction equipment.
Hazards and Nuisances including Site Safety and Noise	Lexington County would apply standard BMPs, such as coordination with utility providers in marking existing underground infrastructure, slow excavation near utilities, construction fencing, and detours to protect workers and the public from hazards, during construction.
Solid Waste Disposal/Recycling	Lexington County would develop and implement a solid waste management plan to ensure that all potentially hazardous solid waste is handled properly and that daily capacities of landfills and other solid waste facilities are not exceeded.
Transportation and Accessibility	Lexington County would develop and implement a traffic and transportation management plan to minimize traffic effects during the construction phase.
Vegetation, Wildlife	For any vegetation clearing that would occur between March 15 and September 15, Lexington County would employ a qualified biologist to conduct pre-construction surveys for bird nests and eggs to avoid impacts on migratory birds.

Finding of No Significant Impact [24 CFR 58.40(g)(1); 40 CFR 1508.27] The project will not result in a significant impact on the quality of the human environment. Finding of Significant Impact [24 CFR 58.40(g)(2); 40 CFR 1508.27] The project may significantly affect the quality of the human environment.
Preparer Signature: Clifford Januar Date: 06/17/22 Name/Title/Organization: Safford JARMAN
SENSOR ENVERONMENTAL SCIENT #57, TETRA TRUIT Certifying Officer Signature: Lyn Stul Date: 6-17-22 Name/Title: Lynn Sturkie County Administrator
This original, signed document and related supporting material must be retained on file by the Responsible Entity in an Environmental Review Record (ERR) for the activity/project (ref: 24 CFR Part 58.38) and in accordance with recordkeeping requirements for the HUD program(s).

Determination:

Appendix A Maps





Legend

Airports

Private Use

Public Use

Project Area

2,500-Foot Project Area

15,000-Foot Project Area

LEXINGTON COUNTY SOUTH CAROLINA



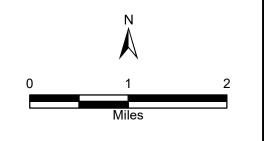


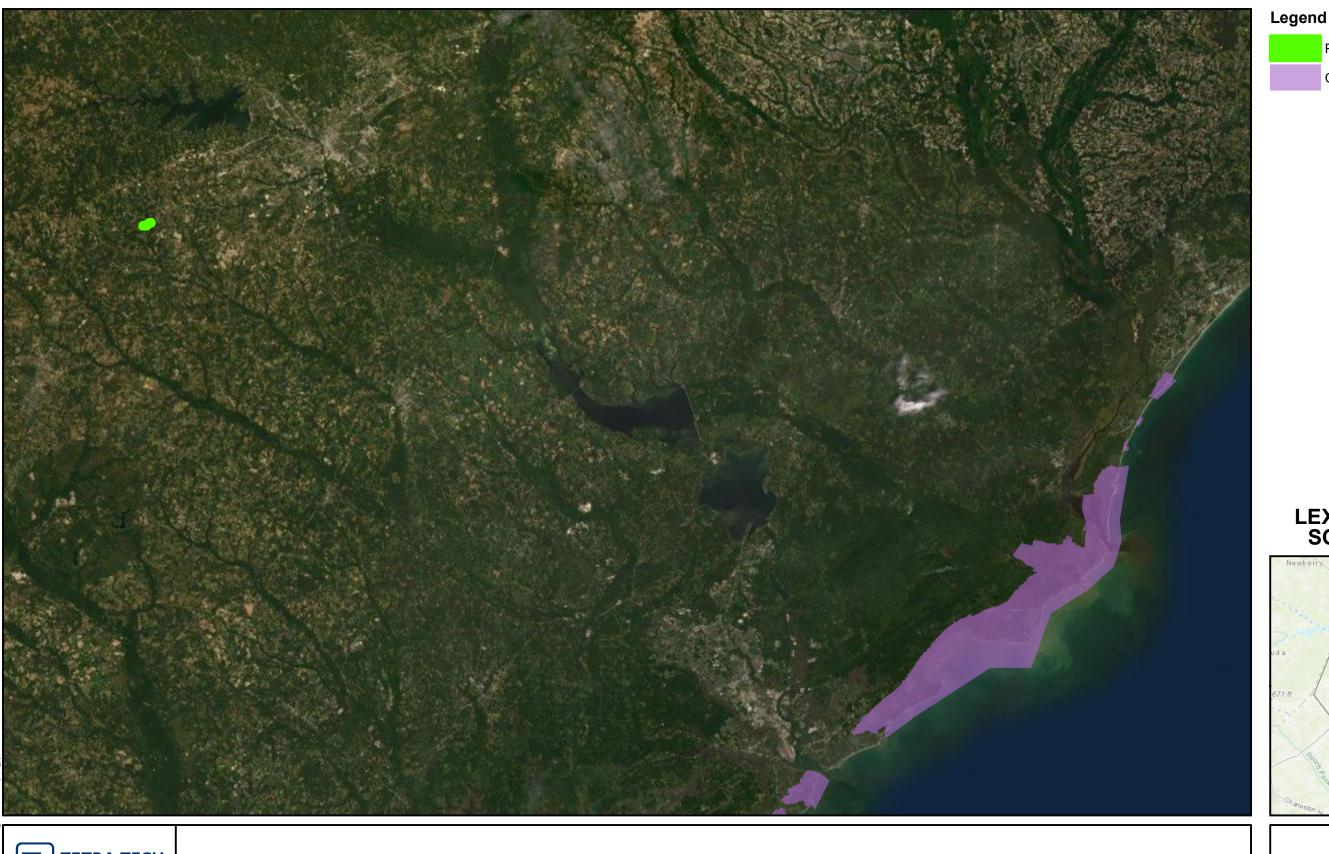
Source: Assistant Secretary for Research and Technology/Bureau of Transportation Statistics (BTS) National Transportation Atlas Database (NTAD), July 16, 2020. ESRI 2020.

Author: G

Date: 6/3/2022

Airports Map
Bagpipe Road Improvements





Project Area

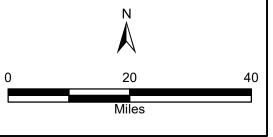
CBRS Polygons

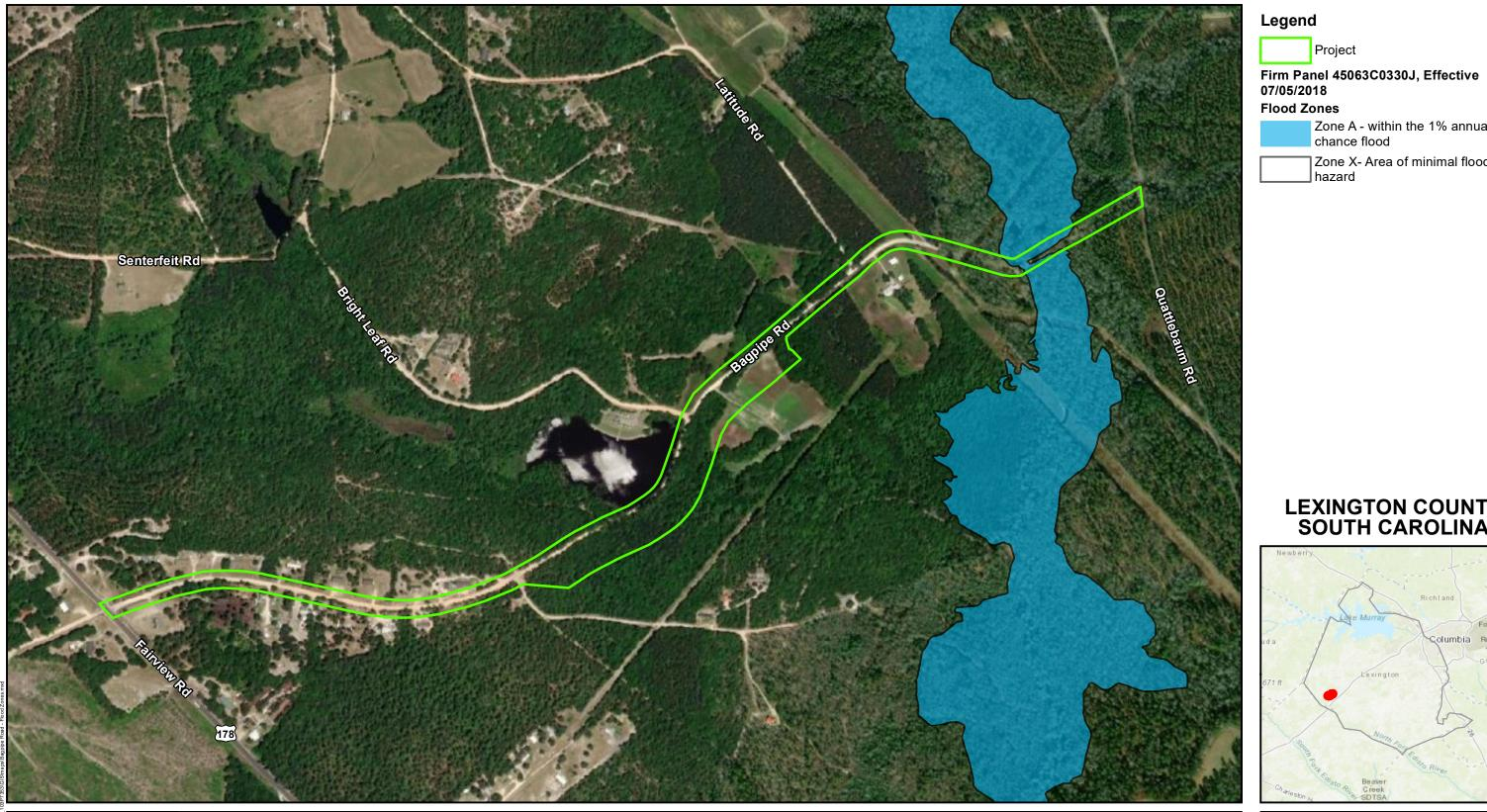
LEXINGTON COUNTY SOUTH CAROLINA

TETRA TECH

Source: U.S. Fish and Wildlife Service, 2018, CBRS_Polygons, published March 13, 2019, Internet website: https://www.fws.gov/cbra/Maps/Boundaries.html.

Coastal Barrier Resources Map Bagpipe Road Improvements





Floodplain Management Map **Bagpipe Road Improvements**

1,400

LEXINGTON COUNTY SOUTH CAROLINA

Project

chance flood

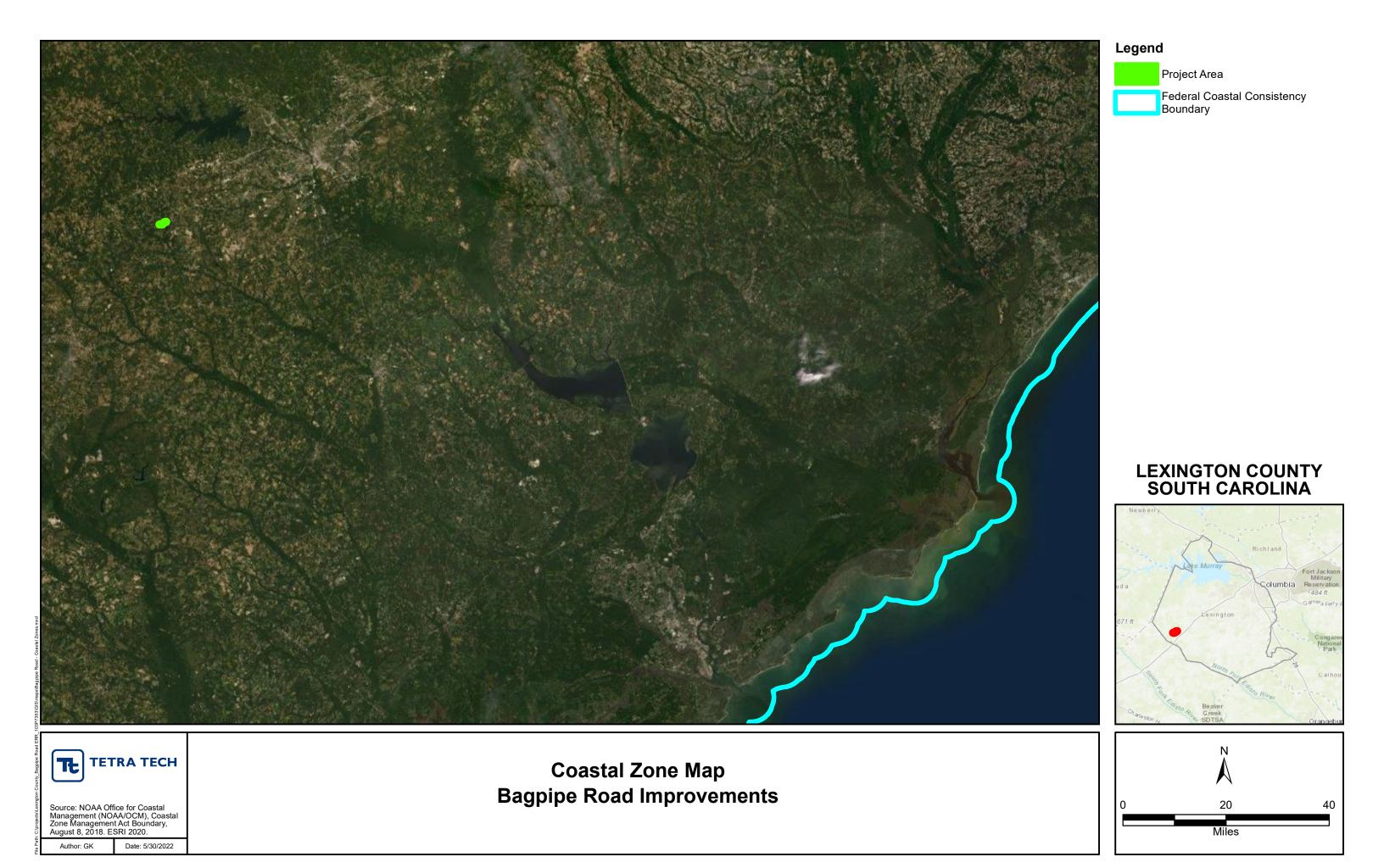
hazard

Zone A - within the 1% annual

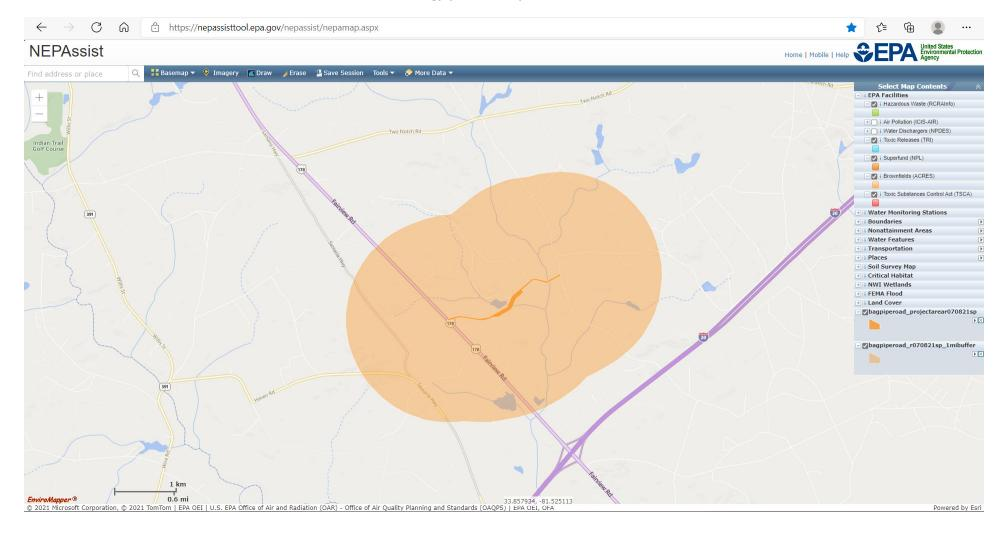
Zone X- Area of minimal flood

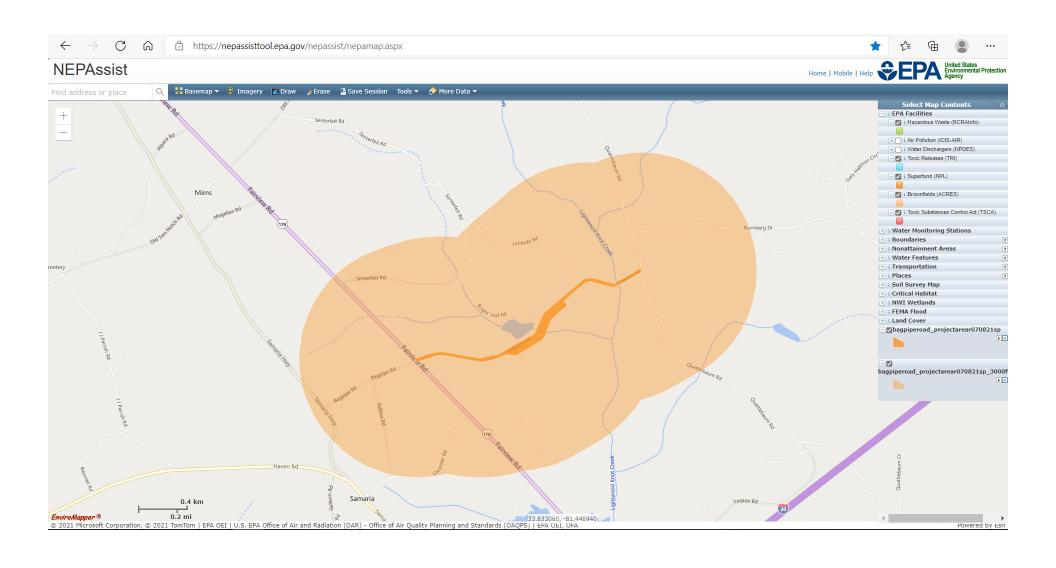
Source: Federal Emergency Management Agency, National Flood Hazard Layer (NFHL), Lexington County, January 23, 2021. ESRI 2020.

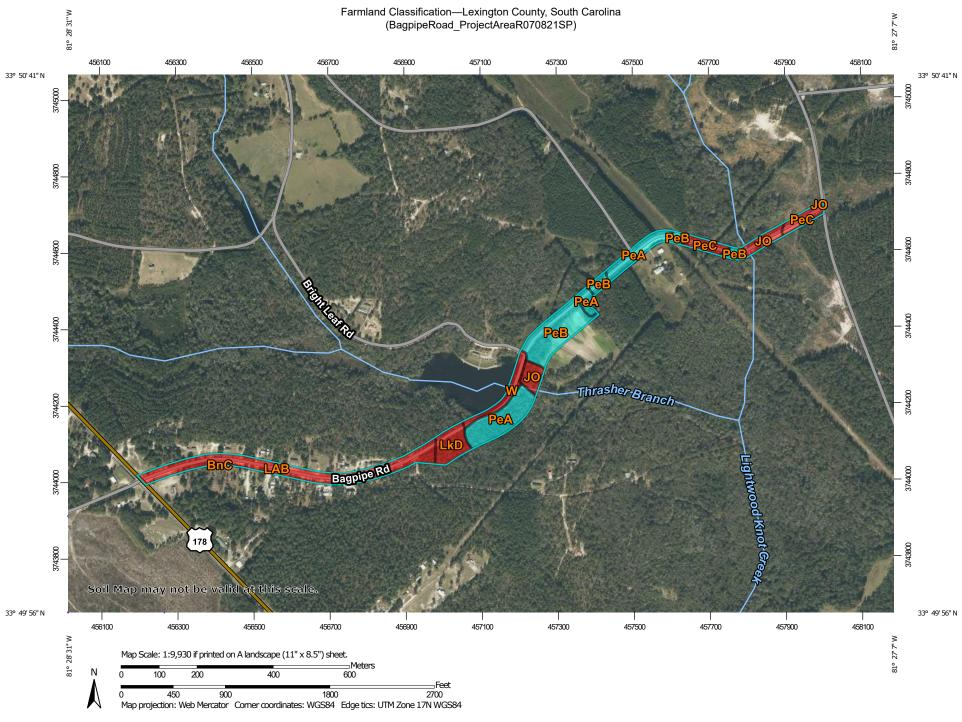
TETRA TECH



Contamination and Toxic Substances Maps Bagpipe Road Improvements







		MAP LEGEND	
Area of Interest (AOI) Area of Interest (AOI) Soils Soil Rating Polygons Not prime farmland All areas are prime farmland Prime farmland if drained Prime farmland if protected from flooding or not frequently flooded during the growing season Prime farmland if irrigated Prime farmland if drained and either protected from flooding or not frequently flooded during the growing season Prime farmland if irrigated and drained Prime farmland if irrigated and drained Prime farmland if irrigated and either protected from flooding or not frequently flooded during the growing season	Prime farmland if subsoiled, completely removing the root inhibiting soil layer Prime farmland if irrigated and the product of I (soil erodibility) x C (climate factor) does not exceed 60 Prime farmland if irrigated and reclaimed of excess salts and sodium Farmland of statewide importance Farmland of statewide importance, if drained Farmland of statewide importance, if protected from flooding or not frequently flooded during the growing season Farmland of statewide importance, if irrigated	Farmland of statewide importance, if drained and either protected from flooding or not frequently flooded during the growing season Farmland of statewide importance, if irrigated and drained Farmland of statewide importance, if irrigated and either protected from flooding or not frequently flooded during the growing season Farmland of statewide importance, if subsoiled, completely removing the root inhibiting soil layer Farmland of statewide importance, if irrigated and the product of I (soil erodibility) x C (climate factor) does not exceed 60	Farmland of statewide importance, if irrigated and reclaimed of excess salts and sodium Farmland of statewide importance, if drained or either protected from flooding or not frequently flooded during the growing season Farmland of statewide importance, if warm enough, and either drained or either protected from flooding or not frequently flooded during the growing season Farmland of statewide importance, if warm enough Farmland of statewide importance, if warm enough Farmland of statewide importance, if thawed Farmland of local importance Farmland of local importance, if irrigated Farmland of local importance, if irrigated Farmland of local importance, if irrigated and drained Farmland of local importance, if irrigated and either protected from flooding or not frequently flooded during the growing season Farmland of local importance if irrigated and either protected from flooding or not frequently flooded during the growing season Farmland of local importance if irrigated and either protected from flooding or not frequently flooded during the growing season

Farmland Classification—Lexington County, South Carolina (BagpipeRoad_ProjectAreaR070821SP)

,***	Prime farmland if subsoiled, completely removing the root	~	Farmland of statewide importance, if drained and either protected from	***	Farmland of statewide importance, if irrigated and reclaimed of excess	~~	Farmland of unique importance Not rated or not available		Prime farmland if subsoiled, completely removing the root
~	inhibiting soil layer Prime farmland if irrigated and the product of I (soil erodibility) x C (climate factor) does not exceed 60	~	flooding or not frequently flooded during the growing season Farmland of statewide importance, if irrigated and drained	**	salts and sodium Farmland of statewide importance, if drained or either protected from flooding or not frequently flooded during the	Soil Rat	ting Points Not prime farmland All areas are prime farmland	•	inhibiting soil layer Prime farmland if irrigated and the product of I (soil erodibility) x C (climate factor) does not exceed 60
~	Prime farmland if irrigated and reclaimed of excess salts and sodium	~	Farmland of statewide importance, if irrigated and either protected from flooding or not frequently	~	growing season Farmland of statewide importance, if warm enough, and either		Prime farmland if drained Prime farmland if protected from flooding or		Prime farmland if irrigated and reclaimed of excess salts and sodium
~	Farmland of statewide importance Farmland of statewide		flooded during the growing season		drained or either protected from flooding or not frequently flooded		not frequently flooded during the growing season		Farmland of statewide importance
	importance, if drained Farmland of statewide	,	Farmland of statewide importance, if subsoiled,		during the growing season		Prime farmland if irrigated		Farmland of statewide importance, if drained
	importance, if protected from flooding or not frequently flooded during the growing season	***	completely removing the root inhibiting soil layer Farmland of statewide importance, if irrigated and the product of I (soil	~	Farmland of statewide importance, if warm enough	•	Prime farmland if drained and either protected from flooding or not frequently flooded during the	•	Farmland of statewide importance, if protected from flooding or not frequently flooded during
~	Farmland of statewide importance, if irrigated		erodibility) x C (climate factor) does not exceed 60	~	importance, if thawed Farmland of local importance		growing season Prime farmland if irrigated and drained	•	the growing season Farmland of statewide importance, if irrigated
				~	Farmland of local importance, if irrigated	•	Prime farmland if irrigated and either protected from flooding or not frequently flooded during the growing season		

Farmland Classification—Lexington County, South Carolina (BagpipeRoad ProjectAreaR070821SP)

- Farmland of statewide importance, if drained and either protected from flooding or not frequently flooded during the growing season
 - Farmland of statewide importance, if irrigated and drained
- Farmland of statewide importance, if irrigated and either protected from flooding or not frequently flooded during the growing season
- Farmland of statewide importance, if subsoiled, completely removing the root inhibiting soil layer
- Farmland of statewide importance, if irrigated and the product of I (soil erodibility) x C (climate factor) does not exceed 60

- Farmland of statewide importance, if irrigated and reclaimed of excess salts and sodium
- Farmland of statewide importance, if drained or either protected from flooding or not frequently flooded during the growing season
- Farmland of statewide importance, if warm enough, and either drained or either protected from flooding or not frequently flooded during the growing season
- Farmland of statewide importance, if warm enough
- Farmland of statewide importance, if thawed
- Farmland of local importance
- Farmland of local importance, if irrigated

- Farmland of unique importance
- Not rated or not available

Water Features

Streams and Canals

Transportation

+++ Rails

Interstate Highways

Major Roads

US Routes

Local Roads

Background

Aerial Photography

The soil surveys that comprise your AOI were mapped at 1:20.000.

Warning: Soil Map may not be valid at this scale.

Enlargement of maps beyond the scale of mapping can cause misunderstanding of the detail of mapping and accuracy of soil line placement. The maps do not show the small areas of contrasting soils that could have been shown at a more detailed scale.

Please rely on the bar scale on each map sheet for map measurements.

Source of Map: Natural Resources Conservation Service Web Soil Survey URL:

Coordinate System: Web Mercator (EPSG:3857)

Maps from the Web Soil Survey are based on the Web Mercator projection, which preserves direction and shape but distorts distance and area. A projection that preserves area, such as the Albers equal-area conic projection, should be used if more accurate calculations of distance or area are required.

This product is generated from the USDA-NRCS certified data as of the version date(s) listed below.

Soil Survey Area: Lexington County, South Carolina Survey Area Data: Version 19, Jun 3, 2020

Soil map units are labeled (as space allows) for map scales 1:50,000 or larger.

Date(s) aerial images were photographed: Nov 1, 2019—Nov 3, 2019

The orthophoto or other base map on which the soil lines were compiled and digitized probably differs from the background imagery displayed on these maps. As a result, some minor shifting of map unit boundaries may be evident.

Farmland Classification

Map unit symbol	Map unit name	Rating	Acres in AOI	Percent of AOI				
BnC	Blaney sand, 2 to 10 percent slopes	Not prime farmland	0.1	0.2%				
JO	Johnston soils	Not prime farmland	1.8	8.1%				
LAB	Lakeland soils, undulating	Not prime farmland	6.2	27.4%				
LkD	Lakeland sand, 6 to 15 percent slopes	Not prime farmland	1.7	7.5%				
PeA	Pelion loamy sand, 0 to 2 percent slopes	Farmland of statewide importance	5.2	22.7%				
РеВ	Pelion loamy sand, 2 to 6 percent slopes	Farmland of statewide importance	4.8	21.1%				
PeC	Pelion loamy sand, 6 to 10 percent slopes	Not prime farmland	1.7	7.5%				
W	Water	Not prime farmland	1.2	5.4%				
Totals for Area of Inter	est	22.8	100.0%					

Description

Farmland classification identifies map units as prime farmland, farmland of statewide importance, farmland of local importance, or unique farmland. It identifies the location and extent of the soils that are best suited to food, feed, fiber, forage, and oilseed crops. NRCS policy and procedures on prime and unique farmlands are published in the "Federal Register," Vol. 43, No. 21, January 31, 1978.

Rating Options

Aggregation Method: No Aggregation Necessary

Tie-break Rule: Lower



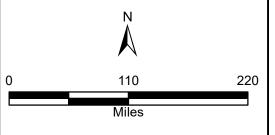
LEXINGTON COUNTY SOUTH CAROLINA

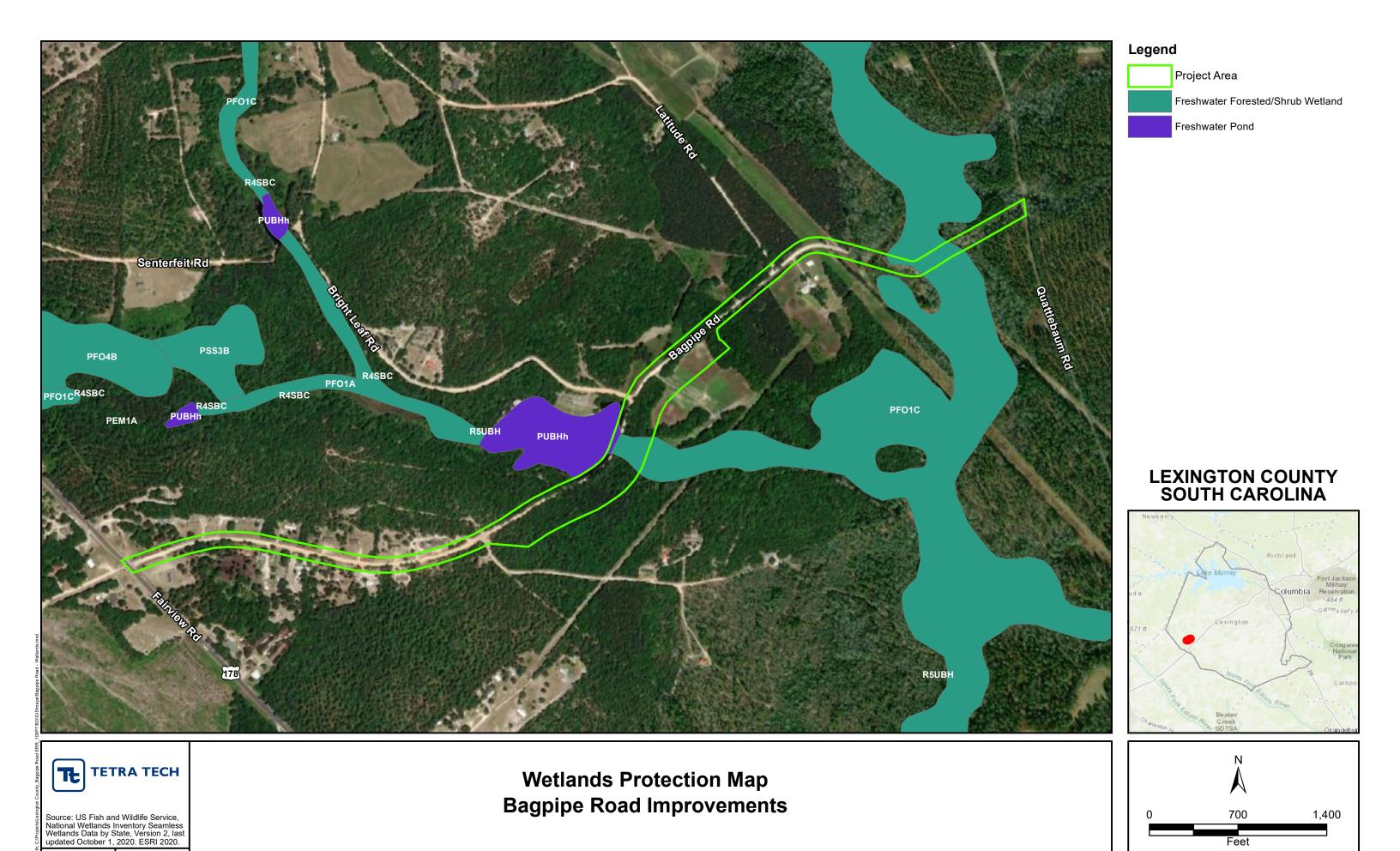


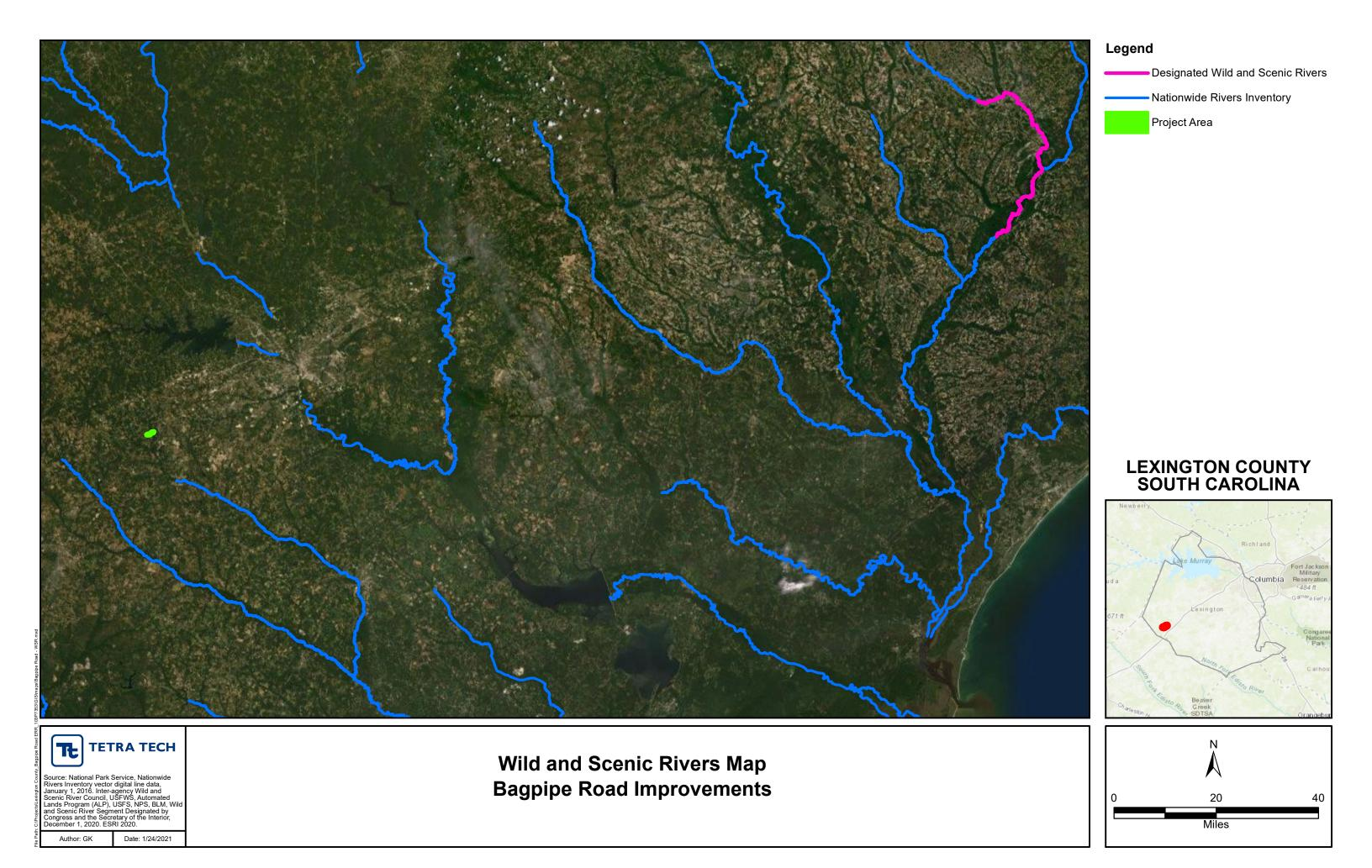
TETRA TECH

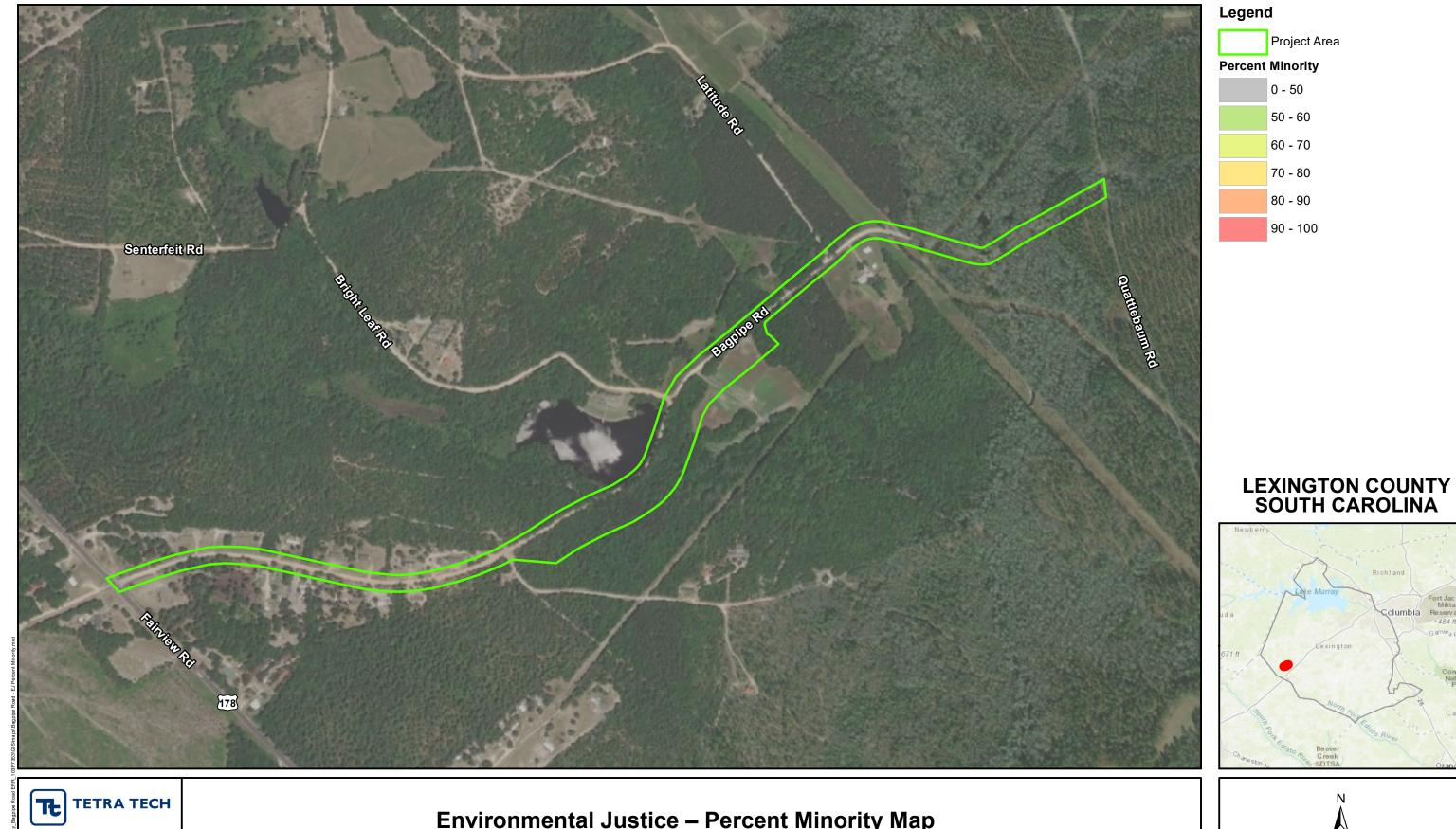
Source: US Environmental Protection Agency, EPA Sole Source Aquifers, August 1, 2020. ESRI 2020.

Sole Source Aquifers Map Bagpipe Road Improvements



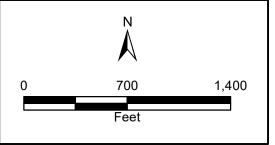






Source: U.S. Environmental Protection Agency. 2019. 2019 EJSCREEN Indexes –2019 Public Release, http://newftp.epa. gov/EJSCREEN/2019/EJSCREEN_2019 USPR_Public.gdb.zip. Published on August 16, 2019. ESRI 2020.

Environmental Justice – Percent Minority Map Bagpipe Road Improvements







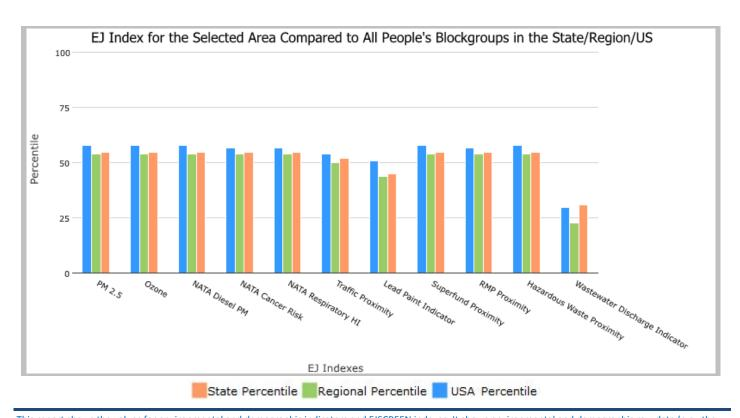
EJSCREEN Report (Version 2020)



1 mile Ring Centered at 33.837734,-81.462389, SOUTH CAROLINA, EPA Region 4

Approximate Population: 162 Input Area (sq. miles): 3.14

Selected Variables	State Percentile	EPA Region Percentile	USA Percentile
EJ Indexes			
EJ Index for PM2.5	55	54	58
EJ Index for Ozone	55	54	58
EJ Index for NATA* Diesel PM	55	54	58
EJ Index for NATA* Air Toxics Cancer Risk	55	54	57
EJ Index for NATA* Respiratory Hazard Index	55	54	57
EJ Index for Traffic Proximity and Volume	52	50	54
EJ Index for Lead Paint Indicator	45	44	51
EJ Index for Superfund Proximity	55	54	58
EJ Index for RMP Proximity	55	54	57
EJ Index for Hazardous Waste Proximity	55	54	58
EJ Index for Wastewater Discharge Indicator	31	23	30



This report shows the values for environmental and demographic indicators and EJSCREEN indexes. It shows environmental and demographic raw data (e.g., the estimated concentration of ozone in the air), and also shows what percentile each raw data value represents. These percentiles provide perspective on how the selected block group or buffer area compares to the entire state, EPA region, or nation. For example, if a given location is at the 95th percentile nationwide, this means that only 5 percent of the US population has a higher block group value than the average person in the location being analyzed. The years for which the data are available, and the methods used, vary across these indicators. Important caveats and uncertainties apply to this screening-level information, so it is essential to understand the limitations on appropriate interpretations and applications of these indicators. Please see EJSCREEN documentation for discussion of these issues before using reports.

July 21, 2021 1/3



EJSCREEN Report (Version 2020)



1 mile Ring Centered at 33.837734,-81.462389, SOUTH CAROLINA, EPA Region 4

Approximate Population: 162 Input Area (sq. miles): 3.14



Sites reporting to EPA	
Superfund NPL	0
Hazardous Waste Treatment, Storage, and Disposal Facilities (TSDF)	0

July 21, 2021 2/3



EJSCREEN Report (Version 2020)



1 mile Ring Centered at 33.837734,-81.462389, SOUTH CAROLINA, EPA Region 4

Approximate Population: 162 Input Area (sq. miles): 3.14

Selected Variables	Value	State Avg.	%ile in State	EPA Region Avg.	%ile in EPA Region	USA Avg.	%ile in USA
Environmental Indicators							
Particulate Matter (PM 2.5 in µg/m³)	8.57	8.51	48	8.57	52	8.55	50
Ozone (ppb)	38.4	39.1	38	38	48	42.9	21
NATA* Diesel PM (μg/m³)	0.168	0.308	14	0.417	<50th	0.478	<50th
NATA* Cancer Risk (lifetime risk per million)	37	38	32	36	50-60th	32	70-80th
NATA* Respiratory Hazard Index	0.53	0.53	47	0.52	50-60th	0.44	70-80th
Traffic Proximity and Volume (daily traffic count/distance to road)	1.5	180	10	350	8	750	6
Lead Paint Indicator (% Pre-1960 Housing)	0.17	0.14	72	0.15	71	0.28	49
Superfund Proximity (site count/km distance)	0.025	0.094	23	0.083	39	0.13	23
RMP Proximity (facility count/km distance)	0.19	0.46	44	0.6	42	0.74	36
Hazardous Waste Proximity (facility count/km distance)	0.052	0.62	5	0.91	6	5	6
Wastewater Discharge Indicator (toxicity-weighted concentration/m distance)	0.0017	0.38	68	0.65	78	9.4	69
Demographic Indicators							
Demographic Index	35%	36%	54	37%	53	36%	57
People of Color Population	14%	36%	21	39%	25	39%	28
Low Income Population	56%	36%	82	36%	82	33%	85
Linguistically Isolated Population	0%	1%	62	3%	51	4%	45
Population With Less Than High School Education	34%	13%	96	13%	95	13%	93
Population Under 5 years of age	9%	6%	82	6%	81	6%	78
Population over 64 years of age	15%	17%	51	17%	53	15%	57

^{*} The National-Scale Air Toxics Assessment (NATA) is EPA's ongoing, comprehensive evaluation of air toxics in the United States. EPA developed the NATA to prioritize air toxics, emission sources, and locations of interest for further study. It is important to remember that NATA provides broad estimates of health risks over geographic areas of the country, not definitive risks to specific individuals or locations. More information on the NATA analysis can be found at: https://www.epa.gov/national-air-toxics-assessment.

For additional information, see: www.epa.gov/environmentaljustice

EJSCREEN is a screening tool for pre-decisional use only. It can help identify areas that may warrant additional consideration, analysis, or outreach. It does not provide a basis for decision-making, but it may help identify potential areas of EJ concern. Users should keep in mind that screening tools are subject to substantial uncertainty in their demographic and environmental data, particularly when looking at small geographic areas. Important caveats and uncertainties apply to this screening-level information, so it is essential to understand the limitations on appropriate interpretations and applications of these indicators. Please see EJSCREEN documentation for discussion of these issues before using reports. This screening tool does not provide data on every environmental impact and demographic factor that may be relevant to a particular location. EJSCREEN outputs should be supplemented with additional information and local knowledge before taking any action to address potential EJ concerns.

July 21, 2021 3/3

Appendix B Site Inspection Report

SITE INSPECTION REPORT

SITE INSPECTION REPORT					
Address: Bagpipe Road project	City:		Zip Code:	29006	
Lot:	Parcel ID:	Bagpipe Road project	Census Tract:		
Latitude/Longitude (accurate to the 1,000,000 place, i.e. 30.447977/-91.187922)	Latitude:	33.838709	Longitude:	-81.461840	
Date of Visit: 12/12/2021	Time: 11:06:00				
Field Visit Conducted By: Lee Harley					

EXISTING ENVIRONMENTAL CONDITIONS ON & AROUND SITE:

EXISTING ENVIRONMENTAL CONDITIONS ON & AROUND SITE.					
Petroleum Storage:	Site-Specific Property Observations	Area Observations			
Is there any evidence or indication of an underground storage tank	No	No			
(UST) may be located on site?	NO				
If yes, are they in use?	No	No			
Are there any out-of-service underground fuel tanks?	No	No			
Is there any evidence that any AST on the property are leaking?	No	No			
Are there any barrels, piles of trash, gas totes, paint cans, drums, or any other suspicious containers?	No	No			
Did you ask the homeowner what the suspicious containers contents are?					
Description of containers:					
Description of observations:		(Include Lat/Long)			

Polychlorinated Biphenyls (PCB):	Site-Specific Property Observations	Area Observations
Is there any evidence or indication of leaking electrical equipment		
(transformer - ground or pole	No	No
mounted, capacitor, or hydraulic		
equipment) present on site?		
Description of observations:		(Include Lat/Long)
Hazardous Operations:	Site-Specific Property Observations	Area Observations
Is there any evidence of		
manufacturing operations utilizing or	No	No
producing hazardous substances at		
or in close proximity to the site? Is there any evidence or indication		
that past operations located on or in		
close proximity to the property used		
hazardous substances or	No	No
radiological materials that may have		
been released into the environment?		
Description of observations:		(Include Lat/Long)

Other Evidence of Site Contamination or Recognized Environmental Conditions:	Site-Specific Property Observations	Area Observations
Is there any visual evidence of corroded drums or containers; pits, ponds, lagoons, or pools of hazardous substances or petroleum products; mounds of rubble, garbage, or solid waste; distressed vegetation; or surface staining?	No	No
Are there observable pungent, foul, or noxious odors?	No	No
Description of observations:		(Include Lat/Long)
Wetlands:	Site-Specific Property Observations	Area Observations
Is there any visual evidence of freshwater or other types of wetlands on or adjacent to the subject property?	No	No
Description of observations:		(Include Lat/Long)

Riparian Areas:	Site-Specific Property Observations	Area Observations
Is there any visual evidence of streams, rivers, or other riparian areas on or adjacent to the subject property?	No	No
Description of observations:		(Include Lat/Long)
Other:	Site-Specific Property Observations	Area Observations
Description of observations:	Tax map	(Include Lat/Long) area above and below thrasher branch are heavily wooded except the field that is about 300 yards long to 100 / 150 yards wide. The area behind the pond dam is very wet and heavily wooded. the spillway creek that is thrasher branch snakes through the property andis between 15' to 20' in sections. The SW section or the property where the road splits and slopes down toward the pond dam is heavily wooded but dry till it gets to the pond dam section.

Photo Explanation/Description:

Photo Direction:

Robert entrance

Southeast

Photo Explanation/Description: upper corner of property Photo Direction: Northeast



Other Site Photos	

Photo Explanation/Description:

Photo Explanation/Description:

Photo Direction:

Photo Direction:

upper corner of property

lower corner of property

Southeast

Southwest



Other Site Photos Photo Explanation/Description: lower corner of property

Photo Direction:

West



	Other Site Photos	
Photo Explanation/Description:	barn on backside of property	

Photo Direction: South

Other Site Photos

Photo Explanation/Description: sheds behind barn West

Photo Direction:



Photo Explanation/Description: back side of barn

Photo Direction: North



Other Site Photos

Photo Explanation/Description: well

Photo Direction: North



Other Site Photos	



Photo Explanation/Description:

Photo Direction:

power pole

West



Other Site Photos upper end of property closer to thrasher branch Photo Explanation/Description:

Photo Direction: Southwest

Photo Explanation/Description:

Northeast

Photo Direction:



	<u>other one i notos</u>
run off creek roughly 15' across comin	ng out pond
West	

Photo Explanation/Description:

Photo Direction:



	(水)
	The Market of th

Photo Explanation/Description:

Photo Direction:

wetlands section behind pond dam

Southeast



Other Site Photos	

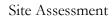


buried fiber optics cable

South

Photo Explanation/Description:

Photo Direction:





APN#: Bagpipe Road project	Date/Time: 12/12/2021 11:06:00	
Address: Bagpipe Road project,		
Surveyor(s): Lee Harley		

Notes:

SITE INSPECTION REPORT

SITE INSPECTION REPORT				
Address: Bagpipe Road project	City:		Zip Code:	29006
Lot:	Parcel ID:	Bagpipe Road project	Census Tract:	
Latitude/Longitude (accurate to the 1,000,000 place, i.e. 30.447977/-91.187922)	Latitude:	33.841837	Longitude:	-81.454030
Date of Visit: 03/22/2021	Time: 09:0	9:00		
Field Visit Conducted By: Lee Harley				

EXISTING ENVIRONMENTAL CONDITIONS ON & AROUND SITE:

EXISTING ENVIRONMENTAL CONDITIONS ON & AROUND SITE.					
Petroleum Storage:	Site-Specific Property Observations	Area Observations			
Is there any evidence or indication of an underground storage tank	No	No			
(UST) may be located on site?	NO	140			
If yes, are they in use?	No	No			
Are there any out-of-service underground fuel tanks?	No	No			
Is there any evidence that any AST on the property are leaking?	No	No			
Are there any barrels, piles of trash, gas totes, paint cans, drums, or any other suspicious containers?	No	No			
Did you ask the homeowner what the suspicious containers contents are?					
Description of containers:					
Description of observations:		(Include Lat/Long)			

Polychlorinated Biphenyls (PCB):	Site-Specific Property Observations	Area Observations
Is there any evidence or indication of leaking electrical equipment		
(transformer - ground or pole	No	No
mounted, capacitor, or hydraulic		
equipment) present on site?		
Description of observations:		(Include Lat/Long)
Hazardous Operations:	Site-Specific Property Observations	Area Observations
Is there any evidence of		
manufacturing operations utilizing or	No	No
producing hazardous substances at		
or in close proximity to the site? Is there any evidence or indication		
that past operations located on or in		
close proximity to the property used		
hazardous substances or	No	No
radiological materials that may have		
been released into the environment?		
Description of observations:		(Include Lat/Long)

Other Evidence of Site Contamination or Recognized Environmental Conditions:	Site-Specific Property Observations	Area Observations
Is there any visual evidence of corroded drums or containers; pits, ponds, lagoons, or pools of hazardous substances or petroleum products; mounds of rubble, garbage, or solid waste; distressed vegetation; or surface staining?	No	No
Are there observable pungent, foul, or noxious odors?	No	No
Description of observations:		(Include Lat/Long)
Wetlands:	Site-Specific Property Observations	Area Observations
Is there any visual evidence of freshwater or other types of wetlands on or adjacent to the subject property?	Yes	Yes
Description of observations:	wetlands	(Include Lat/Long) wetland

Riparian Areas:	Site-Specific Property Observations	Area Observations
Is there any visual evidence of streams, rivers, or other riparian areas on or adjacent to the subject property?	Yes	Yes
Description of observations:	creek crossing	(Include Lat/Long) creek crossing
Other:	Site-Specific Property Observations	Area Observations
Description of observations:	none	(Include Lat/Long) none

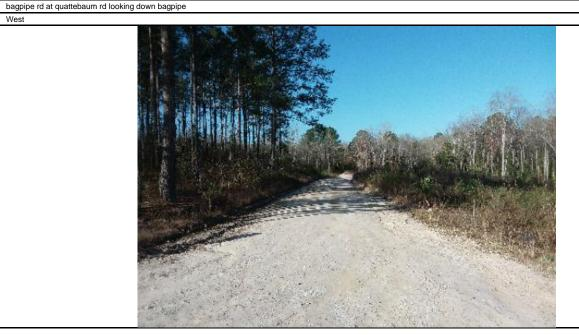


Photo Explanation/Description:

Photo Direction:





Photo Explanation/Description:

Photo Explanation/Description:

Photo Direction:

Photo Direction:

looking down qualttlebaum

South

unpaved section

East



Other Site Photos Photo Explanation/Description: wetland

Photo Direction:

North



	Other Site Photos
Photo Explanation/Description:	wetland




Photo Explanation/Description: unpaved section

Photo Direction: West

Photo Direction:

South



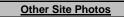


Photo Explanation/Description: creek crossing

Photo Direction: North

Photo Explanation/Description:

Photo Direction:

creek crossing

South



Photo Explanation/Description:

Photo Direction:

unpaved section

Southeast





underground pipeline

South

Photo Explanation/Description:

Photo Direction:

Photo Direction: underground pipeline Photo Direction: North The photo Direction: Nor



Photo Explanation/Description:

Photo Direction:

unpaved section

Southeast






Photo Explanation/Description:

Photo Explanation/Description:

Photo Direction:

South

North



		Face 1		13、以 4、企业
				有一个人
		18 5 TO 18		
			REPORT TO THE	ASSESSED
			"这个人	
	資金 じゅれい		1000000	
+ 22				1 4 4 1
				Constant
		24.7		
				THE RESERVE OF THE PERSON OF T
		Name of the same	AND THE	The state of the s
A CONTRACTOR OF THE PARTY OF TH	The second second	N. S.		
TO THE REAL PROPERTY.		V.		· Albert
		The state of the s	74	The state of the s

looking down latitude rd

North

Photo Explanation/Description:

Photo Direction:



Photo Explanation/Description:

Photo Direction:

creek crossing and wetlands

South






Photo Explanation/Description:

Photo Explanation/Description:

Photo Direction:

Photo Direction:

unpaved section

West

Northeast






Photo Explanation/Description:

Photo Explanation/Description:

Photo Direction:

Southeast

unpaved section looking down bright leaf rd

Northwest





Photo Explanation/Description:

West



Other Site Photos	



Photo Explanation/Description:

Photo Direction:

edge of pond

North



Photo Explanation/Description:

Photo Direction:

unpaved section





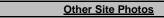


Photo Explanation/Description: unpaved section
Photo Direction: East

Photo Explanation/Description:

Photo Direction:

unpaved section



Other Site Photos



Photo Explanation/Description:

Photo Direction:

unpaved section



Photo Explanation/Description:

Photo Direction:

unpaved section

	Other Site Photos
Photo Explanation/Description:	unpaved section
Photo Direction:	East





Photo Explanation/Description: unpaved section at fairview Other Site Photos unpaved section at fairview

Photo Explanation/Description:

Photo Direction:

Photo Direction:

unpaved section

West

East







looking down fairview

Northwest

Photo Explanation/Description:



looking across Fairview to bagpipe

Southwest

Photo Explanation/Description:








Photo Explanation/Description:

Photo Direction:

unpaved section

East





Photo Explanation/Description:

Photo Explanation/Description:

Photo Direction:

Photo Direction:

unpaved section at balboa

West

East



	Y	*

Other Site Photos

Photo Explanation/Description:

Photo Direction:

Photo Direction:

unpaved section looking down balboa

South



	3 3 3 3 3 3 3 3 3 3	
* 7		
	7	
	The state of the	

graves off the side of the road

North

Photo Explanation/Description:







looking down Samaria hwy

looking down Samaria hwy


North

Photo Explanation/Description:

Photo Explanation/Description:


Photo Direction:

Photo Direction: South South





APN#: Bagpipe Road project	Date/Time: 03/22/2021 09:09:00
Address: Bagpipe Road project,	
Surveyor(s): Lee Harley	



Notes:

Appendix C Clean Air



You are here: EPA Home > Green Book > National Area and County-Level Multi-Pollutant Information > Criteria Pollutant Nonattainment Summary Report

Criteria Pollutant Nonattainment Summary Report

Data is current as of May 31, 2022

The NO₂ nonattainment area became a maintenance area on September 22, 1998. The 8-hour Ozone (1997) standard was revoked on April 6, 2015 and the 1-hour Ozone (1979) standard was revoked on June 15, 2005. All Carbon Monoxide areas were redesignated to maintenance areas as of September 27, 2010.

Mouse over the underlined number of counties to see the area name; click to see the associated counties.

| View Report Footnotes | Download National Dataset: dbf | xls | Data dictionary (PDF)

		0.11			0.11	8-Hour Ozone												DOW	moau	Ivalio	nai i	Jataset:	ubi [XIS	Data	uction	ary (PDF)
		(2	Our Ozone (2015) 8-Hour Ozone (2008) 0 No. Cat./ 2010 No. Cat./ Ctys Class Pop. Ctys Class			PM-2	-		PM-2	`			•	1997)		•	1987)			2010)		D2 (1	•		•	2008)		
State(a)	General	2010	No.	Cat./	2010	No.	Cat./	2010	No.	Cat./	2010	No.	Cat./	2010	No.	. Cat./	2010	No.	Cat./	2010	No.	. Cat./	2010	No.	Cat./	2010	No.	Cat./
State(s)	Area Name	Pop.	Ctys	Class	Pop.	Ctys	Class	Pop.	Ctys	Class	Pop.	Ctys	s Class	Pop.	Cty	s Class	Pop.	Ctys	s Class	Pop.	Cty	s Class	Pop.	Ctys	Class	Pop.	Ctys	Class
AK	Fairbanks										87	1	Ser															
	Douglas/Paul																											
	Spur (Cochise																17	1	Mod									
	County)																											
ΑZ	Hayden/Miami																11	2	Mod	5	2	NonAtt	5	1	NonAtt	5	2	NonAtt
	<u> </u>																15	2	Mod	15	1	NonAtt						
AZ	Nogales										31	1	Mod				30		Mod									
	Phoenix-Mesa	3,945	3	Mar	3,850	2.	Mod										3,853		Ser									
4.7	Rillito (Pima	2,5 .0		11101	2,020		11100										1	1	Mod									
	County)																											
	West Pinal										52	1	Mod				283		Ser									
AZ	Yuma	87	1	Mar													101	1	Mod									
CA	Amador and Calaveras Cos (Central Mountain Cos)		1	Mar																								
	Mountain Cos)	38	1	Mar	46	1	Mar																-					
CA	China	220			220															-			-					
	Chico	220	1	Mar	220	1	Mar													-			-					
LCA	Imperial County	175	1	Mar	175	1	Mod	154	1	Mod	154	1	Mod															
CA	Los Angeles- South Coast Air Basin	15,703	4	Ext	15,719	4		15,716	4	Ser	15,716	4	Ser	15,716	5 4	Mod										9,437	1	NonAtt
		1	1	Ser	1	1	Ser																					
		1	2	Mar	3	2	Mod																					
CA	Mariposa and Tuolumne Cos (Southern Mountain Cos)	55	1	Mar																								
		18	1	Mar	18	1	Mod																					
CA	Mono County																0	1	Mod									
CA	Nevada Co. (Western Part)	82	1	Ser	82	1	Ser																					
CA	Owens Valley																7	1	Ser									
	owens vancy																/	1	DCI	<u> </u>								

			ır O 2015		8-Hou (2	ır O 2008		PM-2	.5 (2	2012)	PM-2	2.5 (2	2006)	PM-2	2.5 (1	997)	PM-	10 (1	1987)	SC	D2 (2	2010)	S	D2 (1	1971)		LEAI	D (2	008)
CA	Plumas County							6	1	Mod																			
CA	Sacramento Metro	2,240	6		2,241						2,206	5	Mod																
CA	San Diego	3,077	1	Sev5	3,095	1	Sev5																						
CA	San Francisco- Bay Area	6,969	9	Mar	6,973	9	Mar				6,971	9	Mod																
CA	San Joaquin Valley		1	Ser			Sev5																						
		3,842	8	Ext	3,842	8	Ext	3,842	8	Ser	3,842	8	Ser	3,842	8	Ser	126	1	Ser										
CA	San Luis Obispo	1	1	Mar	2	1	Mar																						
CA	Searles Valley																4	1	Mod							_			
CA	Southeast Desert Modified																258	1	Ser										
	AQMA			~ -	12.5		~ -																			_			
		425		Sev5	426		Sev5										237	1	Mod							-			
CA	Tuscan Buttes	867		Sev5 Mar	868		Sev5 Mar																			+			
CA	Ventura County	821		Ser	823		Ser																						
CA	Yuba City	0	1	Mar																						\pm			
СО	Denver- Boulder- Greeley-Ft. Collins- Loveland	3,331	9	Mar	3,330	9	Ser																						
CT	Greater Connecticut	1,629	5	Mar	1,629	5	Ser																						
DC- MD- VA	Washington	5,136	15	Mar																									
GA	Atlanta	3,669	7	Mar																									
GU	Piti-Cabras													_						6	1	NonAtt	1	1	Non.	Att			
GU	Tanguisson Power Plant																						1	1	Non.	Att			
IA	Muscatine County																			30	1	NonAtt							
ID	Pocatello																1	2	Mod							_			
	Chicago- Joliet-Napier	9,075	11	Mar															1.200										
IN	Fort Wayne- Huntington- Auburn																			21	1	NonAtt							
KS	Salina																										0	1 N	NonAt
KY	Henderson- Webster Counties																			7	2	NonAtt							
KY-IN	Louisville	1,061	5	Mar																									
LA	Evangeline Parish																			0	1	NonAtt							

	(2015)		8-Hou (2	ır O 2008		PM-2.5 (2012)	PM-2.5 (20	006)	PM-	2.5 (1	997)	PM- 1	10 (1	987)	SO	2 (2	(010)	SO	2 (19	971)	LEA	AD (2008)		
LA	New Orleans																36	1	NonAtt						
MA- NH	Boston- Worcester- Manchester				17	1	Mar																		
MD	Baltimore	2,663	6	Mar	2,663	6	Mod										990	2	NonAtt						
MI	Allegan County	47		Mar																					
MI	Benton Harbor	157	1	Mar																					
MI	Detroit-Ann Arbor																		NonAtt						
		4,705		Mar													254	1	NonAtt						
MI	Muskegon	147	1	Mar																					
MN	Minneapolis- St. Paul																						9	1	NonAt
	Iron, Dent, and Reynolds Counties																						0	3	NonAt
MO	New Madrid County																0	1	NonAtt						
MO-IL	St. Louis																0	1	NonAtt						
		2,488	8	Mar																			5	1	NonAt
MT	Billings/Laurel																			7	1	NonAtt			
MT	Lame Deer													1	1	Mod									
MT	Libby										0	1	Mod												
MT	Polson (Lake County)													4	1	Mod									
MT	Ronan (Lake County)													3	1	Mod									
MT	Thompson Falls													1	1	Mod									
MT	Whitefish (Flathead County)													6	1	Mod									
NV	Las Vegas	1,892	1	Mar																					
	Jamestown				135	1	Mar																		
NY	St. Lawrence County																12	1	NonAtt						
CT	Long Island	20,217	24	Mod	20,217	24	Ser							1,586	1	Mod									
ОН	Cleveland- Akron-Elyria	2,780	7	Mar																					
	Cincinnati- Middletown- Wilmington	1,929	7	Mar																					
	Klamath Falls									Mod															
OR	Oakridge								4 1	Mod				4	1	Mod									
PA	Clearfield and Indiana Counties																93	2	NonAtt						
PA	Lancaster				519	1	Mar																		

	8-Hour Ozon (2015)			8-Hou	ır O 2008	zone)	PM-2	.5 (2	2012)	PM-2	.5 (2	2006)	PM-2	.5 (1	997)	PM-1	0 (1987)	S	D2 (2010)	SC	2 (1	1971)	LEA	D (2	2008)	
PA	Pittsburgh- New Castle				2,356	7	Mar	1,223	1	Mod	21	1	Mod	21	1	Mod					NonAtt				18	1	NonAt
DA	D 11																		127	1	NonAtt	5	1	NonAtt	20	1	NT A .
PA	Reading				411	1	Mar																				NonAt NonAt
	Warren				411	1	Iviai												l						17	1	NOHA
PA	County																		18	1	NonAtt						
	Allentown-																										
PA-NJ	Bethlehem-				712	3	Mar															109	1	NonAtt			
DA NII	Easton																		-								
PA-NJ- DE-	Philadelphia- Wilmington-				107	1	Mar																				
MD	Atlantic City				19/	1	Iviai																				
IVID	rtianic City	7,437	16	Mar	7,437	16	Mar																				
PR	Arecibo	.,,			,,,,,																				32	1	NonAt
PR	Guayama-																		23	1	NonAtt						
	Salinas																		1								
PR	San Juan																		275	5	NonAtt						
TN	Johnson City- Kingsport-																		1.5	1	NonAtt						
111	Bristol																		13	1	NonAtt						
TX	Dallas-Fort	(202	0	14	6,280	1.0	G																				
	Worth	6,202	9	Mar	6,280	10	Ser																				
TX	Fairfield																		4	2	NonAtt						
TX	Houston-Sugar Land-Baytown	5,773	6	Mar	5,892	8	Ser																				
	Howard																										
TX	County																		0	1	NonAtt						
TX	Hutchinson																		1.5	1	NonAtt						
IA	County																		13	1	NonAu						
TX	Mount																		1 0	1	NonAtt						
	Pleasant																		l								
TX	Navarro County																		2	1	NonAtt						
TX	San Antonio	1,715	1	Mar																							
TX	Tatum																		2	2	NonAtt						
TX-	El Paso-Las																3	1 Mod									
NM	Cruces																										
TIT	D			Mar							710	- 1	0				649	1 Mod									
UT UT	Provo Salt Lake City	516		Mar							518 1,665		Ser Ser									1 020	1	NonAtt			
	Tooele County			Mar							1,003	3	Ser									1,030 58	1	NonAtt			
	Uinta Basin		2	Mar																		56	1	NOHALL			
VA	Giles County	7		11141															0	1	NonAtt						
WA	Whatcom																				NonAtt						
	County Milwaukee-									-																	
WI	Racine	1,648	5	Mar																							
WI	Sheboygan	68	1	Mar																							
WV-	Parkersburg-																		1	2	NonAtt						
	Marietta																				nonAtt						

	8-Hour Ozone (2015)	8-Hour Ozone (2008)	PM-2.5 (2012)	PM-2.5 (2006)	PM-2.5 (1997)	PM-10 (1987)	SO2 (2010)	SO2 (1971)	LEAD (2008)
WY Upper Green River Basin		11 3 Mar							

The area population is displayed in 1000's. 'Cat.' is Category.

Area Name:

The "State(s) Area Name" column contains a common or general name for the nonattainment areas on the row, but may not reflect the exact name of any area on the row. This column cannot be exact since the nonattainment area for one pollutant may not contain the same counties, cities, or states as the nonattainment area for another pollutant on the same row. to see the area name or click on them to see the associated counties. The abbreviations listed in the "State(s)" column reflect all states identified in row. However, some states on a row may be nonattainment for some pollutants and not for others in the general area.

Split Area:

'Split' in the No. Ctys column indicates that the multi-state area has states that have been redesignated but the area does not become a maintenance area until all states in the area are redesignated. The whole area population is displayed in this report. Clicking on a "Split" No. Ctys will display information for the state(s) that have not been redesignated.

Discover.	Connect.	Ask.
		Follow.
		2022-06-01

Appendix D Endangered Species

Bock, John

From: Troutman, Lindsey C < lindsey troutman@fws.gov>

Sent: Thursday, May 26, 2022 12:49 PM To: Derrick, Robbie; Bock, John; Fox, Sandy Cc:

Breene, Cynthia; Pratt, Derrick; Olds, Melanie J

Subject: RE: [EXTERNAL] RE: Bagpipe Road Section 7 Consultation Follow Up

Good Afternoon All,

I had the opportunity view the action area during my site visit on May 19, 2022. During the site visit, I noted the action area does not currently have habitat for the red-cockaded woodpecker. Would you like to reevaluate your determination? If there is a determination of no effect, you can visit our website, https://www.fws.gov/media/southcarolina-clearance-species-and-habitat-assessmentspdf, and download the clearance letter to serve as the Service's response for this project. However, obligations under the ESA must be reconsidered if: (1) new information reveals that the proposed action may affect listed species in a manner or to an extent not previously considered; (2) the proposed action is subsequently modified to include activities which were not considered during this consultation; or (3) new species are listed, or critical habitat designated that might be affected by the proposed action.

CAUTION: This email originated from an external sender. Verify the source before opening links or attachments.

I greatly appreciate the work and coordination you all have provided me in discussions of this project. If you have any further questions, please do not hesitate to ask.

Thank you, Lindsey

Lindsey Troutman Wildlife Biologist (Recovery) US Fish and Wildlife Service South Atlantic-Gulf Region (Region 2) South Carolina Ecological Services Field Office 176 Croghan Spur Road, Suite 200 Charleston, SC 29407

Main Phone Line: 843-727-4707 ext. 40418

Direct Phone Line: 843-300-0418

NOTE: This email correspondence and any attachments to and from this sender is subject to the Freedom of Information Act (FOIA) and may be disclosed to third parties.

From: Derrick, Robbie <rderrick@lex-co.com>

Sent: Monday, May 16, 2022 2:31 PM

To: Bock, John <John.Bock@tetratech.com>; Fox, Sandy <SFox@lex-co.com>

Cc: Troutman, Lindsey C < lindsey_troutman@fws.gov>; Breene, Cynthia < Cynthia.Breene@tetratech.com>; Pratt,

Derrick < DPratt@lex-co.com>

Subject: RE: [EXTERNAL] RE: Bagpipe Road Section 7 Consultation Follow Up

I would imagine that we should coordinate with the owner, just to cover our bases.



United States Department of the Interior FISH AND WILDLIFE SERVICE

176 Croghan Spur Road, Suite 200 Charleston, South Carolina 29407 May 30, 2019



U.S. Fish and Wildlife Service Clearance Letter for Species and Habitat Assessments

The U.S. Fish and Wildlife Service (Service) is one of two lead Federal Agencies mandated with the protection and conservation of Federal trust resources, including threatened and endangered (T&E) species and designated critical habitat as listed under the Endangered Species Act of 1973 (16 U.S.C. 1531 et seq.) (ESA). Development of lands in South Carolina have the potential to impact federally protected species. Accordingly, obligations under the ESA, National Environmental Policy Act (NEPA), Clean Water Act (CWA), Federal Power Act (FPA), and other laws, require project proponents to perform an environmental impact review prior to performing work on the site. These projects may include a wide variety of activities including, but not limited to, residential or commercial developments, energy production, power transmission, transportation, infrastructure repair, maintenance, or reconstruction of existing facilities on previously developed land.

Project applicants, or their designated representatives, may perform initial species assessments in advance of specific development proposals to determine the presence of T&E species and designated critical habitat that are protected under the ESA. These reviews are purposely speculative and do not include specific project or site development plans. Many of these speculative proposals are for previously developed or disturbed lands such as pasture lands, agricultural fields, or abandoned industrial facilities. Due to historical uses and existing conditions, these sites often do not contain suitable habitat to support T&E species. Therefore, an assessment may conclude that any future development of the site would have no effect to T&E species or adversely modify designated critical habitat. If the applicant, or their designee, determines there is no effect or impact to federally protected species or designated critical habitat, no further action is required under the ESA.

Clearance to Proceed

For all sites with potential projects that <u>have no effect or impact</u> upon federally protected species or designated critical habitat, no further coordination with the Service is necessary at this time. This letter may be downloaded and serve as the Service's concurrence or agreement to the conclusions of the species assessment. <u>Any protected species survey or assessment conducted for the property should be included with this letter when submitting the project to Federal permitting agencies.</u> Due to obligations under the ESA potential impacts must be reconsidered if: (1) new information reveals impacts of this identified action may affect any listed species or critical habitat in a manner not previously considered; (2) this action is subsequently modified in a manner which was not considered in this assessment; or (3) a new species is listed or critical habitat is designated that may be affected by the identified action.

Please note this Clearance Letter applies only to assessments in South Carolina but may not be used to satisfy section 7 requirements for projects that have already been completed or currently under construction.

If suitable habitat for T&E species or designated critical habitat occurs on, or nearby, the project site, a determination of no effect/impact may not be appropriate. In these cases, direct consultation requests with the Service should be initiated. Additional coordination with the Service may also be required if the potential project requires an evaluation under another resource law such as, but not limited to, NEPA, CWA, FPA, and the Coastal Zone Management Act.

Northern Long-eared Bat Consideration

The Service issued a nationwide programmatic biological opinion (PBO) for the northern long-eared bat (*Myotis septentrionalis*, NLEB) on January 5, 2016. The PBO was issued pursuant to section 7(a)(2) of the ESA to address impacts that Federal actions may have on this species. In addition, the Service published a final 4(d) rule on January 14, 2016, which details special consultation provisions for Federal actions that may affect the NLEB. Briefly, the PBO and the 4(d) rule allow for "incidental" take of the NLEB throughout its range under certain conditions. Take is defined in section 3 of the ESA as to harass, harm, pursue, hunt, shoot, wound, kill, trap, capture or collect, or to attempt to engage in any such conduct. Further, incidental take is defined as take that results from, but is not the purpose of, carrying out an otherwise lawful activity. Under the PBO and 4(d) rule, all incidental take of the NLEB is exempted from the ESA's take prohibitions under certain conditions. However, incidental take is prohibited within one quarter mile from known hibernacula and winter roost, or within 150 feet from a known maternity roost tree during the months of June and July.

In consideration of known hibernacula, winter roosts, and maternity roost tree locations in South Carolina, this letter hereby offers blanket concurrence for a may affect, but is not likely to adversely affect determination for the NLEB if the proposed work occurs more than one quarter mile from known hibernacula, winter roosts, or is further than 150 feet from a known maternity roost trees. If an activity falls within one-quarter mile of hibernacula or winter roost or within 150 feet of a maternity roost tree additional consultation with the Service will be required. As a conservation measure for all projects it is recommended that all tree clearing activities be conducted during the NLEB inactive season of November 15th to March 31st of any given year.

The Service appreciates your cooperation in the protection of federally listed species and their habitats in South Carolina.

Sincerely,

Thomas D. McCoy Field Supervisor



County of Lexington

212 South Lake Drive, Ste. 401, Lexington SC 29072 Phone: (803)785-8121 Fax: (803)785-8188

DISASTER RECOVERY PROGRAM

March 30, 2022

Mr. Tom McCoy
Field Supervisor
South Carolina Ecological Services Field Office
U.S. Fish and Wildlife Service
176 Croghan Spur Road, Suite 200
Charleston, SC 29407

RE: Bagpipe Road Improvements Project

Dear Mr. McCoy:

Lexington County has received an allocation through a Community Development Block Grant - Disaster Recovery (CDBG-DR) from the U.S. Department of Housing and Urban Development to help fund discovery recovery efforts resulting from recent storms. Under the CDBG-DR funding umbrella, funding will be allocated for grading and paving approximately 1.3 miles of Bagpipe Road between Quattlebaum Road and Fairview Road (US Highway 178) in Lexington County (see attached Figure 1 showing the project area).

Lexington County is facilitating the federally required environmental review for the CDBG-DR Bagpipe Road Improvements Project in accordance with 24 CFR Part 58. As part of the federal compliance effort, Lexington County is requesting informal threatened and endangered (T&E) species consultation from the U.S. Fish and Wildlife Service (USFWS) under Section 7 of the Endangered Species Act concerning the Bagpipe Road Improvements Project.

In a letter dated April 26, 2021, the county consulted with your office regarding this project and on April 29, 2021, received an e-mail from Mark Caldwell, Deputy Field Supervisor, stating that no known occurrences of threatened or endangered species were within or near the project area. Since then, the project area has been slightly expanded, as shown in Figure 1.

A USFWS Official Species List for the project area was generated through the Information for Planning and Consultation (IPaC) website and is attached to this letter.

Mammals

There are no mammals listed in the Official Species List.



County of Lexington

212 South Lake Drive, Ste. 401, Lexington SC 29072 Phone: (803)785-8121 Fax: (803)785-8188

DISASTER RECOVERY PROGRAM

<u>Birds</u>

The endangered red-cockaded woodpecker (*Picoides borealis*) has been found in Lexington County. The South Carolina Department of Natural Resources (SCDNR) Rare, Threatened and Endangered Species Inventory (RTESI) contains current records of the red-cockaded woodpecker within Lexington County. The SCDNR RTESI reports that the last reported instance of a red-cockaded woodpecker in Lexington County is greater than 40 years old.

To mitigate potential impacts on this species, a pre-construction survey will be performed in the project area by a qualified biologist for habitat, nests and eggs to avoid impacts on the red-cockaded woodpecker and/or migratory birds. If the red-cockaded woodpecker or other migratory birds are found onsite, best management practices (BMPs) would be implemented for avoiding harassment and harm to the red-cockaded woodpecker or migratory birds. These BMPs include to the maximum extent practicable, scheduling ground-disturbing activities and all vegetation removal, trimming, and grading of vegetated areas outside of April through July for the red-cockaded woodpecker or outside of the peak bird breeding season using all available resources to identify peak breeding months for local bird species. BMPs also include minimizing impacts to pine tree habitat where feasible through buffers adjacent to direct impact construction areas. If impacts to the woodpecker cannot be avoided, Lexington County would conduct further Section 7 consultation with the USFWS.

Reptiles

There are no reptiles listed in the Official Species List.

Insects

The candidate insect monarch butterfly is listed in the Official Species List. Monarch butterflies undertake long-distance migration and overwinter as adults at forested locations in Mexico and California. South Carolina is an important state in monarch migration because it is situated between the principal breeding grounds in the north and the overwintering areas in Mexico and Florida. Monarchs travel through South Carolina both in the fall and the spring, with principal flyways along the eastern coast of South Carolina, Georgia to Florida or through Texas to Mexico. The monarch butterfly migrates north through the central latitudes in approximately late April through May and migrates south through the central latitudes after they emerge about mid-August. Adult monarch butterflies feed on nectar from a wide variety of flowers, while reproduction depends on presence of milkweed, the sole food source for larvae.

<u>Plants</u>

The endangered plant species smooth coneflower (*Echinacea laevigata*) is listed in the Official Species List. Smooth coneflower occurs primarily in open woods, cedar barrens, roadsides, dry limestone bluffs, utility line rights-of-way and other sunny to partly sunny situations in North Carolina, South Carolina, Virginia, and Georgia. Historically, the species habitat was prairie-like or post oak-blackjack oak savannah



County of Lexington

212 South Lake Drive, Ste. 401, Lexington SC 29072 Phone: (803)785-8121 Fax: (803)785-8188

DISASTER RECOVERY PROGRAM

type that was maintained by fires set by Native Americans. There are eight populations in South Carolina; however, per the 2011 USFWS Smooth Coneflower (*Echinacea laevigata*) 5-year Review: Summary and Evaluation, there are no populations in Lexington County. Additionally, the smooth coneflower is not listed as an endangered, threatened or at-risk (under review) species in Lexington County per the USFWS Charleston Field Office. This letter finds no effect on the smooth coneflower as a result of this project.

Determination

Pursuant to Section 7 of the Endangered Species Act and based on the information presented above, Lexington County requests from the USFWS a letter of concurrence with its finding of Not Likely to Adversely Affect for the red-cockaded woodpecker and a finding of no effect for the smooth coneflower. Lexington County is dedicated to providing disaster assistance to address the impacts of recent storms in Lexington County as quickly as possible. Please respond no later than 30 days from receipt of this letter.

Please contact me with your comments or any questions at sfox@lex-co.com or at the address in the letterhead.

Sincerely,

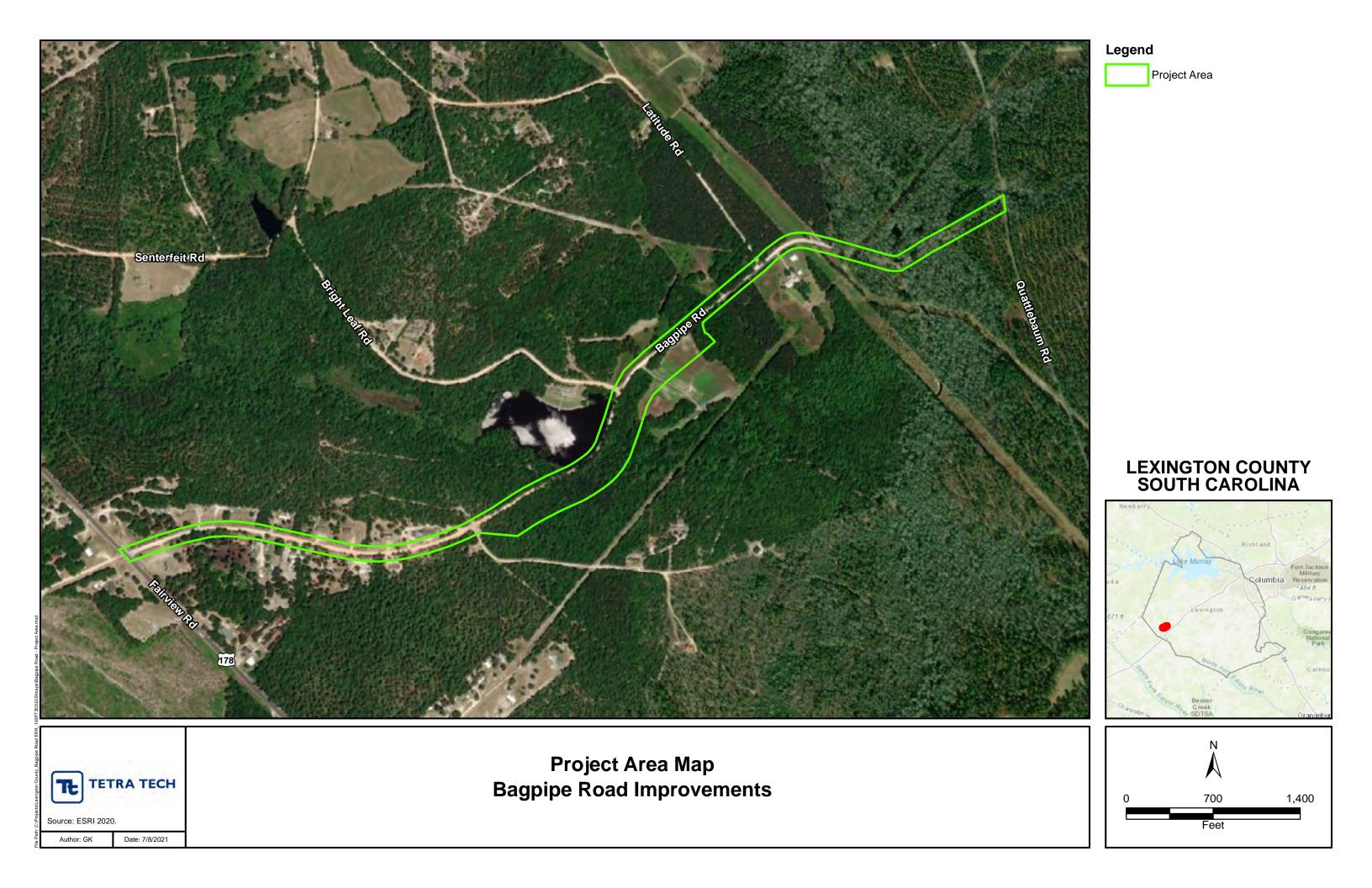
Sandy Fox Grants Manager

Attachments:

Figure 1 – Project Area

Official Species List

Table 1 - Federal Threatened and Endangered Species





United States Department of the Interior



FISH AND WILDLIFE SERVICE

South Carolina Ecological Services 176 Croghan Spur Road, Suite 200 Charleston, SC 29407-7558 Phone: (843) 727-4707 Fax: (843) 727-4218

http://www.fws.gov/charleston/

In Reply Refer To: March 15, 2022

Project Code: 2022-0020281

Project Name: CDBG-DR Bagpipe Road Improvements

Subject: List of threatened and endangered species that may occur in your proposed project

location or may be affected by your proposed project

To Whom It May Concern:

The enclosed species list identifies threatened, endangered, proposed and candidate species, as well as proposed and final designated critical habitat, that may occur within the boundary of your proposed project and/or may be affected by your proposed project. The species list fulfills the requirements of the U.S. Fish and Wildlife Service (Service) under section 7(c) of the Endangered Species Act (Act) of 1973, as amended (16 U.S.C. 1531 *et seq.*).

New information based on updated surveys, changes in the abundance and distribution of species, changed habitat conditions, or other factors could change this list. Please feel free to contact us if you need more current information or assistance regarding the potential impacts to federally proposed, listed, and candidate species and federally designated and proposed critical habitat. Please note that under 50 CFR 402.12(e) of the regulations implementing section 7 of the Act, the accuracy of this species list should be verified after 90 days. This verification can be completed formally or informally as desired. The Service recommends that verification be completed by visiting the ECOS-IPaC website at regular intervals during project planning and implementation for updates to species lists and information. An updated list may be requested through the ECOS-IPaC system by completing the same process used to receive the enclosed list.

The purpose of the Act is to provide a means whereby threatened and endangered species and the ecosystems upon which they depend may be conserved. Under sections 7(a)(1) and 7(a)(2) of the Act and its implementing regulations (50 CFR 402 *et seq.*), Federal agencies are required to utilize their authorities to carry out programs for the conservation of threatened and endangered species and to determine whether projects may affect threatened and endangered species and/or designated critical habitat.

A Biological Assessment is required for construction projects (or other undertakings having similar physical impacts) that are major Federal actions significantly affecting the quality of the human environment as defined in the National Environmental Policy Act (42 U.S.C. 4332(2)

03/15/2022 2

(c)). For projects other than major construction activities, the Service suggests that a biological evaluation similar to a Biological Assessment be prepared to determine whether the project may affect listed or proposed species and/or designated or proposed critical habitat. Recommended contents of a Biological Assessment are described at 50 CFR 402.12.

If a Federal agency determines, based on the Biological Assessment or biological evaluation, that listed species and/or designated critical habitat may be affected by the proposed project, the agency is required to consult with the Service pursuant to 50 CFR 402. In addition, the Service recommends that candidate species, proposed species and proposed critical habitat be addressed within the consultation. More information on the regulations and procedures for section 7 consultation, including the role of permit or license applicants, can be found in the "Endangered Species Consultation Handbook" at:

http://www.fws.gov/endangered/esa-library/pdf/TOC-GLOS.PDF

Migratory Birds: In addition to responsibilities to protect threatened and endangered species under the Endangered Species Act (ESA), there are additional responsibilities under the Migratory Bird Treaty Act (MBTA) and the Bald and Golden Eagle Protection Act (BGEPA) to protect native birds from project-related impacts. Any activity, intentional or unintentional, resulting in take of migratory birds, including eagles, is prohibited unless otherwise permitted by the U.S. Fish and Wildlife Service (50 C.F.R. Sec. 10.12 and 16 U.S.C. Sec. 668(a)). For more information regarding these Acts see https://www.fws.gov/birds/policies-and-regulations.php.

The MBTA has no provision for allowing take of migratory birds that may be unintentionally killed or injured by otherwise lawful activities. It is the responsibility of the project proponent to comply with these Acts by identifying potential impacts to migratory birds and eagles within applicable NEPA documents (when there is a federal nexus) or a Bird/Eagle Conservation Plan (when there is no federal nexus). Proponents should implement conservation measures to avoid or minimize the production of project-related stressors or minimize the exposure of birds and their resources to the project-related stressors. For more information on avian stressors and recommended conservation measures see https://www.fws.gov/birds/bird-enthusiasts/threats-to-birds.php.

In addition to MBTA and BGEPA, Executive Order 13186: *Responsibilities of Federal Agencies to Protect Migratory Birds*, obligates all Federal agencies that engage in or authorize activities that might affect migratory birds, to minimize those effects and encourage conservation measures that will improve bird populations. Executive Order 13186 provides for the protection of both migratory birds and migratory bird habitat. For information regarding the implementation of Executive Order 13186, please visit https://www.fws.gov/birds/policies-and-regulations/executive-orders/e0-13186.php.

We appreciate your concern for threatened and endangered species. The Service encourages Federal agencies to include conservation of threatened and endangered species into their project planning to further the purposes of the Act. Please include the Consultation Code in the header of this letter with any request for consultation or correspondence about your project that you submit to our office.

Attachment(s):

- Official Species List
- USFWS National Wildlife Refuges and Fish Hatcheries
- Migratory Birds
- Wetlands

Official Species List

This list is provided pursuant to Section 7 of the Endangered Species Act, and fulfills the requirement for Federal agencies to "request of the Secretary of the Interior information whether any species which is listed or proposed to be listed may be present in the area of a proposed action".

This species list is provided by:

South Carolina Ecological Services 176 Croghan Spur Road, Suite 200 Charleston, SC 29407-7558 (843) 727-4707

Project Summary

Project Code: 2022-0020281

Event Code: None

Project Name: CDBG-DR Bagpipe Road Improvements

Project Type: Disaster-related Grants

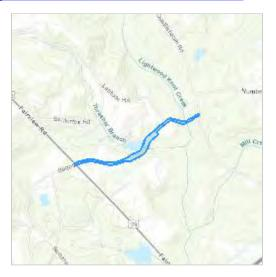
Project Description: The proposed project would involve the regrading and paving

approximately 1.3 miles of Bagpipe road between Quattlebaum Road and Fairview Road (US Highway 178). The construction activities would include clearing vegetation, grubbing, relocating utility infrastructure, fine

grading, and surfacing approximately 1.3 miles of roadway.

Project Location:

Approximate location of the project can be viewed in Google Maps: https://www.google.com/maps/@33.8386234,-81.4618469423283,14z



Counties: Lexington County, South Carolina

Endangered Species Act Species

There is a total of 3 threatened, endangered, or candidate species on this species list.

Species on this list should be considered in an effects analysis for your project and could include species that exist in another geographic area. For example, certain fish may appear on the species list because a project could affect downstream species.

IPaC does not display listed species or critical habitats under the sole jurisdiction of NOAA Fisheries¹, as USFWS does not have the authority to speak on behalf of NOAA and the Department of Commerce.

See the "Critical habitats" section below for those critical habitats that lie wholly or partially within your project area under this office's jurisdiction. Please contact the designated FWS office if you have questions.

1. <u>NOAA Fisheries</u>, also known as the National Marine Fisheries Service (NMFS), is an office of the National Oceanic and Atmospheric Administration within the Department of Commerce.

Birds

NAME STATUS

Red-cockaded Woodpecker *Picoides borealis* Endangered

Red-cockaded Woodpecker *Picoides borealis*No critical habitat has been designated for this species.
Species profile: https://ecos.fws.gov/ecp/species/7614

Insects

NAME

Candidate

Endangered

Monarch Butterfly Danaus plexippus

No critical habitat has been designated for this species. Species profile: https://ecos.fws.gov/ecp/species/9743

Flowering Plants

NAME STATUS

Smooth Coneflower *Echinacea laevigata*

No critical habitat has been designated for this species. Species profile: https://ecos.fws.gov/ecp/species/3473

Critical habitats

THERE ARE NO CRITICAL HABITATS WITHIN YOUR PROJECT AREA UNDER THIS OFFICE'S JURISDICTION.

USFWS National Wildlife Refuge Lands And Fish Hatcheries

Any activity proposed on lands managed by the <u>National Wildlife Refuge</u> system must undergo a 'Compatibility Determination' conducted by the Refuge. Please contact the individual Refuges to discuss any questions or concerns.

THERE ARE NO REFUGE LANDS OR FISH HATCHERIES WITHIN YOUR PROJECT AREA.

03/15/2022

Migratory Birds

Certain birds are protected under the Migratory Bird Treaty Act¹ and the Bald and Golden Eagle Protection Act².

Any person or organization who plans or conducts activities that may result in impacts to migratory birds, eagles, and their habitats should follow appropriate regulations and consider implementing appropriate conservation measures, as described <u>below</u>.

- 1. The Migratory Birds Treaty Act of 1918.
- 2. The <u>Bald and Golden Eagle Protection Act</u> of 1940.
- 3. 50 C.F.R. Sec. 10.12 and 16 U.S.C. Sec. 668(a)

The birds listed below are birds of particular concern either because they occur on the <u>USFWS</u> <u>Birds of Conservation Concern</u> (BCC) list or warrant special attention in your project location. To learn more about the levels of concern for birds on your list and how this list is generated, see the FAQ <u>below</u>. This is not a list of every bird you may find in this location, nor a guarantee that every bird on this list will be found in your project area. To see exact locations of where birders and the general public have sighted birds in and around your project area, visit the <u>E-bird data mapping tool</u> (Tip: enter your location, desired date range and a species on your list). For projects that occur off the Atlantic Coast, additional maps and models detailing the relative occurrence and abundance of bird species on your list are available. Links to additional information about Atlantic Coast birds, and other important information about your migratory bird list, including how to properly interpret and use your migratory bird report, can be found below.

For guidance on when to schedule activities or implement avoidance and minimization measures to reduce impacts to migratory birds on your list, click on the PROBABILITY OF PRESENCE SUMMARY at the top of your list to see when these birds are most likely to be present and breeding in your project area.

NAME BREEDING SEASON

American Kestrel *Falco sparverius paulus*

Breeds Apr 1 to Aug 31

This is a Bird of Conservation Concern (BCC) only in particular Bird Conservation Regions (BCRs) in the continental USA https://ecos.fws.gov/ecp/species/9587

Probability Of Presence Summary

The graphs below provide our best understanding of when birds of concern are most likely to be present in your project area. This information can be used to tailor and schedule your project activities to avoid or minimize impacts to birds. Please make sure you read and understand the FAQ "Proper Interpretation and Use of Your Migratory Bird Report" before using or attempting to interpret this report.

Probability of Presence (■**)**

Each green bar represents the bird's relative probability of presence in the 10km grid cell(s) your project overlaps during a particular week of the year. (A year is represented as 12 4-week months.) A taller bar indicates a higher probability of species presence. The survey effort (see below) can be used to establish a level of confidence in the presence score. One can have higher confidence in the presence score if the corresponding survey effort is also high.

How is the probability of presence score calculated? The calculation is done in three steps:

- 1. The probability of presence for each week is calculated as the number of survey events in the week where the species was detected divided by the total number of survey events for that week. For example, if in week 12 there were 20 survey events and the Spotted Towhee was found in 5 of them, the probability of presence of the Spotted Towhee in week 12 is 0.25.
- 2. To properly present the pattern of presence across the year, the relative probability of presence is calculated. This is the probability of presence divided by the maximum probability of presence across all weeks. For example, imagine the probability of presence in week 20 for the Spotted Towhee is 0.05, and that the probability of presence at week 12 (0.25) is the maximum of any week of the year. The relative probability of presence on week 12 is 0.25/0.25 = 1; at week 20 it is 0.05/0.25 = 0.2.
- 3. The relative probability of presence calculated in the previous step undergoes a statistical conversion so that all possible values fall between 0 and 10, inclusive. This is the probability of presence score.

Breeding Season (

Yellow bars denote a very liberal estimate of the time-frame inside which the bird breeds across its entire range. If there are no yellow bars shown for a bird, it does not breed in your project area.

Survey Effort (|)

Vertical black lines superimposed on probability of presence bars indicate the number of surveys performed for that species in the 10km grid cell(s) your project area overlaps. The number of surveys is expressed as a range, for example, 33 to 64 surveys.

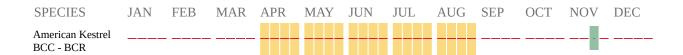
No Data (-)

A week is marked as having no data if there were no survey events for that week.

Survey Timeframe

Surveys from only the last 10 years are used in order to ensure delivery of currently relevant information. The exception to this is areas off the Atlantic coast, where bird returns are based on all years of available data, since data in these areas is currently much more sparse.

■ probability of presence ■ breeding season | survey effort − no data



Additional information can be found using the following links:

- Birds of Conservation Concern http://www.fws.gov/birds/management/managed-species/birds-of-conservation-concern.php
- Measures for avoiding and minimizing impacts to birds http://www.fws.gov/birds/management/project-assessment-tools-and-guidance/conservation-measures.php
- Nationwide conservation measures for birds http://www.fws.gov/migratorybirds/pdf/management/nationwidestandardconservationmeasures.pdf

Migratory Birds FAQ

Tell me more about conservation measures I can implement to avoid or minimize impacts to migratory birds.

Nationwide Conservation Measures describes measures that can help avoid and minimize impacts to all birds at any location year round. Implementation of these measures is particularly important when birds are most likely to occur in the project area. When birds may be breeding in the area, identifying the locations of any active nests and avoiding their destruction is a very helpful impact minimization measure. To see when birds are most likely to occur and be breeding in your project area, view the Probability of Presence Summary. Additional measures or permits may be advisable depending on the type of activity you are conducting and the type of infrastructure or bird species present on your project site.

What does IPaC use to generate the migratory birds potentially occurring in my specified location?

The Migratory Bird Resource List is comprised of USFWS <u>Birds of Conservation Concern</u> (BCC) and other species that may warrant special attention in your project location.

The migratory bird list generated for your project is derived from data provided by the <u>Avian Knowledge Network (AKN)</u>. The AKN data is based on a growing collection of <u>survey</u>, <u>banding</u>, <u>and citizen science datasets</u> and is queried and filtered to return a list of those birds reported as occurring in the 10km grid cell(s) which your project intersects, and that have been identified as warranting special attention because they are a BCC species in that area, an eagle (<u>Eagle Act</u> requirements may apply), or a species that has a particular vulnerability to offshore activities or development.

Again, the Migratory Bird Resource list includes only a subset of birds that may occur in your project area. It is not representative of all birds that may occur in your project area. To get a list of all birds potentially present in your project area, please visit the <u>AKN Phenology Tool</u>.

What does IPaC use to generate the probability of presence graphs for the migratory birds potentially occurring in my specified location?

The probability of presence graphs associated with your migratory bird list are based on data provided by the <u>Avian Knowledge Network (AKN)</u>. This data is derived from a growing collection of <u>survey</u>, <u>banding</u>, <u>and citizen science datasets</u>.

Probability of presence data is continuously being updated as new and better information becomes available. To learn more about how the probability of presence graphs are produced and how to interpret them, go the Probability of Presence Summary and then click on the "Tell me about these graphs" link.

How do I know if a bird is breeding, wintering, migrating or present year-round in my project area?

To see what part of a particular bird's range your project area falls within (i.e. breeding, wintering, migrating or year-round), you may refer to the following resources: The Cornell Lab of Ornithology All About Birds Bird Guide, or (if you are unsuccessful in locating the bird of interest there), the Cornell Lab of Ornithology Neotropical Birds guide. If a bird on your migratory bird species list has a breeding season associated with it, if that bird does occur in your project area, there may be nests present at some point within the timeframe specified. If "Breeds elsewhere" is indicated, then the bird likely does not breed in your project area.

What are the levels of concern for migratory birds?

Migratory birds delivered through IPaC fall into the following distinct categories of concern:

- 1. "BCC Rangewide" birds are <u>Birds of Conservation Concern</u> (BCC) that are of concern throughout their range anywhere within the USA (including Hawaii, the Pacific Islands, Puerto Rico, and the Virgin Islands);
- 2. "BCC BCR" birds are BCCs that are of concern only in particular Bird Conservation Regions (BCRs) in the continental USA; and
- 3. "Non-BCC Vulnerable" birds are not BCC species in your project area, but appear on your list either because of the Eagle Act requirements (for eagles) or (for non-eagles) potential susceptibilities in offshore areas from certain types of development or activities (e.g. offshore energy development or longline fishing).

Although it is important to try to avoid and minimize impacts to all birds, efforts should be made, in particular, to avoid and minimize impacts to the birds on this list, especially eagles and BCC species of rangewide concern. For more information on conservation measures you can implement to help avoid and minimize migratory bird impacts and requirements for eagles, please see the FAQs for these topics.

Details about birds that are potentially affected by offshore projects

For additional details about the relative occurrence and abundance of both individual bird species and groups of bird species within your project area off the Atlantic Coast, please visit the Northeast Ocean Data Portal. The Portal also offers data and information about other taxa besides birds that may be helpful to you in your project review. Alternately, you may download the bird model results files underlying the portal maps through the NOAA NCCOS Integrative Statistical Modeling and Predictive Mapping of Marine Bird Distributions and Abundance on the Atlantic Outer Continental Shelf project webpage.

Bird tracking data can also provide additional details about occurrence and habitat use throughout the year, including migration. Models relying on survey data may not include this information. For additional information on marine bird tracking data, see the <u>Diving Bird Study</u> and the <u>nanotag studies</u> or contact <u>Caleb Spiegel</u> or <u>Pam Loring</u>.

What if I have eagles on my list?

If your project has the potential to disturb or kill eagles, you may need to <u>obtain a permit</u> to avoid violating the Eagle Act should such impacts occur.

Proper Interpretation and Use of Your Migratory Bird Report

The migratory bird list generated is not a list of all birds in your project area, only a subset of birds of priority concern. To learn more about how your list is generated, and see options for identifying what other birds may be in your project area, please see the FAQ "What does IPaC use to generate the migratory birds potentially occurring in my specified location". Please be aware this report provides the "probability of presence" of birds within the 10 km grid cell(s) that overlap your project; not your exact project footprint. On the graphs provided, please also look carefully at the survey effort (indicated by the black vertical bar) and for the existence of the "no data" indicator (a red horizontal bar). A high survey effort is the key component. If the survey effort is high, then the probability of presence score can be viewed as more dependable. In contrast, a low survey effort bar or no data bar means a lack of data and, therefore, a lack of certainty about presence of the species. This list is not perfect; it is simply a starting point for identifying what birds of concern have the potential to be in your project area, when they might be there, and if they might be breeding (which means nests might be present). The list helps you know what to look for to confirm presence, and helps guide you in knowing when to implement conservation measures to avoid or minimize potential impacts from your project activities, should presence be confirmed. To learn more about conservation measures, visit the FAQ "Tell me about conservation measures I can implement to avoid or minimize impacts to migratory birds" at the bottom of your migratory bird trust resources page.

03/15/2022

Wetlands

Impacts to <u>NWI wetlands</u> and other aquatic habitats may be subject to regulation under Section 404 of the Clean Water Act, or other State/Federal statutes.

For more information please contact the Regulatory Program of the local <u>U.S. Army Corps of Engineers District</u>.

Please note that the NWI data being shown may be out of date. We are currently working to update our NWI data set. We recommend you verify these results with a site visit to determine the actual extent of wetlands on site.

WETLAND INFORMATION WAS NOT AVAILABLE WHEN THIS SPECIES LIST WAS GENERATED. PLEASE VISIT https://www.fws.gov/wetlands/data/mapper.html OR CONTACT THE FIELD OFFICE FOR FURTHER INFORMATION.

03/15/2022

IPaC User Contact Information

Agency: Tetra Tech Inc Name: Cynthia Breene Address: 1999 Harrison St

Address Line 2: Suite 500
City: Oakland
State: CA
Zip: 94612

Email cynthia.breene@tetratech.com

Phone: 5103106341



212 South Lake Drive, Ste. 401, Lexington SC 29072 Phone: (803)785-8121 Fax: (803)785-8188

DISASTER RECOVERY PROGRAM

Table 1 Federal Threatened and Endangered Species

Common Name and Scientific Name	Federal/State Status
Birds	
Red-cockaded Woodpecker (Picoides borealis)	(E/E)
Insects	
Monarch Butterfly (Danaus plexippus)	(C/-)
Plants	
Smooth Coneflower (Echinacea laevigata)	(E/-)

Sources:

USFWS. 2022. Official species list of threatened and endangered species that may occur in the proposed project location (Project Name: CDBG-DR Bagpipe Road Improvements). Requested by Tetra Tech via USFWS Information for Planning and Consultation (IPaC) website, March 15, 2022.

South Carolina Department of Natural Resources, Rare, Threatened, and Endangered Species Inventory [web application] available at

https://experience.arcgis.com/experience/af61ba156d054cc7b3e27d09a0c35c0f and accessed on March 16, 2022.

From: Caldwell, Mark < mark caldwell@fws.gov >

Sent: Thursday, April 29, 2021 8:25 AM **To:** Fox, Sandy <sfox@lex-co.com>

Subject: [External] FW: Lexington scan and map

Ms. Fox,

The U.S. Fish and Wildlife Service (Service) has received your April 26, 2021, letter and accompanying information regarding the proposed grading and paving of Bagpipe Road in Lexington County, SC. Lexington County has received a Community Development Block Grant from the Department of Housing and Urban Development to affect the work. Upon review of the submitted information and in comparison to our species and habitat database, there are no known occurrences of any threatened or endangered species within, or in close proximity to, the project area.

Prior to submitting future projects, please visit the South Carolina Ecological Services Field Office Web site, www.fws.gov/southeast/charleston/project-planning/, and review the criteria listed in the "Department of Commerce, HUD, and USDA Rural Developments Clearance Letter." If your described project meets the defined criteria it is not necessary to contact the Service, you may download a copy of the clearance letter from the Web site to reflect the Service's concurrence.

Please note that obligations under the Endangered Species Act of 1973 must be reconsidered if: (1) new information reveals impacts of this identified action that may affect listed species or critical habitat in a manner not previously considered, (2) this action is subsequently modified in a manner, which was not considered in this assessment, or (3) a new species is listed or critical habitat is determined that may be affected by the identified action. If any of the above applies to a revised project, you must submit the project to the South Carolina Ecological Services Field Office for our review and approval before construction starts.

The Service recommends that you contact the South Carolina Department of Natural Resources regarding potential impacts to State protected species. If the proposed projects may impact wetland resources, you should contact the U.S. Army Corps of Engineers, Charleston District.

Mark

Mark A. Caldwell
Deputy Field Supervisor
US Fish and Wildlife Service
South Atlantic-Gulf Region
South Carolina Ecological Services
176 Croghan Spur Road, Suite 200
Charleston, SC 29407
843-300-0426 (direct line)
843-870-0041 (cell)
843-300-0189 – facsimile

What should we do if we see an endangered animal eating an endangered plant on Federal lands?

This email correspondence and any attachments to and from this sender is subject to the Freedom of Information Act and may be disclosed to third parties.

From: McCoy, Thomas < thomas mccoy@fws.gov >

Sent: Wednesday, April 28, 2021 2:06 PM **To:** Caldwell, Mark <mark_caldwell@fws.gov>

Subject: Lexington scan and map

BagPipe Road project to assign.

Tom

Thomas (**Tom**) D. McCoy, Field Supervisor for Ecological Services Department of the Interior – U.S. Fish and Wildlife Service South Atlantic-Gulf Region (Region 2) South Carolina Ecological Services Field Office 176 Croghan Spur Road, Suite 200 Charleston, South Carolina 29407

Main Phone Line: 843.727.4707 Direct Phone Line: 843.300.0431

Work Cell: 843.576.9862 Fax: 843.300.0204

Email: thomas mccoy@fws.gov

Visit our Web Page for more information about our office at https://www.fws.gov/southeast/charleston

NOTE: This email correspondence and any attachments to and from this sender is subject to the Freedom of Information Act (FOIA) and may be disclosed to third parties.



212 South Lake Drive, Ste. 401, Lexington SC 29072 Phone: (803)785-8121 Fax: (803)785-8188

DISASTER RECOVERY PROGRAM

April 26, 2021

Mr. Tom McCoy Field Supervisor South Carolina Ecological Services Field Office U.S. Fish and Wildlife Service 176 Croghan Spur Road, Suite 200 Charleston, SC 29407

RE: Bagpipe Road Improvements Project

Dear Mr. McCoy:

Lexington County has received an allocation through a Community Development Block Grant - Disaster Recovery (CDBG-DR) from the U.S. Department of Housing and Urban Development to help fund discovery recovery efforts resulting from recent storms. Under the CDBG-DR funding umbrella, funding will be allocated for grading and paving approximately 1.3 miles of Bagpipe Road between Quattlebaum Road and Fairview Road (US Highway 178) in Lexington County (see attached Figure 1 showing the project area).

Lexington County is facilitating the federally required environmental review for the CDBG-DR Bagpipe Road Improvements Project in accordance with 24 CFR Part 58. As part of the federal compliance effort, Lexington County is requesting informal threatened and endangered (T&E) species consultation from the U.S. Fish and Wildlife Service (USFWS) under Section 7 of the Endangered Species Act concerning the Bagpipe Road Improvements Project.

A USFWS Official Species List for the project area was generated through the Information for Planning and Consultation (IPaC) website and is attached to this letter.

Mammals

There are no mammals listed in USFWS Official Species List for the Bagpipe Road Improvements Project footprint.

<u>Birds</u>

The endangered red-cockaded woodpecker (*Picoides borealis*) has been found in Lexington County. The South Carolina Department of Natural Resources (SCDNR) Rare, Threatened and Endangered Species Inventory (RTESI) contains current records of the red-cockaded woodpecker within Lexington County. The SCDNR RTESI reports that the last reported instance of a red-cockaded woodpecker in Lexington County is greater than 40 years old.



212 South Lake Drive, Ste. 401, Lexington SC 29072 Phone: (803)785-8121 Fax: (803)785-8188

DISASTER RECOVERY PROGRAM

To mitigate potential impacts on this species, a pre-construction survey will be performed in the project area by a qualified biologist for habitat, nests and eggs to avoid impacts on the red-cockaded woodpecker and/or migratory birds. If the red-cockaded woodpecker or other migratory birds are found onsite, best management practices (BMPs) would be implemented for avoiding harassment and harm to the red-cockaded woodpecker or migratory birds. These BMPs include to the maximum extent practicable, scheduling ground-disturbing activities and all vegetation removal, trimming, and grading of vegetated areas outside of April through July for the red-cockaded woodpecker or outside of the peak bird breeding season using all available resources to identify peak breeding months for local bird species. BMPs also include minimizing impacts to pine tree habitat where feasible through buffers adjacent to direct impact construction areas. If impacts to the woodpecker cannot be avoided, Lexington County would conduct further Section 7 consultation with the USFWS.

Reptiles

There are no reptiles listed in USFWS Official Species List for the Bagpipe Road Improvements Project footprint.

Insects

There are no insects listed in USFWS Official Species List for the Bagpipe Road Improvements Project footprint.

Plants

The endangered plant species smooth coneflower (*Echinacea laevigata*) is listed in USFWS Official Species List for the Bagpipe Road Improvements Project footprint. Smooth coneflower occurs primarily in open woods, cedar barrens, roadsides, dry limestone bluffs, utility line rights-of-way and other sunny to partly sunny situations in North Carolina, South Carolina, Virginia, and Georgia. Historically, the species habitat was prairie-like or post oak-blackjack oak savannah type that was maintained by fires set by Native Americans. There are eight populations in South Carolina; however, per the 2011 USFWS Smooth Coneflower (*Echinacea laevigata*) 5-year Review: Summary and Evaluation, there are no populations in Lexington County. Additionally, the smooth coneflower is not listed as an endangered, threatened or atrisk (under review) species in Lexington County per the USFWS Charleston Field Office. This letter finds no effect on the smooth coneflower as a result of this project.

Determination

Pursuant to Section 7 of the Endangered Species Act and based on the information presented above, Lexington County requests from the USFWS a letter of concurrence with its finding of Not Likely to Adversely Affect for the red-cockaded woodpecker and a finding of no effect for the smooth coneflower. Lexington County is dedicated to providing disaster assistance to address the impacts of recent storms in Lexington County as quickly as possible. Please respond no later than 30 days from receipt of this letter.



212 South Lake Drive, Ste. 401, Lexington SC 29072 Phone: (803)785-8121 Fax: (803)785-8188

DISASTER RECOVERY PROGRAM

Please contact me with your comments or any questions at sfox@lex-co.com or at the address in the letterhead.

Sincerely,

Sandy Fox

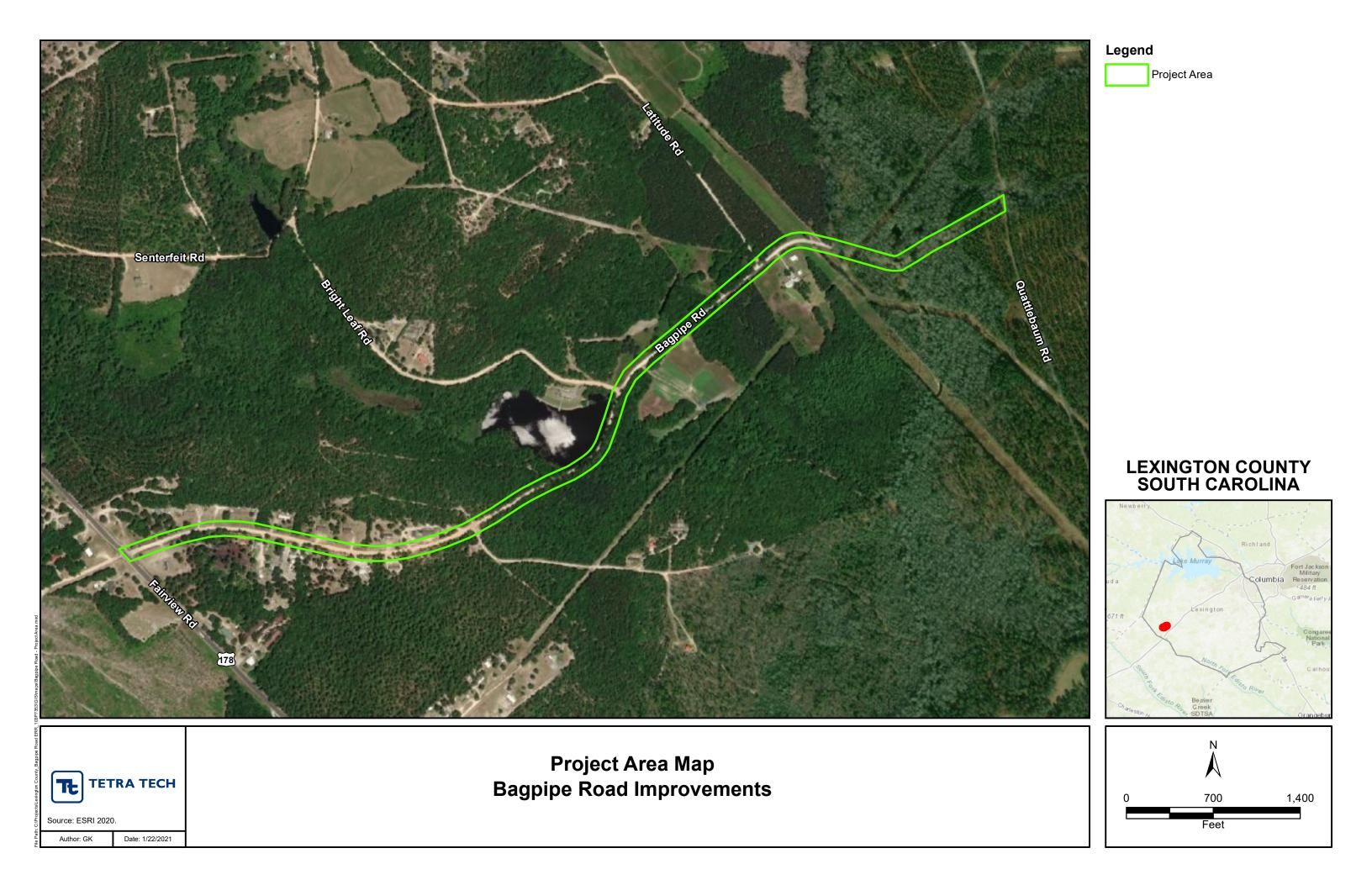
Grant Administrator

Attachments:

Project Area Map

Official Species List

Table 1 - Federal Threatened and Endangered Species





United States Department of the Interior



FISH AND WILDLIFE SERVICE

South Carolina Ecological Services 176 Croghan Spur Road, Suite 200 Charleston, SC 29407-7558 Phone: (843) 727-4707 Fax: (843) 727-4218

http://www.fws.gov/charleston/

In Reply Refer To: February 08, 2021

Consultation Code: 04ES1000-2021-SLI-0359

Event Code: 04ES1000-2021-E-00831

Project Name: CDBG-DR Bagpipe Road Improvements

Subject: List of threatened and endangered species that may occur in your proposed project

location or may be affected by your proposed project

To Whom It May Concern:

The enclosed species list identifies threatened, endangered, proposed and candidate species, as well as proposed and final designated critical habitat, that may occur within the boundary of your proposed project and/or may be affected by your proposed project. The species list fulfills the requirements of the U.S. Fish and Wildlife Service (Service) under section 7(c) of the Endangered Species Act (Act) of 1973, as amended (16 U.S.C. 1531 *et seq.*).

New information based on updated surveys, changes in the abundance and distribution of species, changed habitat conditions, or other factors could change this list. Please feel free to contact us if you need more current information or assistance regarding the potential impacts to federally proposed, listed, and candidate species and federally designated and proposed critical habitat. Please note that under 50 CFR 402.12(e) of the regulations implementing section 7 of the Act, the accuracy of this species list should be verified after 90 days. This verification can be completed formally or informally as desired. The Service recommends that verification be completed by visiting the ECOS-IPaC website at regular intervals during project planning and implementation for updates to species lists and information. An updated list may be requested through the ECOS-IPaC system by completing the same process used to receive the enclosed list.

The purpose of the Act is to provide a means whereby threatened and endangered species and the ecosystems upon which they depend may be conserved. Under sections 7(a)(1) and 7(a)(2) of the Act and its implementing regulations (50 CFR 402 *et seq.*), Federal agencies are required to utilize their authorities to carry out programs for the conservation of threatened and endangered species and to determine whether projects may affect threatened and endangered species and/or designated critical habitat.

A Biological Assessment is required for construction projects (or other undertakings having similar physical impacts) that are major Federal actions significantly affecting the quality of the human environment as defined in the National Environmental Policy Act (42 U.S.C. 4332(2) (c)). For projects other than major construction activities, the Service suggests that a biological evaluation similar to a Biological Assessment be prepared to determine whether the project may affect listed or proposed species and/or designated or proposed critical habitat. Recommended contents of a Biological Assessment are described at 50 CFR 402.12.

If a Federal agency determines, based on the Biological Assessment or biological evaluation, that listed species and/or designated critical habitat may be affected by the proposed project, the agency is required to consult with the Service pursuant to 50 CFR 402. In addition, the Service recommends that candidate species, proposed species and proposed critical habitat be addressed within the consultation. More information on the regulations and procedures for section 7 consultation, including the role of permit or license applicants, can be found in the "Endangered Species Consultation Handbook" at:

http://www.fws.gov/endangered/esa-library/pdf/TOC-GLOS.PDF

Please be aware that bald and golden eagles are protected under the Bald and Golden Eagle Protection Act (16 U.S.C. 668 *et seq.*), and projects affecting these species may require development of an eagle conservation plan

(http://www.fws.gov/windenergy/eagle_guidance.html). Additionally, wind energy projects should follow the wind energy guidelines (http://www.fws.gov/windenergy/) for minimizing impacts to migratory birds and bats.

Guidance for minimizing impacts to migratory birds for projects including communications towers (e.g., cellular, digital television, radio, and emergency broadcast) can be found at: http://www.fws.gov/migratorybirds/CurrentBirdIssues/Hazards/towers/towers.htm; http://www.towerkill.com; and http://www.fws.gov/migratorybirds/CurrentBirdIssues/Hazards/towers/comtow.html.

We appreciate your concern for threatened and endangered species. The Service encourages Federal agencies to include conservation of threatened and endangered species into their project planning to further the purposes of the Act. Please include the Consultation Tracking Number in the header of this letter with any request for consultation or correspondence about your project that you submit to our office.

Attachment(s):

- Official Species List
- USFWS National Wildlife Refuges and Fish Hatcheries
- Migratory Birds

Official Species List

This list is provided pursuant to Section 7 of the Endangered Species Act, and fulfills the requirement for Federal agencies to "request of the Secretary of the Interior information whether any species which is listed or proposed to be listed may be present in the area of a proposed action".

This species list is provided by:

South Carolina Ecological Services 176 Croghan Spur Road, Suite 200 Charleston, SC 29407-7558 (843) 727-4707

Project Summary

Consultation Code: 04ES1000-2021-SLI-0359 Event Code: 04ES1000-2021-E-00831

Project Name: CDBG-DR Bagpipe Road Improvements

Project Type: TRANSPORTATION

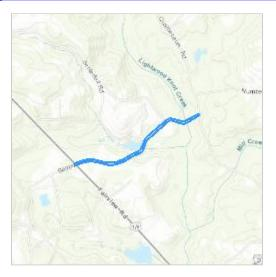
Project Description: The proposed project would involve the regrading and paving

approximately 1.3 miles of Bagpipe road between Quattlebaum Road and Fairview Road (US Highway 178). The construction activities would include clearing vegetation, grubbing, relocating utility infrastructure, fine

grading, and surfacing approximately 1.3 miles of roadway.

Project Location:

Approximate location of the project can be viewed in Google Maps: https://www.google.com/maps/@33.838629999999995,-81.46221099885247,14z



Counties: Lexington County, South Carolina

Endangered Species Act Species

There is a total of 2 threatened, endangered, or candidate species on this species list.

Species on this list should be considered in an effects analysis for your project and could include species that exist in another geographic area. For example, certain fish may appear on the species list because a project could affect downstream species.

IPaC does not display listed species or critical habitats under the sole jurisdiction of NOAA Fisheries¹, as USFWS does not have the authority to speak on behalf of NOAA and the Department of Commerce.

See the "Critical habitats" section below for those critical habitats that lie wholly or partially within your project area under this office's jurisdiction. Please contact the designated FWS office if you have questions.

NOAA Fisheries, also known as the National Marine Fisheries Service (NMFS), is an
office of the National Oceanic and Atmospheric Administration within the Department of
Commerce.

Birds

NAME STATUS

Red-cockaded Woodpecker Picoides borealis

Endangered

No critical habitat has been designated for this species. Species profile: https://ecos.fws.gov/ecp/species/7614

Flowering Plants

NAME STATUS

Smooth Coneflower *Echinacea laevigata*

Endangered

No critical habitat has been designated for this species. Species profile: https://ecos.fws.gov/ecp/species/3473

Critical habitats

THERE ARE NO CRITICAL HABITATS WITHIN YOUR PROJECT AREA UNDER THIS OFFICE'S JURISDICTION.

USFWS National Wildlife Refuge Lands And Fish Hatcheries

Any activity proposed on lands managed by the <u>National Wildlife Refuge</u> system must undergo a 'Compatibility Determination' conducted by the Refuge. Please contact the individual Refuges to discuss any questions or concerns.

THERE ARE NO REFUGE LANDS OR FISH HATCHERIES WITHIN YOUR PROJECT AREA.

1

Migratory Birds

Certain birds are protected under the Migratory Bird Treaty Act¹ and the Bald and Golden Eagle Protection Act².

Any person or organization who plans or conducts activities that may result in impacts to migratory birds, eagles, and their habitats should follow appropriate regulations and consider implementing appropriate conservation measures, as described <u>below</u>.

- 1. The Migratory Birds Treaty Act of 1918.
- 2. The Bald and Golden Eagle Protection Act of 1940.
- 3. 50 C.F.R. Sec. 10.12 and 16 U.S.C. Sec. 668(a)

The birds listed below are birds of particular concern either because they occur on the <u>USFWS</u> <u>Birds of Conservation Concern</u> (BCC) list or warrant special attention in your project location. To learn more about the levels of concern for birds on your list and how this list is generated, see the FAQ <u>below</u>. This is not a list of every bird you may find in this location, nor a guarantee that every bird on this list will be found in your project area. To see exact locations of where birders and the general public have sighted birds in and around your project area, visit the <u>E-bird data mapping tool</u> (Tip: enter your location, desired date range and a species on your list). For projects that occur off the Atlantic Coast, additional maps and models detailing the relative occurrence and abundance of bird species on your list are available. Links to additional information about Atlantic Coast birds, and other important information about your migratory bird list, including how to properly interpret and use your migratory bird report, can be found below.

For guidance on when to schedule activities or implement avoidance and minimization measures to reduce impacts to migratory birds on your list, click on the PROBABILITY OF PRESENCE SUMMARY at the top of your list to see when these birds are most likely to be present and breeding in your project area.

NAME BREEDING SEASON

American Kestrel *Falco sparverius paulus*

Breeds Apr 1 to Aug 31

This is a Bird of Conservation Concern (BCC) only in particular Bird Conservation Regions (BCRs) in the continental USA

Probability Of Presence Summary

The graphs below provide our best understanding of when birds of concern are most likely to be present in your project area. This information can be used to tailor and schedule your project activities to avoid or minimize impacts to birds. Please make sure you read and understand the FAQ "Proper Interpretation and Use of Your Migratory Bird Report" before using or attempting to interpret this report.

Probability of Presence (■)

Each green bar represents the bird's relative probability of presence in the 10km grid cell(s) your project overlaps during a particular week of the year. (A year is represented as 12 4-week months.) A taller bar indicates a higher probability of species presence. The survey effort (see below) can be used to establish a level of confidence in the presence score. One can have higher confidence in the presence score if the corresponding survey effort is also high.

How is the probability of presence score calculated? The calculation is done in three steps:

- 1. The probability of presence for each week is calculated as the number of survey events in the week where the species was detected divided by the total number of survey events for that week. For example, if in week 12 there were 20 survey events and the Spotted Towhee was found in 5 of them, the probability of presence of the Spotted Towhee in week 12 is 0.25.
- 2. To properly present the pattern of presence across the year, the relative probability of presence is calculated. This is the probability of presence divided by the maximum probability of presence across all weeks. For example, imagine the probability of presence in week 20 for the Spotted Towhee is 0.05, and that the probability of presence at week 12 (0.25) is the maximum of any week of the year. The relative probability of presence on week 12 is 0.25/0.25 = 1; at week 20 it is 0.05/0.25 = 0.2.
- 3. The relative probability of presence calculated in the previous step undergoes a statistical conversion so that all possible values fall between 0 and 10, inclusive. This is the probability of presence score.

Breeding Season (

Yellow bars denote a very liberal estimate of the time-frame inside which the bird breeds across its entire range. If there are no yellow bars shown for a bird, it does not breed in your project area.

Survey Effort (|)

Vertical black lines superimposed on probability of presence bars indicate the number of surveys performed for that species in the 10km grid cell(s) your project area overlaps. The number of surveys is expressed as a range, for example, 33 to 64 surveys.

No Data (-)

A week is marked as having no data if there were no survey events for that week.

Survey Timeframe

Surveys from only the last 10 years are used in order to ensure delivery of currently relevant information. The exception to this is areas off the Atlantic coast, where bird returns are based on all years of available data, since data in these areas is currently much more sparse.

■ probability of presence ■ breeding season | survey effort − no data

SPECIES JAN FEB MAR APR MAY JUN JUL AUG SEP OCT NOV DEC



Additional information can be found using the following links:

- Birds of Conservation Concern http://www.fws.gov/birds/management/managed-species/birds-of-conservation-concern.php
- Measures for avoiding and minimizing impacts to birds http://www.fws.gov/birds/management/project-assessment-tools-and-guidance/conservation-measures.php
- Nationwide conservation measures for birds http://www.fws.gov/migratorybirds/pdf/management/nationwidestandardconservationmeasures.pdf

Migratory Birds FAQ

Tell me more about conservation measures I can implement to avoid or minimize impacts to migratory birds.

Nationwide Conservation Measures describes measures that can help avoid and minimize impacts to all birds at any location year round. Implementation of these measures is particularly important when birds are most likely to occur in the project area. When birds may be breeding in the area, identifying the locations of any active nests and avoiding their destruction is a very helpful impact minimization measure. To see when birds are most likely to occur and be breeding in your project area, view the Probability of Presence Summary. Additional measures or permits may be advisable depending on the type of activity you are conducting and the type of infrastructure or bird species present on your project site.

What does IPaC use to generate the migratory birds potentially occurring in my specified location?

The Migratory Bird Resource List is comprised of USFWS <u>Birds of Conservation Concern</u> (<u>BCC</u>) and other species that may warrant special attention in your project location.

The migratory bird list generated for your project is derived from data provided by the Avian Knowledge Network (AKN). The AKN data is based on a growing collection of survey, banding, and citizen science datasets and is queried and filtered to return a list of those birds reported as occurring in the 10km grid cell(s) which your project intersects, and that have been identified as warranting special attention because they are a BCC species in that area, an eagle (Eagle Act requirements may apply), or a species that has a particular vulnerability to offshore activities or development.

Again, the Migratory Bird Resource list includes only a subset of birds that may occur in your project area. It is not representative of all birds that may occur in your project area. To get a list of all birds potentially present in your project area, please visit the <u>AKN Phenology Tool</u>.

What does IPaC use to generate the probability of presence graphs for the migratory birds potentially occurring in my specified location?

The probability of presence graphs associated with your migratory bird list are based on data provided by the <u>Avian Knowledge Network (AKN)</u>. This data is derived from a growing collection of <u>survey</u>, <u>banding</u>, <u>and citizen science datasets</u>.

Probability of presence data is continuously being updated as new and better information becomes available. To learn more about how the probability of presence graphs are produced and how to interpret them, go the Probability of Presence Summary and then click on the "Tell me about these graphs" link.

How do I know if a bird is breeding, wintering, migrating or present year-round in my project area?

To see what part of a particular bird's range your project area falls within (i.e. breeding, wintering, migrating or year-round), you may refer to the following resources: The Cornell Lab of Ornithology All About Birds Bird Guide, or (if you are unsuccessful in locating the bird of interest there), the Cornell Lab of Ornithology Neotropical Birds guide. If a bird on your migratory bird species list has a breeding season associated with it, if that bird does occur in your project area, there may be nests present at some point within the timeframe specified. If "Breeds elsewhere" is indicated, then the bird likely does not breed in your project area.

What are the levels of concern for migratory birds?

Migratory birds delivered through IPaC fall into the following distinct categories of concern:

- 1. "BCC Rangewide" birds are <u>Birds of Conservation Concern</u> (BCC) that are of concern throughout their range anywhere within the USA (including Hawaii, the Pacific Islands, Puerto Rico, and the Virgin Islands);
- 2. "BCC BCR" birds are BCCs that are of concern only in particular Bird Conservation Regions (BCRs) in the continental USA; and
- 3. "Non-BCC Vulnerable" birds are not BCC species in your project area, but appear on your list either because of the Eagle Act requirements (for eagles) or (for non-eagles) potential susceptibilities in offshore areas from certain types of development or activities (e.g. offshore energy development or longline fishing).

Although it is important to try to avoid and minimize impacts to all birds, efforts should be made, in particular, to avoid and minimize impacts to the birds on this list, especially eagles and BCC species of rangewide concern. For more information on conservation measures you can implement to help avoid and minimize migratory bird impacts and requirements for eagles, please see the FAQs for these topics.

Details about birds that are potentially affected by offshore projects

For additional details about the relative occurrence and abundance of both individual bird species and groups of bird species within your project area off the Atlantic Coast, please visit the Northeast Ocean Data Portal. The Portal also offers data and information about other taxa besides birds that may be helpful to you in your project review. Alternately, you may download the bird model results files underlying the portal maps through the NOAA NCCOS Integrative Statistical Modeling and Predictive Mapping of Marine Bird Distributions and Abundance on the Atlantic Outer Continental Shelf project webpage.

Bird tracking data can also provide additional details about occurrence and habitat use throughout the year, including migration. Models relying on survey data may not include this information. For additional information on marine bird tracking data, see the <u>Diving Bird Study</u> and the <u>nanotag studies</u> or contact <u>Caleb Spiegel</u> or <u>Pam Loring</u>.

What if I have eagles on my list?

If your project has the potential to disturb or kill eagles, you may need to <u>obtain a permit</u> to avoid violating the Eagle Act should such impacts occur.

Proper Interpretation and Use of Your Migratory Bird Report

The migratory bird list generated is not a list of all birds in your project area, only a subset of birds of priority concern. To learn more about how your list is generated, and see options for identifying what other birds may be in your project area, please see the FAQ "What does IPaC use to generate the migratory birds potentially occurring in my specified location". Please be aware this report provides the "probability of presence" of birds within the 10 km grid cell(s) that overlap your project; not your exact project footprint. On the graphs provided, please also look carefully at the survey effort (indicated by the black vertical bar) and for the existence of the "no data" indicator (a red horizontal bar). A high survey effort is the key component. If the survey effort is high, then the probability of presence score can be viewed as more dependable. In contrast, a low survey effort bar or no data bar means a lack of data and, therefore, a lack of certainty about presence of the species. This list is not perfect; it is simply a starting point for identifying what birds of concern have the potential to be in your project area, when they might be there, and if they might be breeding (which means nests might be present). The list helps you know what to look for to confirm presence, and helps guide you in knowing when to implement conservation measures to avoid or minimize potential impacts from your project activities, should presence be confirmed. To learn more about conservation measures, visit the FAQ "Tell me about conservation measures I can implement to avoid or minimize impacts to migratory birds" at the bottom of your migratory bird trust resources page.



212 South Lake Drive, Ste. 401, Lexington SC 29072 Phone: (803)785-8121 Fax: (803)785-8188

DISASTER RECOVERY PROGRAM

Table 1 Federal Threatened and Endangered Species

Common Name and Scientific Name	Federal/State Statu			
Birds				
Red-cockaded Woodpecker (Picoides borealis)	(E/E)			
Plants				
Smooth Coneflower (Echinacea laevigata)	(E/-)			

Sources:

USFWS. 2021. Official species list of threatened and endangered species that may occur in the proposed project location (Project Name: CDBG-DR Bagpipe Road Improvements). Requested by Tetra Tech via USFWS Information for Planning and Consultation (IPaC) website, February 8, 2021.

South Carolina Department of Natural Resources, Rare, Threatened, and Endangered Species Inventory [web application] available at

https://experience.arcgis.com/experience/af61ba156d054cc7b3e27d09a0c35c0f and accessed on April 14, 2021.

Appendix E Farmlands Protection

FA	U.S. Departme RMLAND CONVER			ATING				
DARTI (Taka manuful) 5 4 4 5			f Land Evaluation	ution Request 8/9/21				
Name of Desired			Federal Agency Involved Housing and Urban Development					
Proposed Land Use Transportation County and State Lex							eiopmeni	
PART II (To be completed by NRCS)			eguest Received 5/27/2022		Person Completing Form: Kristine Ryan			
Does the site contain Prime, Unique, Statewide or Local Important Farmland?		YES NO		Irrigated		e Farm Size		
(If no, the FPPA does not apply - do not complete additional parts of this form)			✓	13,177				
Major Crop(s) Corn, Cotton, Small Grains	Farmable Land In Govt. Acres: 102,585	Jurisdictio		Amount of Farmland As Defined in FPPA Acres: 161,909 % 33				
Name of Land Evaluation System Used NCCPI		I Site Assessment System ONE Date Land Evaluation Returned by NRCS 5/31/22					IRCS	
PART III (To be completed by Federal Agency,				0/01/22	Alternativ	e Site Rating		
A. Total Acres To Be Converted Directly				Site A	Site B	Site C	Site D	
B. Total Acres To Be Converted Indirectly				23				
C. Total Acres In Site				0				
				23				
PART IV (To be completed by NRCS) Land E	valuation Information							
A. Total Acres Prime And Unique Farmland				0				
B. Total Acres Statewide Important or Local Imp				10				
C. Percentage Of Farmland in County Or Local				0.0224				
D. Percentage Of Farmland in Govt. Jurisdiction		ve Value		51				
PART V (To be completed by NRCS) Land Ev. Relative Value of Farmland To Be Conve	erted (Scale of 0 to 100 Points	3)		58				
PART VI (To be completed by Federal Agency) Site Assessment Criteria (Criteria are explained in 7 CFR 658.5 b. For Corridor project use form NRCS-CPA-106)			Maximum Points	Site A	Site B	Site C	Site D	
Area In Non-urban Use			(15)					
2. Perimeter In Non-urban Use			(10)					
Percent Of Site Being Farmed			(20)					
Protection Provided By State and Local Government	ernment		(20)					
Distance From Urban Built-up Area			(15)					
Distance To Urban Support Services			(15)					
7. Size Of Present Farm Unit Compared To Average			(10)					
Creation Of Non-farmable Farmland			(10)					
Availability Of Farm Support Services			(5)					
10. On-Farm Investments			(20)					
11. Effects Of Conversion On Farm Support Ser	vices		(10)					
12. Compatibility With Existing Agricultural Use			(10)					
TOTAL SITE ASSESSMENT POINTS			160	0	0	0	0	
PART VII (To be completed by Federal Agen	cy)							
Relative Value Of Farmland (From Part V)			100	58	0	0	0	
Total Site Assessment (From Part VI above or Id	cal site assessment)		160	0	00	0	0	
TOTAL POINTS (Total of above 2 lines)			260	58	0	0	0	
Site Selected: Dat	Date Of Selection			Was A Local		NO NO		
Reason For Selection:								
Name of Federal agency representative completing	this form. Handy 11	X			Da	te: / / /	22	
(See Instructions on reverse side)	00					Form AD-1	006 (03-02)	



May 31, 2022

County of Lexington 212 South Lake Drive, Ste. 401 Lexington, SC 29072

Attention: John Bock

Subject: Bagpipe Road Improvements

I have reviewed the information provided in your correspondence dated August 9, 2021, concerning the proposed Bagpipe Road Improvement project located in Lexington County, South Carolina. I apologize for miscommunication that delayed this review for so long. This review is part of the National Environmental Policy Act (NEPA) evaluation for the Housing and Urban Development (HUD). I have evaluated the proposed site as required by the Farmland Protection Policy Act (FPPA).

Attached is a completed AD-1006 form for the proposed road improvement. The proposed site includes 10 acres of farmland of statewide importance and 13 acres of not prime farmland. This proposed project will impact statewide important farmland in the county because .02% of important farmland will be converted. NRCS strongly encourages the use of accepted erosion control methods during construction and to place topsoil back as the surface layer.

For future reference, NRCS policy and procedures on prime and unique farmlands are published in the Code of Federal Regulations 7CFR657. The website is: https://www.ecfr.gov/cgi-bin/text-idx?SID=a5afcfaf7f6185ee7c835d365b1d478c&mc=true&tpl=/ecfrbrowse/Title07/7tab_02.tpl. Detailed information can be found in Section 657.5 on this website.

If you have further questions, please contact me at 803.253.3896 or by email at kristine.ryan@usda.gov.

Sincerely,

Kristine Ryan
State Soil Scientist

Natural Resources Conservation Service 1835 Assembly Street, Room 950 Columbia, South Carolina 29201 (803) 253-3935

Helping People Help the Land An Equal Opportunity Provider and Employer

F.	U.S. Departmen	_		ATING					
PART I (To be completed by Federal Agency)		Date Of Land Evaluation Request							
N (D : (Federal Agency Involved							
			County and State						
PART II (To be completed by NRCS)		Date Request Received By			Person Completing Form:				
Does the site contain Prime, Unique, Statewide or Local Important Farmland?			ES NO	Acres II	rigated Average Farm Size				
(If no, the FPPA does not apply - do not cor	mplete additional parts of this forn	additional parts of this form)							
Major Crop(s)	Farmable Land In Govt. Jurisdiction			Amount of F	armland As Defined in FPPA				
	Acres:				Acres: %				
Name of Land Evaluation System Used	Name of State or Local S	al Site Assessment System Date Land Evaluation Returned by NRCS					RCS		
PART III (To be completed by Federal Age	ncy)				Alternative Site Rating				
A. Total Acres To Be Converted Directly				Site A	Site B	Site C	Site D		
B. Total Acres To Be Converted Indirectly									
C. Total Acres In Site									
PART IV (To be completed by NRCS) Lan	d Evaluation Information								
A. Total Acres Prime And Unique Farmland									
B. Total Acres Statewide Important or Local									
C. Percentage Of Farmland in County Or Lo	·								
D. Percentage Of Farmland in Govt. Jurisdi		ve Value							
PART V (To be completed by NRCS) Land	Evaluation Criterion								
Relative Value of Farmland To Be Converted (Scale of 0 to 100 Points) PART VI (To be completed by Federal Agency) Site Assessment Criteria (Criteria are explained in 7 CFR 658.5 b. For Corridor project use form NRCS-CPA-106)			Maximum Points	Site A	Site B	Site C	Site D		
Area In Non-urban Use	<u></u>		(15)						
2. Perimeter In Non-urban Use			(10)						
3. Percent Of Site Being Farmed			(20)						
Protection Provided By State and Local Government			(20)						
5. Distance From Urban Built-up Area			(15)						
6. Distance To Urban Support Services			(15)						
7. Size Of Present Farm Unit Compared To Average			(10)						
8. Creation Of Non-farmable Farmland			(10)						
9. Availability Of Farm Support Services			(5)						
10. On-Farm Investments			(20)						
11. Effects Of Conversion On Farm Support Services			(10)						
12. Compatibility With Existing Agricultural U	Jse		(10)						
TOTAL SITE ASSESSMENT POINTS			160						
PART VII (To be completed by Federal Agency)									
Relative Value Of Farmland (From Part V)		100							
Total Site Assessment (From Part VI above or local site assessment)			160						
TOTAL POINTS (Total of above 2 lines)			260						
Site Selected:	Date Of Selection			A Local Site Assessment Used? YES NO					
Reason For Selection:									
Name of Federal agency representative completing this form:					D	ate:			

STEPS IN THE PROCESSING THE FARMLAND AND CONVERSION IMPACT RATING FORM

- Step 1 Federal agencies (or Federally funded projects) involved in proposed projects that may convert farmland, as defined in the Farmland Protection Policy Act (FPPA) to nonagricultural uses, will initially complete Parts I and III of the form. For Corridor type projects, the Federal agency shall use form NRCS-CPA-106 in place of form AD-1006. The Land Evaluation and Site Assessment (LESA) process may also be accessed by visiting the FPPA website, http://fppa.nrcs.usda.gov/lesa/.
- Step 2 Originator (Federal Agency) will send one original copy of the form together with appropriate scaled maps indicating location(s)of project site(s), to the Natural Resources Conservation Service (NRCS) local Field Office or USDA Service Center and retain a copy for their files. (NRCS has offices in most counties in the U.S. The USDA Office Information Locator may be found at http://offices.usda.gov/scripts/ndISAPI.dll/oip_public/USA_map, or the offices can usually be found in the Phone Book under U.S. Government, Department of Agriculture. A list of field offices is available from the NRCS State Conservationist and State Office in each State.)
- Step 3 NRCS will, within 10 working days after receipt of the completed form, make a determination as to whether the site(s) of the proposed project contains prime, unique, statewide or local important farmland. (When a site visit or land evaluation system design is needed, NRCS will respond within 30 working days.
- Step 4 For sites where farmland covered by the FPPA will be converted by the proposed project, NRCS will complete Parts II, IV and V of the form.
- Step 5 NRCS will return the original copy of the form to the Federal agency involved in the project, and retain a file copy for NRCS records.
- Step 6 The Federal agency involved in the proposed project will complete Parts VI and VII of the form and return the form with the final selected site to the servicing NRCS office.
- Step 7 The Federal agency providing financial or technical assistance to the proposed project will make a determination as to whether the proposed conversion is consistent with the FPPA.

INSTRUCTIONS FOR COMPLETING THE FARMLAND CONVERSION IMPACT RATING FORM

(For Federal Agency)

Part I: When completing the "County and State" questions, list all the local governments that are responsible for local land use controls where site(s) are to be evaluated.

Part III: When completing item B (Total Acres To Be Converted Indirectly), include the following:

- 1. Acres not being directly converted but that would no longer be capable of being farmed after the conversion, because the conversion would restrict access to them or other major change in the ability to use the land for agriculture.
- 2. Acres planned to receive services from an infrastructure project as indicated in the project justification (e.g. highways, utilities planned build out capacity) that will cause a direct conversion.

Part VI: Do not complete Part VI using the standard format if a State or Local site assessment is used. With local and NRCS assistance, use the local Land Evaluation and Site Assessment (LESA).

- 1. Assign the maximum points for each site assessment criterion as shown in § 658.5(b) of CFR. In cases of corridor-type project such as transportation, power line and flood control, criteria #5 and #6 will not apply and will, be weighted zero, however, criterion #8 will be weighted a maximum of 25 points and criterion #11 a maximum of 25 points.
- 2. Federal agencies may assign relative weights among the 12 site assessment criteria other than those shown on the FPPA rule after submitting individual agency FPPA policy for review and comment to NRCS. In all cases where other weights are assigned, relative adjustments must be made to maintain the maximum total points at 160. For project sites where the total points equal or exceed 160, consider alternative actions, as appropriate, that could reduce adverse impacts (e.g. Alternative Sites, Modifications or Mitigation).

Part VII: In computing the "Total Site Assessment Points" where a State or local site assessment is used and the total maximum number of points is other than 160, convert the site assessment points to a base of 160. Example: if the Site Assessment maximum is 200 points, and the alternative Site "A" is rated 180 points:

 $\frac{\text{Total points assigned Site A}}{\text{Maximum points possible}} = \frac{180}{200} \text{ X } 160 = 144 \text{ points for Site A}$

For assistance in completing this form or FPPA process, contact the local NRCS Field Office or USDA Service Center.

NRCS employees, consult the FPPA Manual and/or policy for additional instructions to complete the AD-1006 form.

From: Bock, John

Sent: Monday, August 9, 2021 10:44 AM

To: Holsonback, Emory - NRCS, Laurens, SC <emory.holsonback@usda.gov>

Cc: Ryan, Kristine - NRCS, Columbia, SC <kristine.ryan@usda.gov>; Fox, Sandy <SFox@lex-co.com>

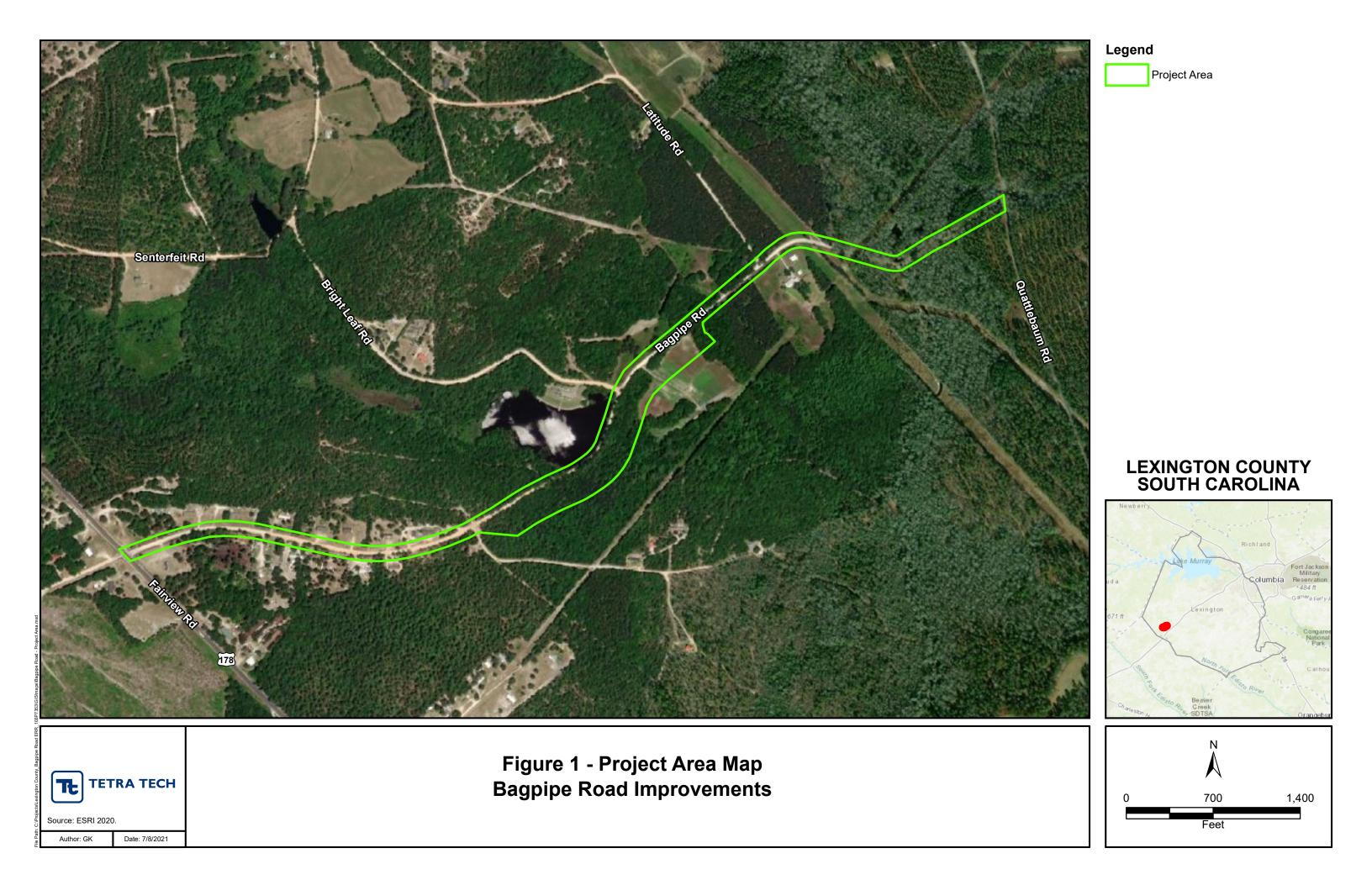
Subject: RE: Bagpipe Road Improvements - Lexington County, SC

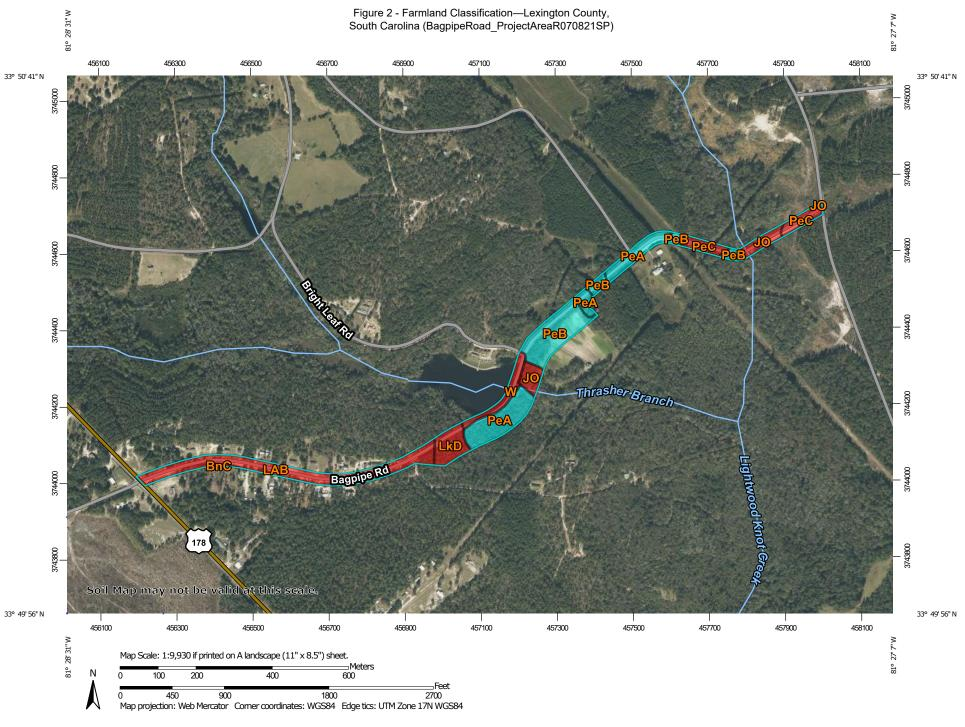
Emory, the project area for this project has changed, so please find attached the revised NRCS-CPA-106 form and materials and the new shapefiles. Please let me know if you need any other information or have any questions. Thanks.

(Rev. 1-91)

FARMLAND CONVERSION IMPACT RATING FOR CORRIDOR TYPE PROJECTS

PART I (To be completed by Fed	leral Agency)		3. Date 8/9/2	of Land Evaluation	Request		4. Sheet 1 c	of
1. Name of Project CDBG-DR Bag	gpipe Road Impro	vements	5. Federal Agency Involved US Department of Housing and Urban Dev					
2. Type of Project	d unpaved ROW		6. Coun	ity and State Lex			South Carolin	
PART II (To be completed by NR	•		1. Date	Request Received b	y NRCS	2. Person	Completing Form	1
Does the corridor contain prime, unio (If no, the FPPA does not apply - Do	•	•		YES NO]	4. Acres Ir	rigated Average	Farm Size
5. Major Crop(s)		•	•	nment Jurisdiction		7. Amount	of Farmland As D	efined in FPPA
		Acres:		%		Acres:		%
8. Name Of Land Evaluation System U	sed	9. Name of Loca	al Site Asse	essment System 10. Date Lai			and Evaluation Re	eturned by NRCS
PART III (To be completed by Fe	deral Agency)				1		egment Bagpipe Road	
				Corridor A	Corri	dor B	Corridor C	Corridor D
A. Total Acres To Be Converted Dire				22.77	_			
B. Total Acres To Be Converted India C. Total Acres In Corridor	rectly, Or To Receive s	Services		0.00 22.77	 			
PART IV (To be completed by N	RCS) I and Evaluati	ion Information	,	22.77				
A. Total Acres Prime And Unique Fa		- Intermediation						
B. Total Acres Statewide And Local								
C. Percentage Of Farmland in Cour		t To Be Converte	d					
D. Percentage Of Farmland in Govt.								
PART V (To be completed by NRCS								
value of Farmland to Be Serviced of								
PART VI (To be completed by Fed Assessment Criteria (These criteria			Maximum Points					
1. Area in Nonurban Use			15	15		i		
2. Perimeter in Nonurban Use			10	7				
Percent Of Corridor Being Far	med		20	0				
Protection Provided By State A	And Local Government	t	20	0				
5. Size of Present Farm Unit Cor	mpared To Average		10	0				
6. Creation Of Nonfarmable Farm	nland		25	25				
7. Availablility Of Farm Support S	Services		5	5				
8. On-Farm Investments			20	0				
9. Effects Of Conversion On Far			25	0	-			
10. Compatibility With Existing Ac			10	0				
TOTAL CORRIDOR ASSESSME			160	52	0		0	0
PART VII (To be completed by Fe								<u> </u>
Relative Value Of Farmland (From	Part V)		100	0	0		0	0
Total Corridor Assessment (From I assessment)	Part VI above or a loca	al site	160	52	0		0	0
TOTAL POINTS (Total of above	,		260	52	0		0	0
Corridor Selected:	Total Acres of Farm Converted by Proje		3. Date Of	Selection:	4. Was	A Local Site	Assessment Use	ed?
Corridor A	10.0		8/9/21			YES	NO 🗸	
5. Reason For Selection:								
The proposed corridor is the flooding and erosion issues								
Signature of Person Completing this	Part:					DATE		
NOTE: Complete a form for ea	ach segment with i	more than one	Alternat	te Corridor				





MAP LEGEND								
Area of Interest (AOI) Area of Interest (AOI) Soils Soil Rating Polygons Not prime farmland All areas are prime farmland Prime farmland if drained Prime farmland if protected from flooding or not frequently flooded during the growing season Prime farmland if irrigated Prime farmland if drained and either protected from flooding or not frequently flooded during the growing season Prime farmland if irrigated and drained Prime farmland if irrigated and drained Prime farmland if irrigated and either protected from flooding or not frequently flooded during the growing season	Prime farmland if subsoiled, completely removing the root inhibiting soil layer Prime farmland if irrigated and the product of I (soil erodibility) x C (climate factor) does not exceed 60 Prime farmland if irrigated and reclaimed of excess salts and sodium Farmland of statewide importance Farmland of statewide importance, if drained Farmland of statewide importance, if protected from flooding or not frequently flooded during the growing season Farmland of statewide importance, if irrigated	Farmland of statewide importance, if drained and either protected from flooding or not frequently flooded during the growing season Farmland of statewide importance, if irrigated and drained Farmland of statewide importance, if irrigated and either protected from flooding or not frequently flooded during the growing season Farmland of statewide importance, if subsoiled, completely removing the root inhibiting soil layer Farmland of statewide importance, if irrigated and the product of I (soil erodibility) x C (climate factor) does not exceed 60	Farmland of statewide importance, if irrigated and reclaimed of excess salts and sodium Farmland of statewide importance, if drained or either protected from flooding or not frequently flooded during the growing season Farmland of statewide importance, if warm enough, and either drained or either protected from flooding or not frequently flooded during the growing season Farmland of statewide importance, if warm enough Farmland of statewide importance, if warm enough Farmland of statewide importance, if thawed Farmland of local importance Farmland of local importance, if irrigated Farmland of local importance, if irrigated Farmland of local importance, if irrigated and drained Farmland of local importance, if irrigated and either protected from flooding or not frequently flooded during the growing season Farmland of local importance if irrigated and either protected from flooding or not frequently flooded during the growing season Farmland of local importance if irrigated and either protected from flooding or not frequently flooded during the growing season					

Farmland Classification—Lexington County, South Carolina (BagpipeRoad_ProjectAreaR070821SP)

,***	Prime farmland if subsoiled, completely removing the root	~	Farmland of statewide importance, if drained and either protected from	***	Farmland of statewide importance, if irrigated and reclaimed of excess	~*	Farmland of unique importance Not rated or not available		Prime farmland if subsoiled, completely removing the root
~	inhibiting soil layer Prime farmland if irrigated and the product of I (soil erodibility) x C (climate factor) does not exceed 60	~	flooding or not frequently flooded during the growing season Farmland of statewide importance, if irrigated and drained	**	salts and sodium Farmland of statewide importance, if drained or either protected from flooding or not frequently flooded during the	Soil Rat	ting Points Not prime farmland All areas are prime farmland	•	inhibiting soil layer Prime farmland if irrigated and the product of I (soil erodibility) x C (climate factor) does not exceed 60
~	Prime farmland if irrigated and reclaimed of excess salts and sodium	~	Farmland of statewide importance, if irrigated and either protected from flooding or not frequently	~	growing season Farmland of statewide importance, if warm enough, and either		Prime farmland if drained Prime farmland if protected from flooding or		Prime farmland if irrigated and reclaimed of excess salts and sodium
~	Farmland of statewide importance Farmland of statewide		flooded during the growing season		drained or either protected from flooding or not frequently flooded		not frequently flooded during the growing season		Farmland of statewide importance
	importance, if drained Farmland of statewide	,	Farmland of statewide importance, if subsoiled,		during the growing season		Prime farmland if irrigated		Farmland of statewide importance, if drained
	importance, if protected from flooding or not frequently flooded during the growing season	***	completely removing the root inhibiting soil layer Farmland of statewide importance, if irrigated and the product of I (soil	~	Farmland of statewide importance, if warm enough	•	Prime farmland if drained and either protected from flooding or not frequently flooded during the	•	Farmland of statewide importance, if protected from flooding or not frequently flooded during
~	Farmland of statewide importance, if irrigated		erodibility) x C (climate factor) does not exceed 60	~	importance, if thawed Farmland of local importance		growing season Prime farmland if irrigated and drained	•	the growing season Farmland of statewide importance, if irrigated
				~	Farmland of local importance, if irrigated	•	Prime farmland if irrigated and either protected from flooding or not frequently flooded during the growing season		

Farmland Classification—Lexington County, South Carolina (BagpipeRoad ProjectAreaR070821SP)

- Farmland of statewide importance, if drained and either protected from flooding or not frequently flooded during the growing season
 - Farmland of statewide importance, if irrigated and drained
- Farmland of statewide importance, if irrigated and either protected from flooding or not frequently flooded during the growing season
- Farmland of statewide importance, if subsoiled, completely removing the root inhibiting soil layer
- Farmland of statewide importance, if irrigated and the product of I (soil erodibility) x C (climate factor) does not exceed 60

- Farmland of statewide importance, if irrigated and reclaimed of excess salts and sodium
- Farmland of statewide importance, if drained or either protected from flooding or not frequently flooded during the growing season
- Farmland of statewide importance, if warm enough, and either drained or either protected from flooding or not frequently flooded during the growing season
- Farmland of statewide importance, if warm enough
- Farmland of statewide importance, if thawed
- Farmland of local importance
- Farmland of local importance, if irrigated

- Farmland of unique importance
- Not rated or not available

Water Features

Streams and Canals

Transportation

Rails

Interstate Highways

~ (

US Routes

~

Major Roads Local Roads

Background

Aerial Photography

The soil surveys that comprise your AOI were mapped at 1:20,000.

Warning: Soil Map may not be valid at this scale.

Enlargement of maps beyond the scale of mapping can cause misunderstanding of the detail of mapping and accuracy of soil line placement. The maps do not show the small areas of contrasting soils that could have been shown at a more detailed scale.

Please rely on the bar scale on each map sheet for map measurements.

Source of Map: Natural Resources Conservation Service Web Soil Survey URL:

Coordinate System: Web Mercator (EPSG:3857)

Maps from the Web Soil Survey are based on the Web Mercator projection, which preserves direction and shape but distorts distance and area. A projection that preserves area, such as the Albers equal-area conic projection, should be used if more accurate calculations of distance or area are required.

This product is generated from the USDA-NRCS certified data as of the version date(s) listed below.

Soil Survey Area: Lexington County, South Carolina Survey Area Data: Version 19, Jun 3, 2020

Soil map units are labeled (as space allows) for map scales 1:50,000 or larger.

Date(s) aerial images were photographed: Nov 1, 2019—Nov 3, 2019

The orthophoto or other base map on which the soil lines were compiled and digitized probably differs from the background imagery displayed on these maps. As a result, some minor shifting of map unit boundaries may be evident.

Farmland Classification

Map unit symbol	Map unit name	Rating	Acres in AOI	Percent of AOI
BnC	Blaney sand, 2 to 10 percent slopes	Not prime farmland	0.1	0.2%
JO	Johnston soils	Not prime farmland	1.8	8.1%
LAB	Lakeland soils, undulating	Not prime farmland	6.2	27.4%
LkD	Lakeland sand, 6 to 15 percent slopes	Not prime farmland	1.7	7.5%
PeA	Pelion loamy sand, 0 to 2 percent slopes	Farmland of statewide importance	5.2	22.7%
РеВ	Pelion loamy sand, 2 to 6 percent slopes	Farmland of statewide importance	4.8	21.1%
PeC	Pelion loamy sand, 6 to 10 percent slopes	Not prime farmland	1.7	7.5%
W	Water	Not prime farmland	1.2	5.4%
Totals for Area of Inter	est		22.8	100.0%

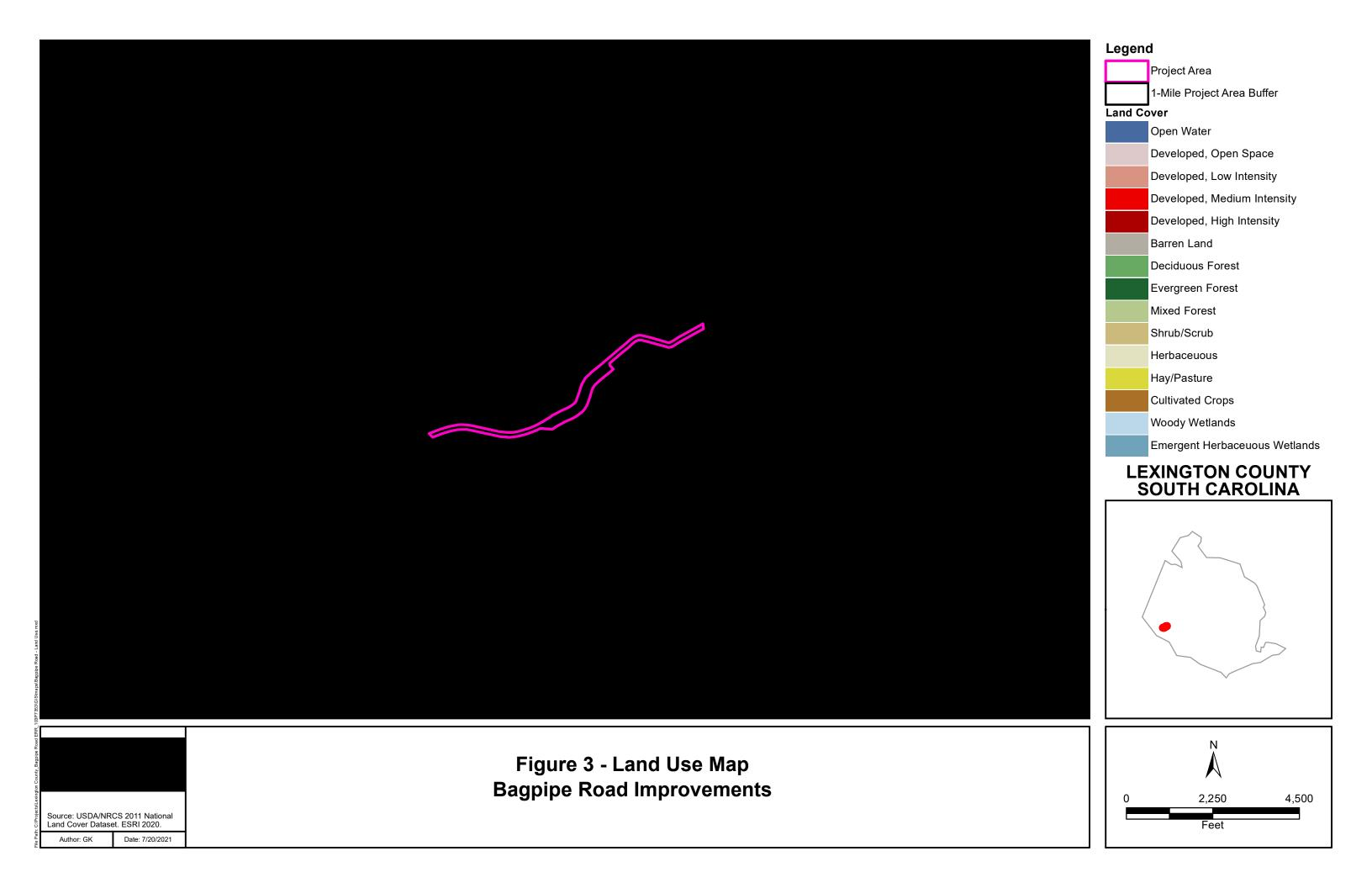
Description

Farmland classification identifies map units as prime farmland, farmland of statewide importance, farmland of local importance, or unique farmland. It identifies the location and extent of the soils that are best suited to food, feed, fiber, forage, and oilseed crops. NRCS policy and procedures on prime and unique farmlands are published in the "Federal Register," Vol. 43, No. 21, January 31, 1978.

Rating Options

Aggregation Method: No Aggregation Necessary

Tie-break Rule: Lower



Land Use Along the Perimeter of the CDBG-DR Bagpipe Road Improvements

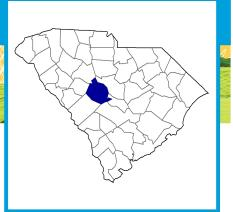
gridcode	LAND_COVER	Length Feet	Length Mil	е	
	2 Developed, Open Space	4548.9	36463120 0.8	36154099680	
	3 Developed, Low Intensi	ty 472.8	307682232 0.0	08954690951	
	Tota	l Developed	5021.74	0.95	29.30 Percent Developed
	1 Open Water	505.6	647898135 0.0	09576664737	
	7 Deciduous Forest	2310.9	987498080 0.4	13768702615	
	8 Evergreen Forest	808.9	38301338 0.1	L5320801162	
	9 Mixed Forest	9.7	45770063 0.0	00184578978	
	10 Shrub/Scrub	244.7	76044900 0.0	04635909941	
	11 Herbaceuous	5311.1	.56408890 1.0	00590083502	
	13 Cultivated Crops	1550.5	557851300 0.2	29366625972	
	14 Woody Wetlands	1377.8	336721250 0.2	26095392448	
	Total U	Indeveloped	12119.65	2.30	70.70 Percent Undeveloped

Land Use within One Mile of the CDBG-DR Bagpipe Road Improvements

gridcode	LAND_COVER	Acres	
	2 Developed, Open Space	182.40989653500	
	3 Developed, Low Intensity	52.36215644120	
	4 Developed, Medium Intensity	10.60727155960	
	5 Developed, High Intensity	1.36120028724	
	Total Developed	l 246.74	6.71 Percent Developed
	1 Open Water	43.54013608430	
	•		
	6 Barren Land	3.55064773198	
	7 Deciduous Forest	646.60359807600	
	8 Evergreen Forest	1012.74896702000	
	9 Mixed Forest	151.78805270900	
-	10 Shrub/Scrub	112.04296063100	
-	11 Herbaceuous	712.07740907100	
=	12 Hay/Pasture	114.68066728900	
-	13 Cultivated Crops	196.20959333600	
:	14 Woody Wetlands	422.66042266100	
:	15 Emergent Herbaceuous Wetlands	16.92191971810	
	Total Undeveloped	3432.82	93.29 Percent Undeveloped



Lexington County South Carolina



Total and Per Farm Overview, 2017 and change since 2012

	2017	% change since 2012
Number of farms	1,137	+12
Land in farms (acres)	102,585	-5
Average size of farm (acres)	90	-15
Total	(\$)	
Market value of products sold	222,183,000	+35
Government payments	600,000	-9
Farm-related income	3,996,000	(D)
Total farm production expenses	165,011,000	-25
Net cash farm income	61,767,000	+256
Per farm average	(\$)	
Market value of products sold	195,411	+20
Government payments		
(average per farm receiving)	5,659	+14
Farm-related income	12,973	(D)
Total farm production expenses	145,129	-33
Net cash farm income	54,324	+239

7	Percent of state agriculture
	cales

Share of Sales	by Type (%)
Crops	32
Livestock, poultry,	and products 68
Land in Farms	by Use (%) a
Cropland	47
Pastureland	14
Woodland	31
Other	8
Acres irrigated:	13,177
	13% of land in farms
Land Use Pract	tices (% of farms)
No till	5
Reduced till	4
Intensive till	13
Cover crop	7

Farms by Value of Sal	es		Farms by Size		
	Number	Percent of Total a		Number	Percent of Total a
Less than \$2,500	638	56	1 to 9 acres	220	19
\$2,500 to \$4,999	111	10	10 to 49 acres	502	44
\$5,000 to \$9,999	113	10	50 to 179 acres	294	26
\$10,000 to \$24,999	113	10	180 to 499 acres	93	8
\$25,000 to \$49,999	39	3	500 to 999 acres	18	2
\$50,000 to \$99,999	24	2	1,000 + acres	10	1
\$100,000 or more	99	9			

E CENSUS OF County Profile

Market Value of Agricultural Products Sold

		Rank	Counties	Rank	Counties
	Sales	in	Producing	in	Producing
	(\$1,000)	State ^b	Item	U.S. b	Item
Total	222,183	1	46	436	3,077
Crops	72,143	2	46	813	3,073
Grains, oilseeds, dry beans, dry peas	5,497	16	46	1,612	2,916
Tobacco	(D)	13	13	(D)	323
Cotton and cottonseed	1,037	22	31	433	647
Vegetables, melons, potatoes, sweet potatoes	(D)	1	46	57	2,821
Fruits, tree nuts, berries	(D)	(D)	45	(D)	2,748
Nursery, greenhouse, floriculture, sod	6,435	9	41	334	2,601
Cultivated Christmas trees, short rotation					
woody crops	160	1	31	202	1,384
Other crops and hay	3,485	17	46	742	3,040
Livestock, poultry, and products	150,040	2	46	303	3,073
Poultry and eggs	146,094	2	45	82	3,007
Cattle and calves	2,606	13	46	2,041	3,055
Milk from cows	(D)	17	26	(D)	1,892
Hogs and pigs	197	12	44	753	2,856
Sheep, goats, wool, mohair, milk	213	4	46	750	2,984
Horses, ponies, mules, burros, donkeys	342	8	46	634	2,970
Aquaculture	(D)	12	22	(D)	1,251
Other animals and animal products	(D)	(D)	45	(D)	2,878

Total Producers ^c	1,755	Percent of farm	s that:	Top Crops in Acres d	
Sex Male Female	1,120 635	Have internet access	80	Forage (hay/haylage), all Vegetables harvested, all Corn for grain Soybeans for beans	13,350 8,397 6,784 2,898
Age <35 35 – 64 65 and older	125 1,031 599	Farm organically	1	Collards	(D)
Race American Indian/Alaska Native Asian Black or African American Native Hawaiian/Pacific Islander White More than one race	23 - 28 - 1,704 -	Sell directly to consumers Hire farm labor	4 14	Livestock Inventory (Dec 31, 2017) Broilers and other meat-type chickens 8,7 Cattle and calves Goats Hogs and pigs Horses and ponies	130,325 8,692 2,348 895 2,175
Other characteristics Hispanic, Latino, Spanish origin With military service New and beginning farmers	15 233 410	Are family farms	98	Layers	79,777 289,180 563 32

See 2017 Census of Agriculture, U.S. Summary and State Data, for complete footnotes, explanations, definitions, commodity descriptions, and methodology.

^a May not add to 100% due to rounding. ^b Among counties whose rank can be displayed. ^c Data collected for a maximum of four producers per farm.

d Crop commodity names may be shortened; see full names at www.nass.usda.gov/go/cropnames.pdf. e Position below the line does not indicate rank.

⁽D) Withheld to avoid disclosing data for individual operations. (NA) Not available. (Z) Less than half of the unit shown. (-) Represents zero.

(Rev. 1-91)

FARMLAND CONVERSION IMPACT RATING FOR CORRIDOR TYPE PROJECTS

			3. Date of Land Evaluation Request						
1. Name of Project CDBG-DR Bag	pipe Road Impro	vements		5. Federal Agency Involved US Department of Housing and Urban Dev					
2. Type of Project Paved road and			6. Cour	ty and State Lex			South Carolin		
PART II (To be completed by NRC				Request Received by		2. Perso	on Completing Form		
				7/21		Emory Holsonback 4. Acres Irrigated Average Farm Size			
Does the corridor contain prime, uniq (If no, the FPPA does not apply - Do	•			YES 🗸 NO 🗌		13,177 90			
5. Major Crop(s)		6. Farmable Land	in Gover	nment Jurisdiction			nt of Farmland As D	efined in FPPA	
soybeans, corn, small grain	ns	Acres: 376	,645	% 86		Acres	_{s:} 167,485	% 38.1	
Name Of Land Evaluation System Used LESA Name of Local Site				ssment System		10. Date 3/18/2	Land Evaluation Re	eturned by NRCS	
PART III (To be completed by Fed	deral Agency)						Segment_Baggine Road		
A. Tatal Asses To Do Convented Direct	-41-			Corridor A	Corri	idor B	Corridor C	Corridor D	
A. Total Acres To Be Converted Direct B. Total Acres To Be Converted Indirect		'anilas		15.85 0.00	-				
C. Total Acres In Corridor	ectly, Of 10 Receive 3	ervices		15.85					
PART IV (To be completed by NR	DCS) I and Evaluati	an Information		10.00					
		on iniormation							
A. Total Acres Prime And Unique Far				0.0					
B. Total Acres Statewide And Local I				5.07					
C. Percentage Of Farmland in Count				0.003					
D. Percentage Of Farmland in Govt. J				86					
PART V (To be completed by NRCS) value of Farmland to Be Serviced or			Relauve	38					
PART VI (To be completed by Fede	1.4		laximum						
Assessment Criteria (These criteria			Points						
Area in Nonurban Use		7.7	15	15					
2. Perimeter in Nonurban Use			10	7					
Percent Of Corridor Being Farm	med		20	0					
4. Protection Provided By State A	and Local Government		20	0					
5. Size of Present Farm Unit Com	npared To Average		10	0					
6. Creation Of Nonfarmable Farm	land		25	25					
7. Availablility Of Farm Support S	ervices		5	5					
8. On-Farm Investments			20	0					
Effects Of Conversion On Farm			25	0					
10. Compatibility With Existing Age			10	0					
TOTAL CORRIDOR ASSESSME	NT POINTS		160	52	0		0	0	
PART VII (To be completed by Fed	deral Agency)								
Relative Value Of Farmland (From	Part V)		100	38	0		0	0	
Total Corridor Assessment (From P assessment)	art VI above or a local	site	160	52	0		0	0	
TOTAL POINTS (Total of above	2 lines)		260	90	0		0	0	
Corridor Selected:	Total Acres of Farm Converted by Proje		Date Of	Selection:	4. Was	A Local Si	I te Assessment Use	d?	
Corridor A	5.07	3.	/16/21			YES [NO ✓		
5. Reason For Selection:									
The proposed corridor is the flooding and erosion issues									
Signature of Person Completing this P	megad				4-1	5-2.			

NOTE: Complete a form for each segment with more than one Alternate Corridor



United States Department of Agriculture

Via E-Mail

March 18, 2021

Ms. Cindi Hennigan Administrative, Grants, & Title VI Manager County of Lexington 212 South Lake Drive, Suite 401 Lexington, SC 29072

RE: CDBG-DR Bagpipe Road Improvements

Dear Ms. Hennigan,

Attached is the NRCS-CPA-106 form for the proposed improvements to Bagpipe Road in Lexington County, SC. The proposed site includes 5.07 acres of statewide important farmlands. However, there is no significant impact to the prime and statewide important farmlands in the county since only 0.003% will be converted by the proposed project.

For future reference, NRCS policy and procedures on prime and unique farmlands are published in the Code of Federal Regulations 7CFR657. The website is: <a href="http://www.ecfr.gov/cgi-bin/text-idx?c=ecfr&SID=07cf5cbc54c9da351b70d8f1e433c69e&rgn=div5&view=text&node=7:6.1.3.6.27&idno=7.6.1.27&idno=7.6.1.27&idno=7.6.1.27&idno=7.6.1.27&

Please let me know if you have any questions.

Sincerely,

Emory Holsonback

Area Resource Soil Scientist

cc: John Bock

Attachment: NRCS-CPA-106

Natural Resources Conservation Service 104 Ashley Lane Laurens, South Carolina 29360 (864) 984-6921, ext. 102 Fax: (855) 602-5194 Helping People Help the Land

An Equal Opportunity Provider and Employer



(Rev. 1-91)

FARMLAND CONVERSION IMPACT RATING FOR CORRIDOR TYPE PROJECTS

PART I (To be completed by Federal Agency)		3. Date of Land Evaluation Request				4. Sheet 1 of		
1. Name of Project		5. Feder	al Agency Involved					
2. Type of Project		6. Coun	ty and State					
PART II (To be completed by NRCS)		1. Date F	Request Received by	NRCS	2. Persor	n Completing Form		
Does the corridor contain prime, unique statewide or local in (If no, the FPPA does not apply - Do not complete additional	•	YES NO NO NO			4. Acres	4. Acres Irrigated Average Farm Size		
5. Major Crop(s)	6. Farmable Land		ment Jurisdiction		7. Amoun	t of Farmland As D	efined in FPPA	
	Acres:		%		Acres	:	%	
8. Name Of Land Evaluation System Used	9. Name of Local S	Site Asses	ssment System		10. Date l	_and Evaluation R€	eturned by NRCS	
PART III (To be completed by Federal Agency)	•		Alternativ					
			Corridor A	Corr	idor B	Corridor C	Corridor D	
A. Total Acres To Be Converted Directly								
B. Total Acres To Be Converted Indirectly, Or To Receive	Services							
C. Total Acres In Corridor	ian Infarmatian							
PART IV (To be completed by NRCS) Land Evaluation	ion information							
A. Total Acres Prime And Unique Farmland								
B. Total Acres Statewide And Local Important Farmland	4 T- D- O							
C. Percentage Of Farmland in County Or Local Govt. Uni D. Percentage Of Farmland in Govt. Jurisdiction With Same		a Value						
		_						
PART V (To be completed by NRCS) Land Evaluation Info value of Farmland to Be Serviced or Converted (Scale of		keiative						
PART VI (To be completed by Federal Agency) Corrido		aximum						
Assessment Criteria (These criteria are explained in 7		Points						
1. Area in Nonurban Use		15						
2. Perimeter in Nonurban Use		10						
Percent Of Corridor Being Farmed		20						
4. Protection Provided By State And Local Governmen	t	20						
5. Size of Present Farm Unit Compared To Average		10						
6. Creation Of Nonfarmable Farmland		25						
7. Availablility Of Farm Support Services		5						
8. On-Farm Investments		20						
Effects Of Conversion On Farm Support Services		25					<u> </u>	
10. Compatibility With Existing Agricultural Use		10						
TOTAL CORRIDOR ASSESSMENT POINTS		160						
PART VII (To be completed by Federal Agency)								
Relative Value Of Farmland (From Part V)		100						
Total Corridor Assessment (From Part VI above or a local assessment)	al site	160						
TOTAL POINTS (Total of above 2 lines)		260						
Corridor Selected: Converted by Proj	1 -	Date Of S	Selection:	4. Was	A Local Sit	e Assessment Use	d?	
					YES	NO 🗌		
5. Reason For Selection:				1				
Circulture of Dances Consoliding this D								
Signature of Person Completing this Part:					DATE			
NOTE: Complete a form for each segment with	more than one A	\ltornat	o Corridor					

CORRIDOR - TYPE SITE ASSESSMENT CRITERIA

The following criteria are to be used for projects that have a linear or corridor - type site configuration connecting two distant points, and crossing several different tracts of land. These include utility lines, highways, railroads, stream improvements, and flood control systems. Federal agencies are to assess the suitability of each corridor - type site or design alternative for protection as farmland along with the land evaluation information.

How much land is in nonurban use within a radius of 1.0 mile from where the project is intended? More than 90 percent - 15 points 90 to 20 percent - 14 to 1 point(s) Less than 20 percent - 0 points

How much of the perimeter of the site borders on land in nonurban use? More than 90 percent - 10 points 90 to 20 percent - 9 to 1 point(s) Less than 20 percent - 0 points

How much of the site has been farmed (managed for a scheduled harvest or timber activity) more than five of the last 10 years?

More than 90 percent - 20 points 90 to 20 percent - 19 to 1 point(s) Less than 20 percent - 0 points

Is the site subject to state or unit of local government policies or programs to protect farmland or covered by private programs to protect farmland?

Site is protected - 20 points Site is not protected - 0 points

Is the farm unit(s) containing the site (before the project) as large as the average - size farming unit in the County? (Average farm sizes in each county are available from the NRCS field offices in each state. Data are from the latest available Census of Agriculture, Acreage or Farm Units in Operation with \$1,000 or more in sales.) As large or larger - 10 points

Below average - deduct 1 point for each 5 percent below the average, down to 0 points if 50 percent or more below average - 9 to 0 points

If the site is chosen for the project, how much of the remaining land on the farm will become non-farmable because of interference with land patterns?

Acreage equal to more than 25 percent of acres directly converted by the project - 25 points

Acreage equal to between 25 and 5 percent of the acres directly converted by the project - 1 to 24 point(s)

Acreage equal to less than 5 percent of the acres directly converted by the project - 0 points

Does the site have available adequate supply of farm support services and markets, i.e., farm suppliers, equipment dealers, processing and storage facilities and farmer's markets?

All required services are available - 5 points

Some required services are available - 4 to 1 point(s)

No required services are available - 0 points

Does the site have substantial and well-maintained on-farm investments such as barns, other storage building, fruit trees and vines, field terraces, drainage, irrigation, waterways, or other soil and water conservation measures? High amount of on-farm investment - 20 points

Moderate amount of on-farm investment - 19 to 1 point(s)

No on-farm investment - 0 points

Would the project at this site, by converting farmland to nonagricultural use, reduce the demand for farm support services so as to jeopardize the continued existence of these support services and thus, the viability of the farms remaining in the area? Substantial reduction in demand for support services if the site is converted - 25 points Some reduction in demand for support services if the site is converted - 1 to 24 point(s) No significant reduction in demand for support services if the site is converted - 0 points

Is the kind and intensity of the proposed use of the site sufficiently incompatible with agriculture that it is likely to contribute to the eventual conversion of surrounding farmland to nonagricultural use? Proposed project is incompatible to existing agricultural use of surrounding farmland - 10 points

Proposed project is tolerable to existing agricultural use of surrounding farmland - 9 to 1 point(s)

Proposed project is fully compatible with existing agricultural use of surrounding farmland - 0 points



County of Lexington

212 South Lake Drive, Ste. 401, Lexington SC 29072 Phone: (803)785-8121 Fax: (803)785-8188

DISASTER RECOVERY PROGRAM

March 16, 2021

Angel Smith
Acting District Conservationist for Lexington County
USDA-NRCS
1126 Little Street
Camden, SC 29020

Re:

U.S. Department of Agriculture Farmland Conversion Impact Rating for CDBG-DR Bagpipe Road

Improvements

Dear Ms. Smith:

This package has been compiled by Lexington County, South Carolina, for purposes of conducting consultation pursuant to the Farmland Protection Policy Act (FPPA). Lexington County has determined that portions of the proposed action are located on prime farmland soils and soils that are considered farmland of statewide importance. The proposed action would regrade, pave, and improve stormwater drainage for approximately 1.3 miles of Bagpipe Road between Quattlebaum Road and Fairview Road (SH 178) (see Figure 1). The construction activities would include clearing vegetation, grubbing, utility relocation, fine grading, and surfacing approximately 1.3 miles of roadway using aggregate base course and asphalt. The project would disturb approximately 2.47 acres of prime farmland soils and 2.60 acres of farmland of statewide importance, for a total of 5.07 acres of potentially protected soils within a corridor covering approximately 15.85 acres (see Figure 2).

The purpose of this letter is to provide the Natural Resources Conservation Service (NRCS) notice of the proposed project and to document FPPA compliance. Please find attached the Form NRCS-CPA-106 for your review and use.

If you have questions or require additional information regarding this request, please contact me via e-mail at chennigan@lex-co.com. Thank you for your time and consideration.

Sincerely,

Cindi Hennigan

Administrative, Grants & Title VI Manager

Attachments

Form NRCS-CPA-106

Maps

National Land Cover Database Land Use Data USDA 2017 Census of Agriculture County Profile

(Rev. 1-91)

FARMLAND CONVERSION IMPACT RATING FOR CORRIDOR TYPE PROJECTS

PART I (To be completed by Fed		Date of Land Evaluation Request Sheet 1 of							
1. Name of Project			5. Federal Agency Involved						
2. Type of Project			6. Coun	ty and State					
PART II (To be completed by NR	CS)		1. Date I	Request Received by	NRCS	2. Person	n Completing Form		
3. Does the corridor contain prime, unio	•	•	YES NO NO			4. Acres	I. Acres Irrigated Average Farm Size		
5. Major Crop(s)		6. Farmable Land	d in Gover	nment Jurisdiction		7. Amoun	t of Farmland As De	efined in FPPA	
Acres:				%		Acres	:	%	
8. Name Of Land Evaluation System U	sed	9. Name of Local	Site Asse	ssment System		10. Date I	_and Evaluation Re	turned by NRCS	
PART III (To be completed by Fe	deral Agency)			Alternati Corridor A		dor For S	egment	Corridor D	
A. Total Acres To Be Converted Dire	ctly			COTTUOLA	0011	Idoi B	Corridor C	COTTUOLD	
B. Total Acres To Be Converted India	rectly, Or To Receive S	Services							
C. Total Acres In Corridor									
PART IV (To be completed by N	RCS) Land Evaluati	on Information							
A. Total Acres Prime And Unique Fa	armland								
B. Total Acres Statewide And Local	Important Farmland								
C. Percentage Of Farmland in Cour	nty Or Local Govt. Unit	To Be Converted	l						
D. Percentage Of Farmland in Govt.	Jurisdiction With Same	Or Higher Relativ	/e Value						
PART V (To be completed by NRCS	,		Relative						
value of Farmland to Be Serviced of									
PART VI (To be completed by Fed Assessment Criteria (These criteria	,		laximum Points						
1. Area in Nonurban Use			15						
2. Perimeter in Nonurban Use			10						
Percent Of Corridor Being Far	med		20						
Protection Provided By State A			20						
5. Size of Present Farm Unit Cor	mpared To Average		10						
6. Creation Of Nonfarmable Farm	nland		25						
7. Availablility Of Farm Support S	Services		5						
8. On-Farm Investments			20						
9. Effects Of Conversion On Far	m Support Services		25						
10. Compatibility With Existing Ag	gricultural Use		10						
TOTAL CORRIDOR ASSESSME	ENT POINTS		160						
PART VII (To be completed by Fe	deral Agency)								
Relative Value Of Farmland (From	Part V)		100						
Total Corridor Assessment (From I assessment)	Part VI above or a loca	site	160						
TOTAL POINTS (Total of above	2 lines)		260						
Corridor Selected:	2. Total Acres of Farm	lands to be 3	. Date Of S	Selection:	4. Was	A Local Sit	e Assessment Use	d?	
	Converted by Proje	1 *	. 2 410 01		1. 1140	71 <u>200</u> 01 011	o / tooodomone odo	u .	
						YES [NO 🗌		
5. Reason For Selection:									
Signature of Person Completing this	Part:					DATE			
NOTE: Complete a form for ea	ach segment with r	nore than one	Alternat	e Corridor					

CORRIDOR - TYPE SITE ASSESSMENT CRITERIA

The following criteria are to be used for projects that have a linear or corridor - type site configuration connecting two distant points, and crossing several different tracts of land. These include utility lines, highways, railroads, stream improvements, and flood control systems. Federal agencies are to assess the suitability of each corridor - type site or design alternative for protection as farmland along with the land evaluation information.

(1) How much land is in nonurban use within a radius of 1.0 mile from where the project is intended?
 More than 90 percent - 15 points
 90 to 20 percent - 14 to 1 point(s)
 Less than 20 percent - 0 points

(2) How much of the perimeter of the site borders on land in nonurban use? More than 90 percent - 10 points 90 to 20 percent - 9 to 1 point(s) Less than 20 percent - 0 points

(3) How much of the site has been farmed (managed for a scheduled harvest or timber activity) more than five of the last 10 years?

More than 90 percent - 20 points 90 to 20 percent - 19 to 1 point(s) Less than 20 percent - 0 points

(4) Is the site subject to state or unit of local government policies or programs to protect farmland or covered by private programs to protect farmland?

Site is protected - 20 points Site is not protected - 0 points

(5) Is the farm unit(s) containing the site (before the project) as large as the average - size farming unit in the County? (Average farm sizes in each county are available from the NRCS field offices in each state. Data are from the latest available Census of Agriculture, Acreage or Farm Units in Operation with \$1,000 or more in sales.)
As large or larger - 10 points

Below average - deduct 1 point for each 5 percent below the average, down to 0 points if 50 percent or more below average - 9 to 0 points

(6) If the site is chosen for the project, how much of the remaining land on the farm will become non-farmable because of interference with land patterns?

Acreage equal to more than 25 percent of acres directly converted by the project - 25 points

Acreage equal to between 25 and 5 percent of the acres directly converted by the project - 1 to 24 point(s)

Acreage equal to less than 5 percent of the acres directly converted by the project - 0 points

(7) Does the site have available adequate supply of farm support services and markets, i.e., farm suppliers, equipment dealers, processing and storage facilities and farmer's markets?

All required services are available - 5 points

Some required services are available - 4 to 1 point(s)

No required services are available - 0 points

(8) Does the site have substantial and well-maintained on-farm investments such as barns, other storage building, fruit trees and vines, field terraces, drainage, irrigation, waterways, or other soil and water conservation measures?

High amount of on-farm investment - 20 points

Moderate amount of on-farm investment - 19 to 1 point(s)

No on-farm investment - 0 points

(9) Would the project at this site, by converting farmland to nonagricultural use, reduce the demand for farm support services so as to jeopardize the continued existence of these support services and thus, the viability of the farms remaining in the area? Substantial reduction in demand for support services if the site is converted - 25 points Some reduction in demand for support services if the site is converted - 1 to 24 point(s)

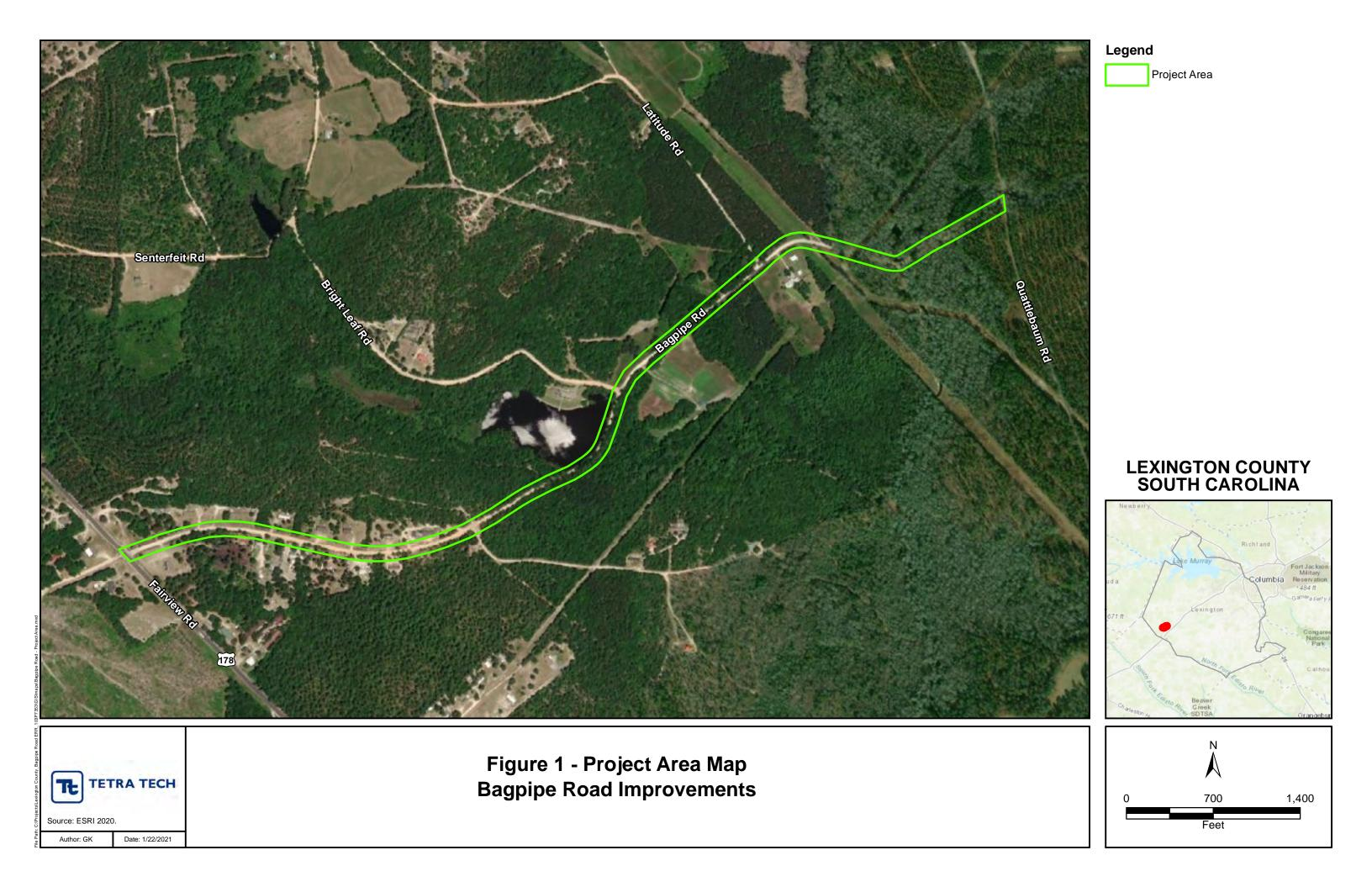
No significant reduction in demand for support services if the site is converted - 0 points

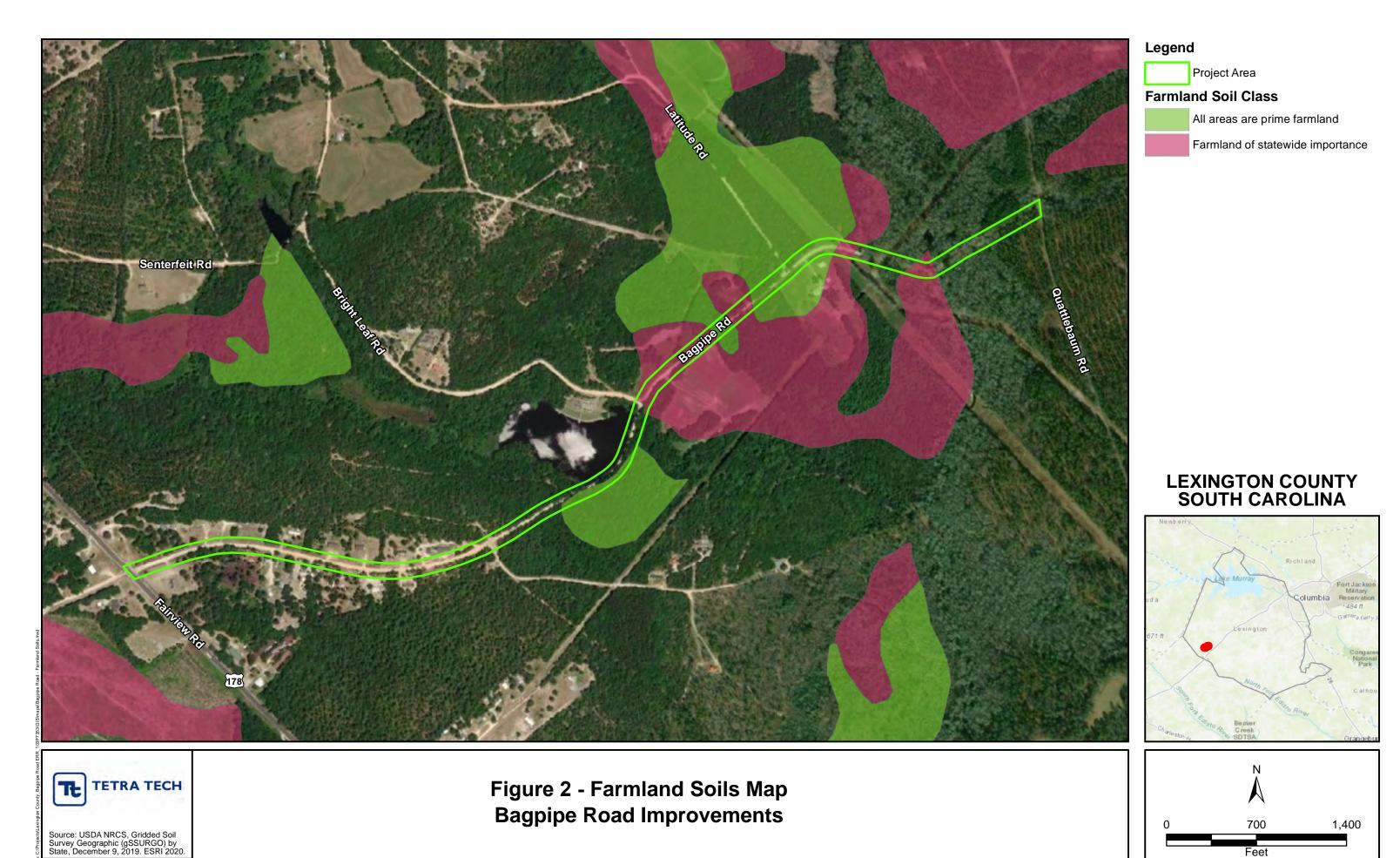
(10) Is the kind and intensity of the proposed use of the site sufficiently incompatible with agriculture that it is likely to contribute to the eventual conversion of surrounding farmland to nonagricultural use?

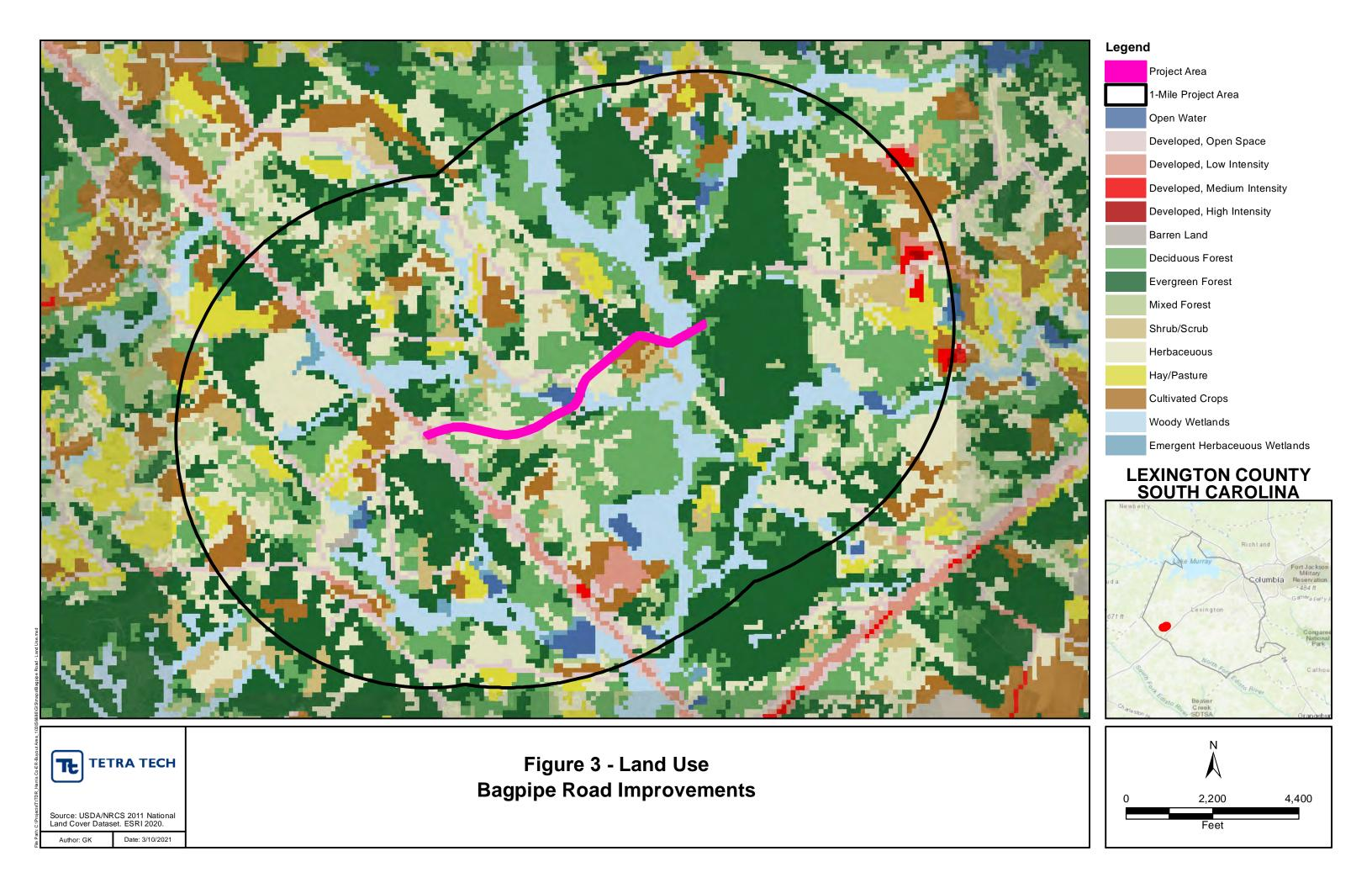
Proposed project is incompatible to existing agricultural use of surrounding farmland - 10 points

Proposed project is tolerable to existing agricultural use of surrounding farmland - 9 to 1 point(s)

Proposed project is fully compatible with existing agricultural use of surrounding farmland - 0 points







	YPE L F ADD IN L	T ADD IN R	F ADD IN R T	ADD IN POSTAL	L POSTAL	R FCC ACC SHIELD HWY NU	UM SPEED ONE WAY TOLL	F ZLEV T ZLEV FT DIR	TF DIR ROADCLASS PLACENAM	E PLACENAM	E1 STATE L	STATE R	STATE COUNTR	Y RENDERCL SHIEL	CL SHIELD LBL	ROAD CL MSTIM	NEZONE length lengthMi BUFF DIST ORI	G FID acres FID	NLCD B Id grid	code LAND COVER	feet miles
31287467 346130109 Bagpipe Rd R	398	300	399	301 29006	29006	A40 5	25	0 0	4 Batesburg		SC -	SC _	South Carolina USA	4	0	1	31 8311.71138389000 1.57418776210 50.000000000000	0 15.84135144950	957 1287	3 Developed, Low Intensity	472.80814929800 0.08954699797
31287467 346130109 Bagpipe Rd R	398	300	399	301 29006	29006	A40 5	25	0 0	4 Batesburg	Batesburg	SC	SC	South Carolina USA	4	0	1	31 8311.71138389000 1.57418776210 50.000000000000	0 15.84135144950	616 942	2 Developed, Open Space	364.01575923200 0.06894237864
31287467 346130109 Bagpipe Rd R	398	300	399	301 29006	29006	A40 5	25	0 0	4 Batesburg		SC	SC	South Carolina USA	4	0	1	31 8311.71138389000 1.57418776210 50.00000000000	0 15.84135144950	637 963	2 Developed, Open Space	226.08164015900 0.04281849245
31287467 346130109 Bagpipe Rd R	398	300	399	301 29006	29006	A40 5	25	0 0	4 Batesburg	Batesburg	SC	SC	South Carolina USA	4	0	1	31 8311.71138389000 1.57418776210 50.000000000000	0 15.84135144950	638 964	2 Developed, Open Space	123.28507850300 0.02334944669
31287467 346130109 Bagpipe Rd R	398	300	399	301 29006	29006	A40 5	25	0 0	4 Batesburg		SC	SC	South Carolina USA	4	0	1	31 8311.71138389000 1.57418776210 50.00000000000	0 15.84135144950	639 965	2 Developed, Open Space	114.04925104000 0.02160023694
31287467 346130109 Bagpipe Rd R	398	300	399	301 29006	29006	A40 5	25	0 0	4 Batesburg	Batesburg	SC	SC	South Carolina USA	4	0	1	31 8311.71138389000 1.57418776210 50.000000000000	0 15.84135144950	649 975	2 Developed, Open Space	6.34341442189 0.00120140425
31287467 346130109 Bagpipe Rd R	398	300	399	301 29006	29006	A40 5	25	0 0	4 Batesburg		SC	SC	South Carolina USA	4	0	1	31 8311.71138389000 1.57418776210 50.000000000000	0 15.84135144950	652 978	2 Developed, Open Space	99.39926703810 0.01882561876
31287467 346130109 Bagpipe Rd R	398	300	399	301 29006	29006	A40 5	25	0 0	4 Batesburg	Batesburg	SC	SC	South Carolina USA	4	0	1	31 8311.71138389000 1.57418776210 50.000000000000	0 15.84135144950	686 1012	2 Developed, Open Space	400.38270156600 0.07583005711
31287467 346130109 Bagpipe Rd R	398	300	399	301 29006	29006	A40 5	25	0 0	4 Batesburg		SC	SC	South Carolina USA	4	0	1	31 8311.71138389000 1.57418776210 50.000000000000	0 15.84135144950	720 1046	2 Developed, Open Space	95.23933063090 0.01803775201
31287467 346130109 Bagpipe Rd R	398	300	399	301 29006	29006	A40 5	25	0 0	4 Batesburg	Batesburg	SC	SC	South Carolina USA	4	0	1	31 8311.71138389000 1.57418776210 50.000000000000	0 15.84135144950	789 1117	2 Developed, Open Space	595.00623078000 0.11269057401
31287467 346130109 Bagpipe Rd R	398	300	399	301 29006	29006	A40 5	25	0 0	4 Batesburg	Batesburg	SC	SC	South Carolina USA	4	0	1	31 8311.71138389000 1.57418776210 50.000000000000	0 15.84135144950	838 1167	2 Developed, Open Space	100.76883393000 0.01908500643
31287467 346130109 Bagpipe Rd R	398	300	399	301 29006	29006	A40 5	25	0 0	4 Batesburg	Batesburg	SC	SC	South Carolina USA	4	0	1	31 8311.71138389000 1.57418776210 50.000000000000	0 15.84135144950	865 1195	2 Developed, Open Space	28.97068591070 0.00548687233
31287467 346130109 Bagpipe Rd R	398	300	399	301 29006	29006	A40 5	25	0 0	4 Batesburg	Batesburg	SC	SC	South Carolina USA	4	0	1	31 8311.71138389000 1.57418776210 50.000000000000	0 15.84135144950	897 1227	2 Developed, Open Space	3.49346504635 0.00066164111
31287467 346130109 Bagpipe Rd R	300	300	399	301 29006	29006	A40 5	25	0 0	4 Batesburg	-	SC	SC	South Carolina USA	4	0	1	31 8311.71138389000 1.57418776210 50.00000000000	0 15.84135144950	909 1239	2 Developed, Open Space	800.99008218200 0.15170266708
31287467 346130109 Bagpipe Rd R	370	300	399	301 29006	29006	A40 5	25	0 0	4 Batesburg 4 Batesburg		SC	SC	South Carolina USA	4	0	1	31 8311.71138389000 1.57418776210 50.000000000000	0 15.84135144950	910 1240	2 Developed, Open Space	75.60819564560 0.01431973402
31287467 346130109 Bagpipe Rd R	398	300	399	301 29006	29006	A40 5	25	0 0	4 Batesburg 4 Batesburg	-		SC	South Carolina USA	4	0	1	31 8311.71138389000 1.57418776210 50.00000000000	0 15.84135144950	922 1252	2 Developed, Open Space	698.97691792000 0.13238199203
31287467 346130109 Bagpipe Rd R 31287467 346130109 Bagpipe Rd R	398	300	399	301 29006	29006	A40 5 A40 5	25	0 0	4 Batesburg 4 Batesburg		SC	SC	South Carolina USA	4	0	1	31 8311.71138389000 1.57418776210 50.000000000000	0 15.84135144950	939 1269		24.20570617850 0.00458441405
- · ·	398				29006	A40 5 A40 5	25	0 0			SC	SC	South Carolina USA	4	0	1	31 8311.71138389000 1.57418776210 50.000000000000			2 Developed, Open Space	24.20370617850 0.00438441405 555.43092280800 0.10519525053
of the second se	398	300 300	399 399	301 29006 301 29006	29006	A40 5 A40 5	25	0 0	4 Batesburg 4 Batesburg		SC	SC	South Carolina USA	4	0	1		0 15.84135144950 0 15.84135144950	941 1271 1090 1424	2 Developed, Open Space	403.36647177900 0.07639516511
31287467 346130109 Bagpipe Rd R	398	300	399	301 29000	29000	A40 5	25	0 0	4 Batesburg	Batesburg	SC	SC	South Carolina USA	4	U	1	31 8311.71138389000 1.57418776210 50.000000000000	0 15.84155144950	1090 1424	2 Developed, Open Space	
																				Total Developed	5188.42210406904 0.98265570153 30.72835 Percent Developed
31287467 346130109 Bagpipe Rd R	398	300	399	301 29006	29006	A40 5	25	0 0	4 Batesburg	Batesburg	SC	SC	South Carolina USA	4	0	1	31 8311.71138389000 1.57418776210 50.000000000000	0 15.84135144950	651 977	13 Cultivated Crops	123.28463290600 0.02334936229
31287467 346130109 Bagpipe Rd R	398	300	399	301 29006	29006	A40 5	25	0 0	4 Batesburg	Batesburg	SC	SC	South Carolina USA	4	0	1	31 8311.71138389000 1.57418776210 50.00000000000	0 15.84135144950	723 1049	13 Cultivated Crops	1427.27439329000 0.27031711994
31287467 346130109 Baggipe Rd R	398	300	399	301 29006	29006	A40 5	25	0 0	4 Batesburg	Batesburg	SC	SC	South Carolina USA	4	0	1	31 8311.71138389000 1.57418776210 50.000000000000	0 15.84135144950	667 993	7 Deciduous Forest	1132.08324519000 0.21440970553
31287467 346130109 Bagpipe Rd R	398	300	399	301 29006	29006	A40 5	25	0 0	4 Batesburg	Batesburg	SC	SC	South Carolina USA	4	0	1	31 8311.71138389000 1.57418776210 50.000000000000	0 15.84135144950	696 1022	7 Deciduous Forest	238.06917746800 0.04508885937
31287467 346130109 Bagpipe Rd R	398	300	399	301 29006	29006	A40 5	25	0 0	4 Batesburg	Batesburg	SC	SC	South Carolina USA	4	0	1	31 8311.71138389000 1.57418776210 50.00000000000	0 15.84135144950	848 1178	7 Deciduous Forest	129.63781287100 0.02455261607
31287467 346130109 Bagpipe Rd R	398	300	399	301 29006	29006	A40 5	25	0 0	4 Batesburg	Batesburg	SC	SC	South Carolina USA	4	0	1	31 8311.71138389000 1.57418776210 50.000000000000	0 15.84135144950	862 1192	7 Deciduous Forest	29.45699667830 0.00557897664
31287467 346130109 Bagpipe Rd R	398	300	399	301 29006	29006	A40 5	25	0 0	4 Batesburg	Batesburg	SC	SC	South Carolina USA	4	0	1	31 8311.71138389000 1.57418776210 50.00000000000	0 15.84135144950	898 1228	7 Deciduous Forest	137.22422392300 0.02598943635
31287467 346130109 Bagpipe Rd R	398	200				A40 5	25	0 0	4 Batesburg	Batesburg	SC	SC	South Carolina USA	4	0	1	31 8311.71138389000 1.57418776210 50.000000000000	0 15.84135144950	000 4330		
		300	399	301 29006	29006														899 1229	7 Deciduous Forest	98.57238469690 0.01866901225
31287467 346130109 Bagpipe Rd R	398	300	399 399	301 29006 301 29006	29006 29006	A40 5	25	0 0	4 Batesburg 4 Batesburg	Batesburg	SC	SC	South Carolina USA	4	0	1	31 8311.71138389000 1.57418776210 50.000000000000	0 15.84135144950	999 1229 921 1251	7 Deciduous Forest 7 Deciduous Forest	98.57238469690 0.01866901225 121.52513228000 0.02301612354
31287467 346130109 Bagpipe Rd R 31287467 346130109 Bagpipe Rd R							25 25 25		4 Batesburg	-	SC SC	SC SC		4	0	1 1			921 1251	7 Deciduous Forest	121.52513228000 0.02301612354
- · ·	398	300	399	301 29006	29006	A40 5	25 25 25 25	0 0		Batesburg Batesburg Batesburg		50	South Carolina USA	4	0 0	1 1 1	31 8311.71138389000 1.57418776210 50.000000000000	0 15.84135144950			
31287467 346130109 Bagpipe Rd R	398 398	300 300	399 399	301 29006 301 29006	29006 29006	A40 5 A40 5	25 25 25 25 25	0 0	4 Batesburg 4 Batesburg	Batesburg	SC	SC	South Carolina USA South Carolina USA	4 4	-	1 1 1	31 8311.71138389000 1.57418776210 50.00000000000 31 8311.71138389000 1.57418776210 50.00000000000	0 15.84135144950 0 15.84135144950	921 1251 615 941	7 Deciduous Forest 8 Evergreen Forest	121.52513228000 0.02301612354 84.31556646760 0.01596885729
31287467 346130109 Bagpipe Rd R 31287467 346130109 Bagpipe Rd R	398 398	300 300 300	399 399 399	301 29006 301 29006 301 29006	29006 29006 29006	A40 5 A40 5 A40 5	25 25 25 25 25 25	0 0 0 0 0 0	4 Batesburg 4 Batesburg 4 Batesburg	Batesburg Batesburg Batesburg	SC SC	SC SC	South Carolina USA South Carolina USA South Carolina USA	4 4 4	-	1 1 1 1	31 8311.71138389000 1.57418776210 50.00000000000 31 8311.71138389000 1.57418776210 50.0000000000 31 8311.71138389000 1.57418776210 50.00000000000	0 15.84135144950 0 15.84135144950 0 15.84135144950	921 1251 615 941 617 943	7 Deciduous Forest 8 Evergreen Forest 8 Evergreen Forest	121.52513228000 0.02301612354 84.31556646760 0.01596885729 65.55582929360 0.01241587676
31287467 346130109 Bagpipe Rd R 31287467 346130109 Bagpipe Rd R 31287467 346130109 Bagpipe Rd R	398 398	300 300 300 300	399 399 399 399	301 29006 301 29006 301 29006 301 29006	29006 29006 29006 29006	A40 5 A40 5 A40 5 A40 5	25 25 25 25 25 25 25	0 0 0 0 0 0 0 0	4 Batesburg 4 Batesburg 4 Batesburg 4 Batesburg	Batesburg Batesburg Batesburg Batesburg	SC SC SC	SC SC SC	South Carolina USA South Carolina USA South Carolina USA South Carolina USA	4 4 4	-	1 1 1 1 1	31 8311.71138389000 1.57418776210 50.00000000000 31 8311.71138389000 1.57418776210 50.0000000000 31 8311.71138389000 1.5741876210 50.0000000000 31 8311.71138389000 1.57418776210 50.0000000000	0 15.84135144950 0 15.84135144950 0 15.84135144950 0 15.84135144950	921 1251 615 941 617 943 650 976	7 Deciduous Forest 8 Evergreen Forest 8 Evergreen Forest 8 Evergreen Forest	121.52513228000 0.02301612354 84.31556646760 0.01596885729 65.55582929360 0.0124183676 246.57016815100 0.04669889548
31287467 346130109 Bagpipe Rd R 31287467 346130109 Bagpipe Rd R 31287467 346130109 Bagpipe Rd R 31287467 346130109 Bagpipe Rd R	398 398	300 300 300 300 300	399 399 399 399 399	301 29006 301 29006 301 29006 301 29006 301 29006	29006 29006 29006 29006 29006	A40 5 A40 5 A40 5 A40 5 A40 5	25 25 25 25 25 25 25 25	0 0 0 0 0 0 0 0	4 Batesburg 4 Batesburg 4 Batesburg 4 Batesburg 4 Batesburg 4 Batesburg	Batesburg Batesburg Batesburg Batesburg Batesburg	SC SC SC	SC SC SC SC	South Carolina USA South Carolina USA South Carolina USA South Carolina USA South Carolina USA	4 4 4 4 4	0 0	1 1 1 1 1 1	31 8311.71138389000 1.57418776210 50.0000000000000000000000000000000000	0 15.84135144950 0 15.84135144950 0 15.84135144950 0 15.84135144950 0 15.84135144950	921 1251 615 941 617 943 650 976 944 1274	7 Deciduous Forest 8 Evergreen Forest 8 Evergreen Forest 8 Evergreen Forest 8 Evergreen Forest	121.52513228000 0.02301612354 84.31556646760 0.01596885729 65.55582929360 0.01241587676 246.57016815100 0.04669889548 273.08454285800 0.05172055736
31287467 346130109 Bagpipe Rd R 31287467 346130109 Bagpipe Rd R 31287467 346130109 Bagpipe Rd R 31287467 346130109 Bagpipe Rd R 31287467 346130109 Bagpipe Rd R	398 398	300 300 300 300 300 300	399 399 399 399 399	301 29006 301 29006 301 29006 301 29006 301 29006 301 29006	29006 29006 29006 29006 29006 29006	A40 5 A40 5 A40 5 A40 5 A40 5 A40 5	25 25 25 25 25 25 25 25 25 25	0 0 0 0 0 0 0 0 0 0	4 Batesburg 4 Batesburg 4 Batesburg 4 Batesburg 4 Batesburg 4 Batesburg 4 Batesburg	Batesburg Batesburg Batesburg Batesburg Batesburg Batesburg	SC SC SC SC SC SC	SC SC SC SC SC	South Carolina USA South Carolina USA South Carolina USA South Carolina USA South Carolina USA South Carolina USA	4 4 4 4 4	0 0 0 0	1 1 1 1 1 1 1	31 8311.71138389000 1.57418776210 50.000000000000 31 8311.71138389000 1.57418776210 50.00000000000 31 8311.71138389000 1.57418776210 50.00000000000 31 8311.71138389000 1.57418776210 50.000000000000 31 8311.71138389000 1.57418776210 50.00000000000 31 8311.71138389000 1.57418776210 50.0000000000000 31 8311.71138389000 1.57418776210 50.0000000000000000000000000000000000	0 15.84135144950 0 15.84135144950 0 15.84135144950 0 15.84135144950 0 15.84135144950 0 15.84135144950	921 1251 615 941 617 943 650 976 944 1274 771 1099	7 Deciduous Forest 8 Evergreen Forest 8 Evergreen Forest 8 Evergreen Forest 8 Evergreen Forest 11 Herbaceuous	121.52513228000 0.0230161.2354 84.31556646760 0.01596885729 65.5558229360 0.01241587676 246.57016815100 0.04669889548 273.08454285800 0.05172055736 201.29670037700 0.03812437507
31287467 346130109 Bagpipe Rd R 31287467 346130109 Bagpipe Rd R	398 398 398 398 398 398 398	300 300 300 300 300 300 300 300	399 399 399 399 399 399 399	301 29006 301 29006 301 29006 301 29006 301 29006 301 29006 301 29006 301 29006	29006 29006 29006 29006 29006 29006 29006	A40 5 A40 5 A40 5 A40 5 A40 5 A40 5 A40 5 A40 5	25 25 25 25 25 25 25 25 25 25 25	0 0 0 0 0 0 0 0 0 0	4 Batesburg 4 Batesburg 4 Batesburg 4 Batesburg 4 Batesburg 4 Batesburg 4 Batesburg 4 Batesburg 4 Batesburg	Batesburg Batesburg Batesburg Batesburg Batesburg Batesburg Batesburg	SC SC SC SC SC SC SC	SC SC SC SC SC SC	South Carolina USA	4 4 4 4 4	0 0 0 0	1 1 1 1 1 1 1 1	31 8311.71138389000 1.57418776210 50.00000000000000 31 8311.71138389000 1.57418776210 50.0000000000000 31 8311.71138389000 1.57418776210 50.0000000000000 31 8311.71138389000 1.57418776210 50.0000000000000 31 8311.71138389000 1.57418776210 50.0000000000000 31 8311.71138389000 1.57418776210 50.0000000000000 31 8311.71138389000 1.57418776210 50.0000000000000000000000000000000000	0 15.84135144950 0 15.84135144950 0 15.84135144950 0 15.84135144950 0 15.84135144950 0 15.84135144950 0 15.84135144950	921 1251 615 941 617 943 650 976 944 1274 771 1099 816 1144 849 1179	7 Deciduous Forest 8 Evergreen Forest 8 Evergreen Forest 8 Evergreen Forest 8 Evergreen Forest 11 Herbaceuous 11 Herbaceuous 11 Herbaceuous	121.52513228000 0.02301612354 84.31556646760 0.01596885729 65.55582929360 0.01241587676 246.57016815100 0.04669889548 273.0849428800 0.05172055736 201.29670037700 0.03812437507 997.66723803800 0.18895212842 240.15262865000 0.04548345240
31287467 346130109 Bagpipe Rd R 31287467 346130109 Bagpipe Rd R	398 398 398 398 398 398 398	300 300 300 300 300 300 300	399 399 399 399 399 399	301 29006 301 29006 301 29006 301 29006 301 29006 301 29006 301 29006	29006 29006 29006 29006 29006 29006 29006 29006	A40 5 A40 5 A40 5 A40 5 A40 5 A40 5 A40 5	25 25 25 25 25 25 25 25 25 25 25 25 25	0 0 0 0 0 0 0 0 0 0	4 Batesburg 4 Batesburg 4 Batesburg 4 Batesburg 4 Batesburg 4 Batesburg 4 Batesburg 4 Batesburg	Batesburg Batesburg Batesburg Batesburg Batesburg Batesburg Batesburg Batesburg	SC SC SC SC SC SC	SC SC SC SC SC SC	South Carolina USA South Carolina USA South Carolina USA South Carolina USA South Carolina USA South Carolina USA South Carolina USA	4 4 4 4 4	0 0 0 0	1 1 1 1 1 1 1 1 1	31 8311.71138389000 1.57418776210 50.0000000000000000000000000000000000	0 15.84135144950 0 15.84135144950 0 15.84135144950 0 15.84135144950 0 15.84135144950 0 15.84135144950 0 15.84135144950	921 1251 615 941 617 943 650 976 944 1274 771 1099 816 1144	7 Deciduous Forest 8 Evergreen Forest 8 Evergreen Forest 8 Evergreen Forest 8 Evergreen Forest 11 Herbaceuous 11 Herbaceuous	121.52513228000 0.02301612354 84.31556646760 0.01596885729 65.55582929360 0.01241587676 246.57016815100 0.04669889548 273.08454285800 0.05172055736 201.29670037700 0.03812437507 997.66723803800 0.18895212842
31287467 46130109 Bagpipe Rd R 31287467 346130109 Bagpipe Rd R	398 398 398 398 398 398 398 398	300 300 300 300 300 300 300 300 300	399 399 399 399 399 399 399 399	301 29006 301 29006 301 29006 301 29006 301 29006 301 29006 301 29006 301 29006	29006 29006 29006 29006 29006 29006 29006 29006 29006	A40 5 A40 5 A40 5 A40 5 A40 5 A40 5 A40 5 A40 5 A40 5	25 25 25 25 25 25 25 25 25 25 25 25 25 2	0 0 0 0 0 0 0 0 0 0 0 0 0 0 0 0 0 0 0	4 Batesburg 4 Batesburg 4 Batesburg 4 Batesburg 4 Batesburg 4 Batesburg 4 Batesburg 4 Batesburg 4 Batesburg 4 Batesburg	Batesburg Batesburg Batesburg Batesburg Batesburg Batesburg Batesburg Batesburg	SC SC SC SC SC SC SC SC	SC SC SC SC SC SC SC SC	South Carolina USA	4 4 4 4 4 4 4	0 0 0 0	1 1 1 1 1 1 1 1 1 1	31 8311.71138389000 1.57418776210 50.0000000000000000000000000000000000	0 15.84135144950 0 15.84135144950 0 15.84135144950 0 15.84135144950 0 15.84135144950 0 15.84135144950 0 15.84135144950 0 15.84135144950 0 15.84135144950	921 1251 615 941 617 943 650 976 944 1274 771 1099 816 1144 849 1179 863 1193	7 Deciduous Forest 8 Evergreen Forest 8 Evergreen Forest 8 Evergreen Forest 11 Herbaceuous 11 Herbaceuous 11 Herbaceuous 11 Herbaceuous	121.52513228000 0.02301612354 84.31556646760 0.01596885729 65.5558292360 0.01241587676 246.57016815100 0.04669889548 273.08454285800 0.05172055736 201.29670037700 0.03812437507 997.66723803800 0.18895212842 240.15262865000 0.04548345240 129.63727359600 0.02455251394
31287467 346130109 Bagpipe Rd R 31287467 346130109 Bagpipe Rd R	398 398 398 398 398 398 398 398	300 300 300 300 300 300 300 300 300 300	399 399 399 399 399 399 399 399 399	301 29006 301 29006 301 29006 301 29006 301 29006 301 29006 301 29006 301 29006 301 29006 301 29006	29006 29006 29006 29006 29006 29006 29006 29006 29006 29006	A40 5 A40 5	25 25 25 25 25 25 25 25 25 25 25 25 25 2	0 0 0 0 0 0 0 0 0 0 0 0 0 0 0 0 0 0 0	4 Batesburg	Batesburg Batesburg Batesburg Batesburg Batesburg Batesburg Batesburg Batesburg Batesburg	SC SC SC SC SC SC SC SC	SC	South Carolina USA	4 4 4 4 4 4 4	0 0 0 0 0 0 0	1 1 1 1 1 1 1 1 1 1 1	31 8311.71138389000 1.57418776210 50.0000000000000000000000000000000000	0 15.84135144950 0 15.84135144950 0 15.84135144950 0 15.84135144950 0 15.84135144950 0 15.84135144950 0 15.84135144950 0 15.84135144950 0 15.84135144950	921 1251 615 941 617 943 650 976 944 1274 771 1099 816 1144 849 1179 863 1193 920 1250	7 Deciduous Forest 8 Evergreen Forest 8 Evergreen Forest 8 Evergreen Forest 11 Herbaceuous 11 Herbaceuous 11 Herbaceuous 11 Herbaceuous 11 Herbaceuous	121.52513228000 0.02301612354 84.31556646760 0.01596885729 65.55582929360 0.01241587676 246.57016815100 0.04669889548 273.08454285800 0.05172055736 201.29670037700 0.03812437507 997.66723803800 0.18895212842 240.15262865000 0.04548345240 129.63727399600 0.02455251394 364.71423645000 0.06907466599
31287467 346130109 Bagpipe Rd R 31287467 346130109 Bagpipe Rd R	398 398 398 398 398 398 398 398 398	300 300 300 300 300 300 300 300 300 300	399 399 399 399 399 399 399 399 399 399	301 29006 301 29006 301 29006 301 29006 301 29006 301 29006 301 29006 301 29006 301 29006 301 29006	29006 29006 29006 29006 29006 29006 29006 29006 29006 29006 29006 29006	A40 5 A40 5	25 25 25 25 25 25 25 25 25 25 25 25 25 2	0 0 0 0 0 0 0 0 0 0 0 0 0 0 0 0 0 0 0	4 Batesburg 5 Batesburg 4 Batesburg 4 Batesburg 5 Batesburg 6 Batesburg 6 Batesburg 7 Batesburg 8 Batesburg 9 Batesburg 9 Batesburg 9 Batesburg 9 Batesburg 9 Batesburg	Batesburg Batesburg Batesburg Batesburg Batesburg Batesburg Batesburg Batesburg Batesburg Batesburg Batesburg Batesburg	SC SC SC SC SC SC SC SC SC SC	SC S	South Carolina USA	4 4 4 4 4 4 4 4	0 0 0 0 0 0 0	1 1 1 1 1 1 1 1 1 1 1 1 1	31 8311.71138389000 1.57418776210 50.00000000000 31 8311.71138389001 1.57418776210 50.00000000000 31 8311.71138389000 1.57418776210 50.00000000000 31 8311.71138389000 1.57418776210 50.000000000000 31 8311.71138389000 1.57418776210 50.00000000000 31 8311.71138389000 1.57418776210 50.00000000000 31 8311.71138389000 1.57418776210 50.00000000000 31 8311.71138389000 1.57418776210 50.00000000000 31 8311.71138389000 1.57418776210 50.00000000000 31 8311.71138389000 1.57418776210 50.00000000000 31 8311.71138389000 1.57418776210 50.000000000000 31 8311.71138389000 1.57418776210 50.0000000000000000000000000000000000	0 15.84135144950 0 15.84135144950	921 1251 615 941 617 943 650 976 944 1274 771 1099 816 1144 849 1179 863 1193 920 1250 970 1300 971 1301	7 Deciduous Forest 8 Evergreen Forest 8 Evergreen Forest 8 Evergreen Forest 11 Herbaceuous	121.52513228000 0.02301612354 84.31556646760 0.01596885729 65.55582929360 0.01241587676 246.57016815100 0.04669889548 273.08454285800 0.05172055736 201.29670037700 0.03812437507 997.66723803800 0.18895212842 240.15262865000 0.04548345240 129.63727359600 0.02455251394 364.71423645000 0.06907466599 975.33017086700 0.18475950206 2720.46756057000 0.18475950206
31287467 346130109 Bagpipe Rd R 31287467 346130109 Bagpipe Rd R	398 398 398 398 398 398 398 398 398 398	300 300 300 300 300 300 300 300 300 300	399 399 399 399 399 399 399 399 399 399	301 29006 301 29006	29006 29006 29006 29006 29006 29006 29006 29006 29006 29006 29006 29006 29006 29006	A40 5 A40 5	25 25 25 25 25 25 25 25 25 25 25 25 25 2	0 0 0 0 0 0 0 0 0 0 0 0 0 0 0 0 0 0 0	4 Batesburg 5 Batesburg 4 Batesburg 4 Batesburg 5 Batesburg 6 Batesburg 6 Batesburg 7 Batesburg 7 Batesburg 8 Batesburg 9 Batesburg	Batesburg Batesburg Batesburg Batesburg Batesburg Batesburg Batesburg Batesburg Batesburg Batesburg Batesburg Batesburg	SC SC SC SC SC SC SC SC SC SC SC	SC S	South Carolina USA	4 4 4 4 4 4 4 4	0 0 0 0 0 0 0	1 1 1 1 1 1 1 1 1 1 1 1 1 1 1 1 1 1 1	31 8311.71138389000 1.57418776210 50.0000000000000000000000000000000000	0 15.84135144950 0 15.84135144950	921 1251 615 941 617 943 650 976 944 1274 771 1099 816 1144 849 1179 863 1193 920 1250 970 1300 971 1301 836 1165	7 Deciduous Forest 8 Evergreen Forest 8 Evergreen Forest 8 Evergreen Forest 11 Herbaceuous 11 Open Water	121.52513228000 0.02301612354 84.31556646760 0.01596885729 65.55582929360 0.01241587676 246.57016815100 0.04669889548 273.0845428800 0.05172055736 201.29670037700 0.03812437507 997.66723803800 0.18895212842 240.15262865000 0.004582345240 129.63727359600 0.02455251394 346.71423645000 0.06907466599 975.33017086700 0.18475950206 2720.46756057000 0.51524006829 631.82076378500 0.11966302344
31287467 46130109 Bagpipe Rd R 31287467 346130109 Bagpipe Rd R	398 398 398 398 398 398 398 398 398	300 300 300 300 300 300 300 300 300 300	399 399 399 399 399 399 399 399 399 399	301 29006 301 29006	29006 29006 29006 29006 29006 29006 29006 29006 29006 29006 29006 29006 29006	A40 5 A40 5	25 25 25 25 25 25 25 25 25 25 25 25 25 2	0 0 0 0 0 0 0 0 0 0 0 0 0 0 0 0 0 0 0	4 Batesburg 5 Batesburg 6 Batesburg 7 Batesburg 8 Batesburg 9 Batesburg 9 Batesburg 9 Batesburg 9 Batesburg 9 Batesburg 9 Batesburg	Batesburg Batesburg Batesburg Batesburg Batesburg Batesburg Batesburg Batesburg Batesburg Batesburg Batesburg Batesburg Batesburg	SC SC SC SC SC SC SC SC SC SC SC SC	SC S	South Carolina USA	4 4 4 4 4 4 4 4 4	0 0 0 0 0 0 0	1 1 1 1 1 1 1 1 1 1 1 1 1 1 1 1 1 1 1	31 8311.71138389000 1.57418776210 50.000000000000 31 8311.71138389000 1.57418776210 50.00000000000 31 8311.71138389000 1.57418776210 50.00000000000 31 8311.71138389000 1.57418776210 50.000000000000 31 8311.71138389000 1.57418776210 50.00000000000 31 8311.71138389000 1.57418776210 50.00000000000 31 8311.71138389000 1.57418776210 50.00000000000 31 8311.71138389000 1.57418776210 50.00000000000 31 8311.71138389000 1.57418776210 50.00000000000 31 8311.71138389000 1.57418776210 50.00000000000 31 8311.71138389000 1.57418776210 50.00000000000 31 8311.71138389000 1.57418776210 50.000000000000 31 8311.71138389000 1.57418776210 50.00000000000000 31 8311.71138389000 1.57418776210 50.0000000000000000000000000000000000	0 15.84135144950 0 15.84135144950	921 1251 615 941 617 943 650 976 944 1274 771 1099 816 1144 849 1179 863 1193 920 1250 970 1300 971 1301 836 1165 687 1013	7 Deciduous Forest 8 Evergreen Forest 8 Evergreen Forest 8 Evergreen Forest 11 Herbaceuous	121.52513228000 0.02301612354 84.31556646760 0.01596885729 65.55582929360 0.01241587676 246.57016815100 0.04669889548 273.08454285800 0.05172055736 201.29670037700 0.03812437507 997.66723803800 0.18895212842 240.15526855000 0.04548345240 129.63727359600 0.02455251394 346.71423645000 0.06907466599 975.53017086700 0.18879590206 2720.46756057000 0.51524006829 631.82076378500 0.11966302344 203.23428383900 0.03849134164
31287467 346130109 Bagpipe Rd R	398 398 398 398 398 398 398 398 398 398	300 300 300 300 300 300 300 300 300 300	399 399 399 399 399 399 399 399 399 399	301 29006 301 29006	29006 29006 29006 29006 29006 29006 29006 29006 29006 29006 29006 29006 29006 29006	A40 5 A40 5	25 25 25 25 25 25 25 25 25 25 25 25 25 2	0 0 0 0 0 0 0 0 0 0 0 0 0 0 0 0 0 0 0	4 Batesburg 5 Batesburg 6 Batesburg 6 Batesburg 7 Batesburg 8 Batesburg 8 Batesburg 9 Batesburg	Batesburg	SC SC SC SC SC SC SC SC SC SC SC SC	SC S	South Carolina USA	4 4 4 4 4 4 4 4 4 4 4 4 4 4 4 4 4	0 0 0 0 0 0 0	1 1 1 1 1 1 1 1 1 1 1 1 1 1 1 1 1 1 1	31 8311.71138389000 1.57418776210 50.00000000000 31 8311.71138389001 1.57418776210 50.00000000000 31 8311.71138389001 1.57418776210 50.00000000000 31 8311.71138389000 1.57418776210 50.000000000000 31 8311.71138389000 1.57418776210 50.00000000000 31 8311.71138389000 1.57418776210 50.00000000000 31 8311.71138389000 1.57418776210 50.00000000000 31 8311.71138389000 1.57418776210 50.00000000000 31 8311.71138389000 1.57418776210 50.00000000000 31 8311.71138389000 1.57418776210 50.00000000000 31 8311.71138389000 1.57418776210 50.00000000000 31 8311.71138389000 1.57418776210 50.00000000000 31 8311.71138389000 1.57418776210 50.000000000000 31 8311.71138389000 1.57418776210 50.0000000000000 31 8311.71138389000 1.57418776210 50.0000000000000000000000000000000000	0 15.84135144950 0 15.8435144950 0 15.8435144950 0 15.84135144950 0 15.84135144950	921 1251 615 941 617 943 650 976 944 1274 771 1099 816 1144 849 1179 863 1193 920 1250 970 1300 971 1301 836 1165 687 1013 689 1015	7 Deciduous Forest 8 Evergreen Forest 8 Evergreen Forest 8 Evergreen Forest 11 Herbaceuous 10 Herbaceuous 11 Herbaceuous 11 Herbaceuous 10 Shrub/Scrub 10 Shrub/Scrub	121.52513228000 0.02301612354 84.31556646760 0.01596885729 65.55582929360 0.01241587676 246.57016815100 0.04669889548 273.08454285800 0.05172055736 201.29670037700 0.03812437507 997.66723803800 0.18895212842 240.15262865000 0.04548345240 129.63727359600 0.02455251394 364.71423645000 0.06907466599 975.53017086700 0.18475950206 27720.46756057000 0.18475950206 27720.46756057000 0.11966302344 203.23428383900 0.03849134164 41.54153031880 0.00766771408
31287467 346130109 Bagpipe Rd R	398 398 398 398 398 398 398 398 398 398	300 300 300 300 300 300 300 300 300 300	399 399 399 399 399 399 399 399 399 399	301 29006 301 29006	29006 29006 29006 29006 29006 29006 29006 29006 29006 29006 29006 29006 29006 29006 29006 29006	A40 5 A40 5	25 25 25 25 25 25 25 25 25 25 25 25 25 2	0 0 0 0 0 0 0 0 0 0 0 0 0 0 0 0 0 0 0	4 Batesburg 4 Batesburg 4 Batesburg 4 Batesburg 4 Batesburg 4 Batesburg 5 Batesburg 4 Batesburg 6 Batesburg 6 Batesburg 6 Batesburg 7 Batesburg 7 Batesburg 8 Batesburg 9 Batesburg	Batesburg Batesburg Batesburg Batesburg Batesburg Batesburg Batesburg Batesburg Batesburg Batesburg Batesburg Batesburg Batesburg Batesburg Batesburg	SC S	SC S	South Carolina USA	4 4 4 4 4 4 4 4 4	0 0 0 0 0 0 0		31 8311.71138389000 1.57418776210 50.000000000000 31 8311.71138389000 1.57418776210 50.00000000000 31 8311.71138389000 1.57418776210 50.00000000000 31 8311.71138389000 1.57418776210 50.00000000000 31 8311.71138389000 1.57418776210 50.00000000000 31 8311.71138389000 1.57418776210 50.00000000000 31 8311.71138389000 1.57418776210 50.00000000000 31 8311.71138389000 1.57418776210 50.00000000000 31 8311.71138389000 1.57418776210 50.00000000000 31 8311.71138389000 1.57418776210 50.00000000000 31 8311.71138389000 1.57418776210 50.00000000000 31 8311.71138389000 1.57418776210 50.00000000000 31 8311.71138389000 1.57418776210 50.000000000000 31 8311.71138389000 1.57418776210 50.000000000000 31 8311.71138389000 1.57418776210 50.0000000000000 31 8311.71138389000 1.57418776210 50.0000000000000000000000000000000000	0 15.84135144950 0 15.8435144950 0 15.8435144950 0 15.8435144950 0 15.84135144950 0 15.84135144950 0 15.84135144950 0 15.84135144950 0 15.84135144950 0 15.84135144950 0 15.84135144950 0 15.84135144950 0 15.8435144950 0 15.8435144950 0 15.8435144950 0 15.8435144950	921 1251 615 941 617 943 650 976 944 1274 771 1099 816 1144 849 1179 863 1193 920 1250 970 1300 971 1301 836 1165 687 1013	7 Deciduous Forest 8 Evergreen Forest 8 Evergreen Forest 8 Evergreen Forest 18 Evergreen Forest 11 Herbaceuous 10 Poen Water 10 Shrub/Scrub 10 Shrub/Scrub 14 Woody Wetlands	121.52513228000 0.02301612354 84.31556646760 0.01596885729 65.5582929360 0.01241587676 246.57016815100 0.04669889548 273.08454258800 0.05127055736 201.29670037700 0.03812437507 997.66723803800 0.18895212842 240.1552685000 0.05485345240 129.63727359600 0.02455251394 364.71423645000 0.06907466599 975.53017086700 0.18475950206 2720.46756057000 0.51524006829 6318.2076378500 0.19663032344 203.23428383900 0.03849134164 41.54153031890 0.00786771408 245.54694507300 0.04650510323
31287467 346130109 Bagpipe Rd R	398 398 398 398 398 398 398 398 398 398	300 300 300 300 300 300 300 300 300 300	399 399 399 399 399 399 399 399 399 399	301 29006 301 29006	29006 29006 29006 29006 29006 29006 29006 29006 29006 29006 29006 29006 29006 29006	A40 5 A40 5	25 25 25 25 25 25 25 25 25 25 25 25 25 2	0 0 0 0 0 0 0 0 0 0 0 0 0 0 0 0 0 0 0	4 Batesburg 5 Batesburg 6 Batesburg 6 Batesburg 7 Batesburg 8 Batesburg 8 Batesburg 9 Batesburg	Batesburg	SC SC SC SC SC SC SC SC SC SC SC SC	SC S	South Carolina USA	4 4 4 4 4 4 4 4 4 4 4 4 4 4 4 4 4	0 0 0 0 0 0 0	1 1 1 1 1 1 1 1 1 1 1 1 1 1 1 1 1 1 1	31 8311.71138389000 1.57418776210 50.00000000000 31 8311.71138389001 1.57418776210 50.00000000000 31 8311.71138389001 1.57418776210 50.00000000000 31 8311.71138389000 1.57418776210 50.000000000000 31 8311.71138389000 1.57418776210 50.00000000000 31 8311.71138389000 1.57418776210 50.00000000000 31 8311.71138389000 1.57418776210 50.00000000000 31 8311.71138389000 1.57418776210 50.00000000000 31 8311.71138389000 1.57418776210 50.00000000000 31 8311.71138389000 1.57418776210 50.00000000000 31 8311.71138389000 1.57418776210 50.00000000000 31 8311.71138389000 1.57418776210 50.00000000000 31 8311.71138389000 1.57418776210 50.000000000000 31 8311.71138389000 1.57418776210 50.0000000000000 31 8311.71138389000 1.57418776210 50.0000000000000000000000000000000000	0 15.84135144950 0 15.8435144950 0 15.8435144950 0 15.84135144950 0 15.84135144950	921 1251 615 941 617 943 650 976 944 1274 771 1099 816 1144 849 1179 863 1193 920 1250 970 1300 971 1301 836 1165 687 1013 837 1166	7 Deciduous Forest 8 Evergreen Forest 8 Evergreen Forest 8 Evergreen Forest 18 Evergreen Forest 11 Herbaceuous 10 pen Water 10 Shrub/Scrub 10 Shrub/Scrub 14 Woody Wetlands 14 Woody Wetlands	121.52513228000 0.02301612354 84.31556646760 0.01596885729 65.55582929360 0.01241587676 246.57016815100 0.04669889548 273.08454285800 0.05172055736 201.29670037700 0.03812437507 997.66723803800 0.18895212842 240.15262865000 0.04548345240 129.63727359600 0.02455251394 364.71423645000 0.06907466599 975.53017086700 0.18475950206 27720.46756057000 0.18475950206 27720.46756057000 0.11966302344 203.23428383900 0.03849134164 41.54153031880 0.00766771408

TOTAL 16884.80312620830 3.19787937996

gridcode	e LAND_COVER	acres
674	5 Developed, High Intensity	0.99238303205
1039	5 Developed, High Intensity	0.35394956233
349	3 Developed, Low Intensity	1.50665668495
665 676	3 Developed, Low Intensity 3 Developed, Low Intensity	0.84513038975 4.53712153098
679	3 Developed, Low Intensity	0.22239484333
716	3 Developed, Low Intensity	0.04029289895
718	3 Developed, Low Intensity	0.66718452997
730	3 Developed, Low Intensity	0.22239484332
738	3 Developed, Low Intensity	1.33436821156
741 760	3 Developed, Low Intensity 3 Developed, Low Intensity	1.29614494622 0.25846282719
801	3 Developed, Low Intensity	0.22239484333
851	3 Developed, Low Intensity	1.15019833029
865	3 Developed, Low Intensity	0.15226429344
969	3 Developed, Low Intensity	0.14241909763
984	3 Developed, Low Intensity	0.22239484333
997 1006	3 Developed, Low Intensity 3 Developed, Low Intensity	0.44478968664 0.22239484331
1018	3 Developed, Low Intensity	0.22239484331
1188	3 Developed, Low Intensity	0.22239484333
1225	3 Developed, Low Intensity	0.84229467866
1287	3 Developed, Low Intensity	1.21518287162
1406	3 Developed, Low Intensity	0.88957937323
1426	3 Developed, Low Intensity	0.22239484331
1437 1478	3 Developed, Low Intensity3 Developed, Low Intensity	0.14241909763 0.44478968664
1492	3 Developed, Low Intensity	0.22239484331
1546	3 Developed, Low Intensity	2.99669355468
1575	3 Developed, Low Intensity	0.15226422084
1596	3 Developed, Low Intensity	0.22239484333
1779	3 Developed, Low Intensity	5.68204470282
1789 1811	3 Developed, Low Intensity 3 Developed, Low Intensity	2.27405777241 0.88957937325
1842	3 Developed, Low Intensity	0.22239484333
1844	3 Developed, Low Intensity	0.22239484333
1846	3 Developed, Low Intensity	15.97144712910
1876	3 Developed, Low Intensity	0.59073630256
1889	3 Developed, Low Intensity	1.11197421663
1931 1957	3 Developed, Low Intensity	0.92780348698 0.44478968664
1979	3 Developed, Low Intensity 3 Developed, Low Intensity	0.22239484333
2011	3 Developed, Low Intensity	0.66718452993
2093	3 Developed, Low Intensity	1.11564810836
332	4 Developed, Medium Intensity	0.84132229953
675	4 Developed, Medium Intensity	0.66718452994
727 829	4 Developed, Medium Intensity 4 Developed, Medium Intensity	2.78832930442 2.40247863907
1052	4 Developed, Medium Intensity	2.34813778851
1843	4 Developed, Medium Intensity	1.55676390323
24	2 Developed, Open Space	0.28664664039
41	2 Developed, Open Space	0.22239484333
54	2 Developed, Open Space	0.69028611982
55 71	2 Developed, Open Space	0.22239484331
71 83	2 Developed, Open Space2 Developed, Open Space	0.11647912382 0.22239484333
88	2 Developed, Open Space	0.44478968666
90	2 Developed, Open Space	0.59073630258
104	2 Developed, Open Space	0.22239484331
124	2 Developed, Open Space	0.66718452995
132 136	2 Developed, Open Space	0.22239484333 0.22239484333
157	2 Developed, Open Space2 Developed, Open Space	0.22239464333
158	2 Developed, Open Space	0.66718452996
237	2 Developed, Open Space	3.21917310373
268	2 Developed, Open Space	0.14241909763
285	2 Developed, Open Space	0.22239484331
297 370	2 Developed, Open Space2 Developed, Open Space	0.22239484333
370 385	2 Developed, Open Space 2 Developed, Open Space	0.88957937324 0.46416887230
402	2 Developed, Open Space	0.22239484331
417	2 Developed, Open Space	0.69353868879
428	2 Developed, Open Space	0.44478968666
431	2 Developed, Open Space	0.22239484331
444 448	2 Developed, Open Space2 Developed, Open Space	0.22239484332 0.22239484333
-11 0	2 Developed, Open Space	U.22237404333

Id	gridcode	LAND_COVER	acre	s
45	_	Developed, Open	Space	0.22239484330
47		Developed, Open		0.44478968664
48		Developed, Open		0.22239484333
52 54		Developed, Open :	•	1.11197421661 1.37259317364
58		Developed, Open		0.66718452997
58		Developed, Open		0.44478968664
61	4 2	Developed, Open	Space	0.59073630256
62		Developed, Open	•	0.03165554572
63		Developed, Open		0.22239484333
66 66		Developed, Open :		0.44913978916 0.22239484333
68		Developed, Open	•	1.36070497882
69		Developed, Open		0.88957937330
69		Developed, Open		0.22239484333
70		Developed, Open	•	0.76998691618
71 71		Developed, Open :		1.63482838589 0.44478968666
71		Developed, Open		0.22239484331
71		Developed, Open		0.44478968661
72	3 2	Developed, Open	Space	1.18321006485
72		Developed, Open		0.22239484330
72 72		Developed, Open		5.69147515259
72 73		Developed, Open :		0.22239484333 1.55676390316
73		Developed, Open		0.22239484333
74		Developed, Open	•	0.22239484333
75	1 2	Developed, Open	Space	0.22239484333
76		Developed, Open		0.22239484330
77 77		Developed, Open		0.22239484331
77 78		Developed, Open :		1.81738286022 0.66718452997
78		Developed, Open		1.77915874662
78		Developed, Open	•	0.44478968665
79		Developed, Open	•	0.14241909763
80		Developed, Open		0.44478968666
81 83		Developed, Open :		0.66718452999 4.31037837230
85		Developed, Open		0.22239484333
85		Developed, Open		0.32018506546
87	9 2	Developed, Open	Space	1.33436905986
88		Developed, Open		0.14241909763
90 91		Developed, Open		0.22239484331 0.27513500720
92		Developed, Open :		0.22239484333
92		Developed, Open		0.22239484333
93	4 2	Developed, Open	Space	0.15226422084
93		Developed, Open		1.77915874662
94 94		Developed, Open		0.22239484332 0.39037938232
94		Developed, Open :		0.22239484332
95		Developed, Open		0.44478968663
95	9 2	Developed, Open	Space	0.44575165372
96		Developed, Open		1.77915874659
96		Developed, Open		0.22239484331
96 96		Developed, Open :		0.39173152675 0.12600314277
96		Developed, Open		0.25328273039
97		Developed, Open		7.27899915048
97		Developed, Open		0.15226422084
97		Developed, Open	•	0.22223980917
97 98		Developed, Open Developed, Open	•	0.02083268997 0.22239484333
98		Developed, Open	•	0.22239484333
98		Developed, Open		0.22239484333
99	0 2	Developed, Open	Space	0.22239484332
99		Developed, Open		0.07950770172
99		Developed, Open		0.22239484333
100 101		Developed, Open :		0.22239484330 0.92404076895
101		Developed, Open	•	0.78812886307
103		Developed, Open		1.55676390324
104	3 2	Developed, Open	Space	0.22239484333
104		Developed, Open	•	0.04988296600
106		Developed, Open		0.22239484331
106	_	Developed, Open	opace .	1.33436905992

gridcode	LAND_COVER	acres	
1063	2 Developed, Open Space	40.05	0.44478968663
1080	2 Developed, Open Space		0.44478968664
1094	2 Developed, Open Space		1.11197421662
1098	2 Developed, Open Space		0.22239484333
1117	2 Developed, Open Space		0.16956410720
1128	2 Developed, Open Space		0.71336655125
1136	2 Developed, Open Space		0.22239484333
1167	2 Developed, Open Space		0.41923767988
1189	2 Developed, Open Space		0.22239484332
1195	2 Developed, Open Space		0.44129993994
1206	2 Developed, Open Space		0.88957937328
1209	2 Developed, Open Space		7.90074715078
1210	2 Developed, Open Space		0.22239484333
1214	2 Developed, Open Space		0.22239484333
1223	2 Developed, Open Space		0.22239484331
1227	2 Developed, Open Space		0.44476895471
1239	2 Developed, Open Space		0.32228223504
1240	2 Developed, Open Space		0.10012358022
1252 1257	2 Developed, Open Space		0.43078912094 0.14241909763
1269	2 Developed, Open Space2 Developed, Open Space		2.00953349800
1271	2 Developed, Open Space 2 Developed, Open Space		1.18706436600
1286	2 Developed, Open Space		0.75076113886
1291	2 Developed, Open Space		0.88957937330
1302	2 Developed, Open Space		0.44478968663
1309	2 Developed, Open Space		0.44478968664
1312	2 Developed, Open Space		0.81313114586
1330	2 Developed, Open Space		0.88957937329
1358	2 Developed, Open Space		0.44478968666
1369	2 Developed, Open Space		1.11197421659
1384	2 Developed, Open Space		0.22239484333
1389	2 Developed, Open Space		1.81738286027
1390	2 Developed, Open Space		0.22239484333
1403	2 Developed, Open Space		0.22239484333
1421	2 Developed, Open Space		0.22239484331
1424	2 Developed, Open Space		8.85389053193
1427	2 Developed, Open Space		1.11197421663
1430	2 Developed, Open Space		2.32208097223
1458	2 Developed, Open Space		1.11197421658
1461	2 Developed, Open Space		0.22239484333
1475	2 Developed, Open Space		0.22239484331
1477	2 Developed, Open Space		2.35403394232
1487 1501	2 Developed, Open Space2 Developed, Open Space		3.67683761182 0.44478968664
1511	2 Developed, Open Space		1.71182226875
1515	2 Developed, Open Space		0.22239484333
1561	2 Developed, Open Space		2.33579316037
1565	2 Developed, Open Space		0.88852173635
1572	2 Developed, Open Space		1.11197421663
1592	2 Developed, Open Space		0.44478968666
1597	2 Developed, Open Space		0.22239484333
1637	2 Developed, Open Space		4.29563264557
1664	2 Developed, Open Space		0.88957937328
1668	2 Developed, Open Space		0.15226422083
1670	2 Developed, Open Space		0.44478968664
1671	2 Developed, Open Space		0.44478968664
1682	2 Developed, Open Space		0.22239484333
1697	2 Developed, Open Space		0.30365798797
1702	2 Developed, Open Space		0.44478968664
1710	2 Developed, Open Space		1.11197421663
1716	2 Developed, Open Space		0.22239484333
1727	2 Developed, Open Space		0.88957937324
1729	2 Developed, Open Space		1.77915874658
1734	2 Developed, Open Space		1.01052455477
1739 1750	2 Developed, Open Space2 Developed, Open Space		0.59073630258 0.44365970832
1753	2 Developed, Open Space 2 Developed, Open Space		0.44365970832
1754	2 Developed, Open Space 2 Developed, Open Space		0.88957937330
1761	2 Developed, Open Space		4.27440201220
1774	2 Developed, Open Space		1.89981039241
1778	2 Developed, Open Space		1.67770908471
1780	2 Developed, Open Space		1.32915668081
1793	2 Developed, Open Space		0.22239484331
1795	2 Developed, Open Space		0.31028756852
1804	2 Developed, Open Space		0.22239484333
1806	2 Developed, Open Space		0.22239484333

Id	gridcode		LAND_COVER	acros		
iu	1833		Developed, Open Space	acres 0.22239484333		
	1845		Developed, Open Space	1.55676390324		
	1864		Developed, Open Space	0.62042752088		
	1877		Developed, Open Space	0.66718452996		
	1888	2	Developed, Open Space	2.84977370183		
	1902	2	Developed, Open Space	0.22239484333		
	1930	2	Developed, Open Space	3.00493657440		
	1933	2	Developed, Open Space	0.22239484330		
	1949	2	Developed, Open Space	0.44478968664		
	1969	2	Developed, Open Space	0.22239484331		
	1971		Developed, Open Space	1.55676390322		
	1994		Developed, Open Space	0.22239484333		
	1998		Developed, Open Space	1.33436905994		
	1999		Developed, Open Space	2.71048975185		
	2023		Developed, Open Space	0.44478968664		
	2047		Developed, Open Space	0.22239484332		
	2050 2057		Developed, Open Space Developed, Open Space	1.55676390326 0.22239484333		
	2037		Developed, Open Space	0.22239484331		
	2076		Developed, Open Space	0.18883814263		
	2085		Developed, Open Space	0.22239484332		
	2089		Developed, Open Space	0.44478968665		
	2105		Developed, Open Space	1.70357924903		
	2107		Developed, Open Space	0.44478968666		
	2121		Developed, Open Space	4.16067633778		
	2139	2	Developed, Open Space	0.88957937327		
	2141	2	Developed, Open Space	1.33436905997		
	2143	2	Developed, Open Space	0.96309921875		
	2155	2	Developed, Open Space	0.22239484333		
	2159	2	Developed, Open Space	0.38946687225		
	2171	2	Developed, Open Space	0.22239484333		
	2194	2	Developed, Open Space	0.02661225850		
			Total Developed	240.27348567199	6.581944	Percent Developed
	1665	6	Barren Land	3.55064773198		
	87		Cultivated Crops	1.33436905995		
	89		Cultivated Crops	1.50372469233		
	108		Cultivated Crops	2.43250002550		
	138		Cultivated Crops	6.39314987078		
	160		Cultivated Crops	3.22646268781		
	196		Cultivated Crops	3.61594245345		
	197	13	Cultivated Crops	0.44478968666		
	208	13	Cultivated Crops	0.22239484333		
	255	13	Cultivated Crops	0.66718452997		
	271		Cultivated Crops	0.14241909763		
	346		Cultivated Crops	7.17914620772		
	368		Cultivated Crops	1.43754655578		
	371		Cultivated Crops	0.22239484333		
	405		Cultivated Crops	0.22239484331		
	694 698		Cultivated Crops Cultivated Crops	31.34584341220 1.19568166717		
	704		Cultivated Crops	3.88671946855		
	757		Cultivated Crops	0.08839996282		
	762		Cultivated Crops	4.60908991410		
	849		Cultivated Crops	0.68736956150		
	899		Cultivated Crops	14.59845125740		
	917	13	Cultivated Crops	6.18724462502		
	929	13	Cultivated Crops	0.22239484333		
	977	13	Cultivated Crops	0.08372494785		
	982		Cultivated Crops	0.22239484333		
	992		Cultivated Crops	0.22239484332		
	1003		Cultivated Crops	0.22239484333		
	1014		Cultivated Crops	0.22239484331		
	1026		Cultivated Crops	3.50916045193		
	1033		Cultivated Crops	0.14241909763		
	1049		Cultivated Crops	6.59503986401		
	1053 1065		Cultivated Crops Cultivated Crops	0.19974789768 0.22239484331		
	1065		Cultivated Crops	0.22239484331		
	1070		Cultivated Crops	4.23543406143		
	1203		Cultivated Crops	6.41527188045		
	1299		Cultivated Crops	11.95538620570		
	1311		Cultivated Crops	0.22239484333		
	1329		Cultivated Crops	0.88957937332		
	1331		Cultivated Crops	0.22239484333		
	1371		Cultivated Crops	0.66718452995		

	gridcode	LAND_COVER	acres
1374	13	Cultivated Crops	0.15226422084
1446		Cultivated Crops	0.57709265873
1456		Cultivated Crops	4.41873333368
1468		Cultivated Crops	0.39507493200
1495		Cultivated Crops	5.80002963634
1567 1725		Cultivated Crops Cultivated Crops	0.07201971921 13.72853660700
1768		Cultivated Crops	3.50430906727
1781		Cultivated Crops	0.44478968666
1794		Cultivated Crops	10.86869293070
1802	13	Cultivated Crops	0.22239484331
1812	13	Cultivated Crops	0.22239484331
1830		Cultivated Crops	0.22239484333
1832		Cultivated Crops	2.30070716365
1837		Cultivated Crops	3.97716744927
1874 1891		Cultivated Crops Cultivated Crops	1.11197421662 5.49955968238
1904		Cultivated Crops	1.33436905992
1921		Cultivated Crops	6.52877187795
2142		Cultivated Crops	4.20584024020
40	7	Deciduous Forest	0.04472786092
57	7	Deciduous Forest	0.85659269502
59		Deciduous Forest	0.61945604861
101		Deciduous Forest	0.16018901641
105		Deciduous Forest	0.22239484331
106 119		Deciduous Forest Deciduous Forest	1.44296029198 0.23168071287
133		Deciduous Forest	1.33436905995
139		Deciduous Forest	0.73231487601
142		Deciduous Forest	0.22239484333
176	7	Deciduous Forest	0.00240381440
178	7	Deciduous Forest	0.33354345234
183		Deciduous Forest	13.28117320050
194		Deciduous Forest	0.67958552301
212		Deciduous Forest	0.14241899158
221 223		Deciduous Forest Deciduous Forest	1.63234340073 0.22239484331
223		Deciduous Forest	1.96710566224
236		Deciduous Forest	12.97980733450
251		Deciduous Forest	0.00586257825
252	7	Deciduous Forest	0.22239484333
259	7	Deciduous Forest	0.99643203788
273		Deciduous Forest	1.26710739629
298		Deciduous Forest	0.22239484333
300 304		Deciduous Forest Deciduous Forest	0.57843696266 12.13626124180
316		Deciduous Forest	1.97521056120
326		Deciduous Forest	0.22239484331
328		Deciduous Forest	0.32018506545
329	7	Deciduous Forest	0.22239484331
347	7	Deciduous Forest	1.55676390323
372		Deciduous Forest	2.29605120183
373		Deciduous Forest	0.66718452998
388		Deciduous Forest	0.14241909763
390 391		Deciduous Forest Deciduous Forest	0.22239484331 11.03690551760
406		Deciduous Forest	1.44188795359
409		Deciduous Forest	1.08941852627
414	7	Deciduous Forest	0.32250881369
416	7	Deciduous Forest	1.57999988178
427		Deciduous Forest	0.19467470248
429		Deciduous Forest	0.15226429343
442		Deciduous Forest	0.22239484333
446 455		Deciduous Forest Deciduous Forest	0.66718452998 0.02874519641
455 458		Deciduous Forest Deciduous Forest	0.02874519641
471		Deciduous Forest	0.55478977463
474		Deciduous Forest	0.22239484331
475	7	Deciduous Forest	0.22239484333
480		Deciduous Forest	1.33436905987
489		Deciduous Forest	0.44478968666
492		Deciduous Forest	0.22239484333
494		Deciduous Forest	0.30019909630
498 505		Deciduous Forest Deciduous Forest	0.14241909763 2.92935707688
505		Deciduous Forest	2.90878336782
207	,	 	5 55. 55557 52

Id	gridcode	LAND_COVER	acres
	_	7 Deciduous Forest	0.22239484333
		7 Deciduous Forest	10.62221734500
		7 Deciduous Forest	0.22239484333
		7 Deciduous Forest 7 Deciduous Forest	21.33903461070 5.93628896068
		7 Deciduous Forest	0.22239484330
		7 Deciduous Forest	1.05050945830
	541	7 Deciduous Forest	0.22239484333
		7 Deciduous Forest	5.87339136156
		7 Deciduous Forest	0.22239484333
		7 Deciduous Forest 7 Deciduous Forest	5.24194925398 1.71953452483
		7 Deciduous Forest 7 Deciduous Forest	0.14241909763
		7 Deciduous Forest	1.77893217223
	580	7 Deciduous Forest	5.97233619555
	583	7 Deciduous Forest	0.14241909762
		7 Deciduous Forest	1.66622386518
		7 Deciduous Forest 7 Deciduous Forest	0.44478968664 0.44478968664
		7 Deciduous Forest 7 Deciduous Forest	0.66718452997
		7 Deciduous Forest	0.22239484333
	615	7 Deciduous Forest	0.44478968662
		7 Deciduous Forest	0.22239484333
		7 Deciduous Forest	2.53991159033
		7 Deciduous Forest	0.44478968664
		7 Deciduous Forest 7 Deciduous Forest	0.22239484333 0.88957937331
		7 Deciduous Forest	1.33436905993
		7 Deciduous Forest	2.65543856772
	640	7 Deciduous Forest	0.22239484331
		7 Deciduous Forest	2.17425693790
		7 Deciduous Forest	0.22239484330
		7 Deciduous Forest 7 Deciduous Forest	0.44478968664 3.28966323415
		7 Deciduous Forest 7 Deciduous Forest	1.07375010293
		7 Deciduous Forest	0.44478968661
	673	7 Deciduous Forest	5.18626589099
		7 Deciduous Forest	0.54698101386
		7 Deciduous Forest	0.88957937329
		7 Deciduous Forest 7 Deciduous Forest	1.11197421659 0.14241909763
		7 Deciduous Forest	2.60579056153
		7 Deciduous Forest	0.15226422085
	712	7 Deciduous Forest	3.96195856342
		7 Deciduous Forest	2.28332938788
		7 Deciduous Forest	0.15226429343
		7 Deciduous Forest 7 Deciduous Forest	0.90943841903 0.13296243802
		7 Deciduous Forest	0.59605265435
		7 Deciduous Forest	0.14241909763
	755	7 Deciduous Forest	2.18572431944
		7 Deciduous Forest	1.95093773834
		7 Deciduous Forest	0.97561756386
		7 Deciduous Forest 7 Deciduous Forest	0.14241909762 1.56677957417
		7 Deciduous Forest	0.59073630255
		7 Deciduous Forest	9.97287477639
	792	7 Deciduous Forest	0.14241909763
		7 Deciduous Forest	0.22211315637
		7 Deciduous Forest 7 Deciduous Forest	1.08102275289
		7 Deciduous Forest 7 Deciduous Forest	0.22239484333 1.33436905993
		7 Deciduous Forest	0.22239484331
	843	7 Deciduous Forest	2.37077075991
		7 Deciduous Forest	4.00310717972
		7 Deciduous Forest	3.97839588753
		7 Deciduous Forest	0.22239484333
		7 Deciduous Forest 7 Deciduous Forest	0.14241909763 0.14241909763
		7 Deciduous Forest 7 Deciduous Forest	0.58475699788
		7 Deciduous Forest	0.14241909763
		7 Deciduous Forest	0.22239484331
		7 Deciduous Forest	3.24700170784
		7 Deciduous Forest	5.23600440666
		7 Deciduous Forest 7 Deciduous Forest	2.66613193029 8.42751234509
	J.0	- Decidadus i diest	J.721J1ZJ 1 JUJ

Id	gridcode	LAND_COVER	acres
	_	Deciduous Forest	0.44478968666
		Deciduous Forest	0.22239484333
		Deciduous Forest	0.57187118854
		Deciduous Forest Deciduous Forest	0.30365967315 6.79819346064
		Deciduous Forest	3.32447459964
		Deciduous Forest	2.13078536503
1	1020 7	Deciduous Forest	2.31947266168
		Deciduous Forest	0.16027823947
		Deciduous Forest	0.22239484333
		Deciduous Forest Deciduous Forest	3.93589585202 1.34715822262
		Deciduous Forest	19.02333031490
		Deciduous Forest	0.15226422084
1	1047 7	Deciduous Forest	0.76998649200
		Deciduous Forest	0.22239484331
		Deciduous Forest	0.78812971143
		Deciduous Forest Deciduous Forest	1.51017656795 0.44478968661
		Deciduous Forest	2.07800181725
		Deciduous Forest	0.14241909763
		Deciduous Forest	0.22239484333
		Deciduous Forest	0.44478968666
		Deciduous Forest	0.14241909763
		Deciduous Forest Deciduous Forest	0.66718452992 0.05918517348
		Deciduous Forest	0.22239484331
		Deciduous Forest	0.22239484331
-	1140 7	Deciduous Forest	2.71779135346
		Deciduous Forest	3.35270938969
		Deciduous Forest	1.85783818445
		Deciduous Forest Deciduous Forest	43.08313055410 0.22239484333
		Deciduous Forest	0.44478968665
		Deciduous Forest	0.25846325139
1	1169 7	Deciduous Forest	0.28158518310
		Deciduous Forest	0.22239484331
		Deciduous Forest	0.10409179643
		Deciduous Forest Deciduous Forest	0.92780348696 0.14241909763
		Deciduous Forest	0.00492529676
		Deciduous Forest	0.85135525959
2	1202 7	Deciduous Forest	1.59153277519
		Deciduous Forest	0.15226422084
		Deciduous Forest Deciduous Forest	4.63080010033 8.51816500956
		Deciduous Forest	1.08068553767
		Deciduous Forest	0.44478968664
1	1251 7	Deciduous Forest	0.18965619172
		Deciduous Forest	3.66097429643
		Deciduous Forest	0.14241909763
		Deciduous Forest Deciduous Forest	1.11197421661 0.44478968666
		Deciduous Forest	5.45214858081
		Deciduous Forest	0.14241909763
-	1305 7	Deciduous Forest	2.74171142780
		Deciduous Forest	0.20230949355
		Deciduous Forest	3.93056484321
		Deciduous Forest Deciduous Forest	7.95049524591 0.62145744080
		Deciduous Forest	9.21924294292
-	1338 7	Deciduous Forest	2.07800181732
-	1340 7	Deciduous Forest	0.88957937330
		Deciduous Forest	0.22239484333
		Deciduous Forest Deciduous Forest	1.25925531698
		Deciduous Forest Deciduous Forest	1.33436905996 0.44478968663
		Deciduous Forest	0.44478968662
		Deciduous Forest	2.11642200482
		Deciduous Forest	0.22239484331
		Deciduous Forest	0.22239484330
		Deciduous Forest Deciduous Forest	0.44478968664 1.11197421656
		Deciduous Forest Deciduous Forest	1.11197421656
		Deciduous Forest	0.22239484331
		Deciduous Forest	0.15226442272

1439 7 Deciduous Forest 0.1522642273 1431 7 Deciduous Forest 0.1522642273 1449 7 Deciduous Forest 0.223948333 1451 7 Deciduous Forest 0.223948333 1451 7 Deciduous Forest 0.14241909763 1464 7 Deciduous Forest 0.14241909763 1470 7 Deciduous Forest 0.14241909763 1470 7 Deciduous Forest 0.22239484333 1471 7 Deciduous Forest 0.22239484333 1496 7 Deciduous Forest 0.22239484333 1497 7 Deciduous Forest 0.22239484333 1497 7 Deciduous Forest 0.22239484333 1498 7 Deciduous Forest 0.22239484333 1510 7 Deciduous Forest 1.1653239012 1526 7 Deciduous Forest 1.18355157866 1528 7 Deciduous Forest 1.18759317362 1573 7 Deciduous Forest 1.18759317362 1576 7 Deciduous Forest 1.18759317362 1577 8 7 Deciduous Forest 1.18759317362 1590 7 Deciduous Forest 0.14478968666 1590 7 Deciduous Forest 0.1424199763 1590 7 Deciduous Forest 0.15226422084 1594 7 Deciduous Forest 0.15226422084 1694 7 Deciduous Forest 0.15226422084 1695 7 Deciduous Forest 0.15226422084 1600 7 Deciduous Forest 0.1526422084 1600 7 Deciduous Fore	gridcod	e LAND_COVER	acres
1441 7 Deciduous Forest 0.2239484333 1451 7 Deciduous Forest 0.1241909763 1464 7 Deciduous Forest 0.14241909763 1467 7 Deciduous Forest 0.14241909763 1470 7 Deciduous Forest 0.2239484333 1471 7 Deciduous Forest 0.22239484333 1471 7 Deciduous Forest 0.22239484333 1496 7 Deciduous Forest 0.22239484333 1497 7 Deciduous Forest 0.22239484333 1497 7 Deciduous Forest 0.44478968663 1507 7 Deciduous Forest 0.44478968663 1507 7 Deciduous Forest 0.44478968663 1556 7 Deciduous Forest 0.44478968651 1.65239012 1556 7 Deciduous Forest 1.0287488535 1556 7 Deciduous Forest 1.0287488535 1556 7 Deciduous Forest 1.0287488535 1557 7 Deciduous Forest 1.0287488333 1573 7 Deciduous Forest 1.37259117362 1576 7 Deciduous Forest 1.37259117362 1576 7 Deciduous Forest 1.37259117362 1578 7 Deciduous Forest 0.44478968666 1590 7 Deciduous Forest 0.44478968666 1590 7 Deciduous Forest 0.1522642084 1590 7 Deciduous Forest 0.1522642084 1594 7 Deciduous Forest 0.1522642084 1594 7 Deciduous Forest 0.1522642084 1600 7 Deciduous Forest 0.1526	_	_	
1449 7 Deciduous Forest 2.7700666023 1451 7 Deciduous Forest 2.7700666023 1464 7 Deciduous Forest 3.88471221669 1467 7 Deciduous Forest 3.88471221669 1470 7 Deciduous Forest 0.22239484333 1471 7 Deciduous Forest 0.22239484333 1496 7 Deciduous Forest 0.22239484333 1497 7 Deciduous Forest 0.22239484333 1496 7 Deciduous Forest 0.22239484333 1497 7 Deciduous Forest 0.22239484333 1507 7 Deciduous Forest 0.22239484333 1510 7 Deciduous Forest 0.2223948333 1510 7 Deciduous Forest 0.2223948333 1510 7 Deciduous Forest 1.16532390122 1541 7 Deciduous Forest 1.16532390122 1541 7 Deciduous Forest 1.183855157860 1558 7 Deciduous Forest 0.2223948333 1573 7 Deciduous Forest 0.223948333 1573 7 Deciduous Forest 1.37259317362 1576 7 Deciduous Forest 0.223948333 1578 7 Deciduous Forest 0.223948333 1578 7 Deciduous Forest 0.44478968666 1590 7 Deciduous Forest 0.1424199763 1593 7 Deciduous Forest 0.15226422084 1594 7 Deciduous Forest 0.15226422084 1595 7 Deciduous Forest 0.15226422084 1598 7 Deciduous Forest 0.15226422084 1600 7 Deciduous Forest 0.15226422084 1600 7 Deciduous Forest 0.15226422084 1601 7 Deciduous Forest 0.15226422084 1602 7 Deciduous Forest 0.15226422084 1603 7 Deciduous Forest 0.223948333 1600 7 Deciduous Forest 0.223948333 1601 7 Deciduous Forest 0.223948333 1602 7 Deciduous Forest 0.223948333 1603 7 Deciduous Forest 0.223948333 1604 7 Deciduous Forest 0.223948333 1606 7 Deciduous Forest 0.223948333 1607 7 Deciduous Forest 0.223948333 1704 7 Deciduous Forest 0.223948333 1704 7 Deciduous Forest 0.223948333 1704 7 Deciduous Forest 0.223948333 1705 7 Deciduous Forest 0.223948333 1706 7 Deciduous Forest 0.223948333 1707 7 Deciduous Forest 0.223948333 1709 7 Deciduous Forest 0.223948333 1706 7 Deciduous Fo	1431	7 Deciduous Forest	0.15226442273
1451 7 Deciduous Forest	1441	7 Deciduous Forest	0.88957937327
1464 7 Deciduous Forest 3.89471221669 1470 7 Deciduous Forest 3.89471221669 1470 7 Deciduous Forest 0.22239484333 1491 7 Deciduous Forest 0.22239484333 1497 7 Deciduous Forest 0.22239484333 1510 7 Deciduous Forest 0.22239484333 1510 7 Deciduous Forest 0.22239484333 1510 7 Deciduous Forest 1.16532390122 1526 7 Deciduous Forest 1.16532390122 1526 7 Deciduous Forest 1.58355157860 1556 7 Deciduous Forest 0.22239484333 1573 7 Deciduous Forest 0.22239484333 1573 7 Deciduous Forest 0.22239484333 1573 7 Deciduous Forest 0.22339484333 1578 7 Deciduous Forest 0.242394868666 1590 7 Deciduous Forest 0.14241909763 1593 7 Deciduous Forest 0.15226422084 1603 7 Deciduous Forest 0.2223948333 1600 7 Deciduous Forest 0.2223948333 1600 7 Deciduous Forest 0.2223948333 1620 7 Deciduous Forest 0.2223948333 1620 7 Deciduous Forest 0.22239484333 1620 7 Deciduous Forest 0.22239484333 1620 7 Deciduous Forest 0.22239484333 1621 7 Deciduous Forest 0.22239484333 1622 7 Deciduous Forest 0.22239484333 1624 7 Deciduous Forest 0.22239484333 1625 7 Deciduous Forest 0.22239484333 1626 7 Deciduous Forest 0.32664507811 1636 7 Deciduous Forest 0.32664507811 1636 7 Deciduous Forest 0.32664507811 1647 7 Deciduous Forest 0.3246450781 1636 7 Deciduous Forest 0.324394333 1642 7 Deciduous Forest 0.324394333 1642 7 Deciduous Forest 0.3243948333 1642 7 Deciduous Forest 0.3243948333 1656 7 Deciduous Forest 0.3243948333 1751 7 Deciduous Forest 0	1449		
1467 7 Deciduous Forest 0.2239484333 1470 7 Deciduous Forest 0.2239484333 1496 7 Deciduous Forest 0.2239484333 1496 7 Deciduous Forest 0.2239484333 1497 7 Deciduous Forest 0.2239484333 1510 7 Deciduous Forest 0.2239484333 1510 7 Deciduous Forest 1.15632390122 1541 7 Deciduous Forest 1.15632390122 1554 7 Deciduous Forest 1.258612619247 1576 7 Deciduous Forest 1.2587390122 1576 7 Deciduous Forest 1.2587390122 1577 7 Deciduous Forest 1.2587390122 1578 7 Deciduous Forest 1.37259317362 1578 7 Deciduous Forest 1.37259317362 1578 7 Deciduous Forest 1.37259317362 1579 7 Deciduous Forest 1.37259317362 1590 7 Deciduous Forest 1.37259317362 1600 7 Deciduous Forest 1.372594333 1620 7 Deciduous Forest 1.1052245481 1600 7 Deciduous Forest 1.15226422084 1632 7 Deciduous Forest 1.15226422084 1632 7 Deciduous Forest 1.15226422084 1633 7 Deciduous Forest 1.15226422084 1634 7 Deciduous Forest 1.15226422084 1635 7 Deciduous Forest 1.15226422084 1636 7 Deciduous Forest 1.15226422084 1637 7 Deciduous Forest 1.15226422084 1638 7 Deciduous Forest 1.15226422084 1639 7 Deciduous Forest 1.15226422084 1630 7 Deciduous Forest 1.15226422084 1631 7 Deciduous Forest 1.15226422084 1632 7 Deciduous Forest 1.15226422084 1634 7 Deciduous Forest 1.15226422084 1635 7 Deciduous Forest 1.15226422084 1636 7 Deciduous Forest 1.15226422084 1637 7 Deciduous Forest 1.15226422084 1638 7 Deciduous Forest 1.15226422084 1790 7 Deciduous Forest 1.15226422084 1790 7 Deciduous Forest 1.15226422084 1790 7 Deciduous Forest 1.152264337365871 1800			
1470 7 Deciduous Forest 0.2239484333 1496 7 Deciduous Forest 0.2239484333 1496 7 Deciduous Forest 0.2239484333 1496 7 Deciduous Forest 0.44478968661 1507 7 Deciduous Forest 0.2239484333 1510 7 Deciduous Forest 1.16532390122 1526 7 Deciduous Forest 1.16532390122 1526 7 Deciduous Forest 1.16532390122 1531 7 Deciduous Forest 1.16532390122 1541 7 Deciduous Forest 1.16532390122 1541 7 Deciduous Forest 1.16532390122 1556 7 Deciduous Forest 1.16532390122 1557 7 Deciduous Forest 1.16532390122 1577 7 Deciduous Forest 0.2239484333 1577 7 Deciduous Forest 1.1757 7 Deci			
1471 7 Deciduous Forest 0.22239484333 1496 7 Deciduous Forest 0.22239484333 1497 7 Deciduous Forest 0.22239484333 1510 7 Deciduous Forest 0.22239484333 1510 7 Deciduous Forest 1.16532390122 1526 7 Deciduous Forest 1.16532390122 1541 7 Deciduous Forest 1.28355157860 1556 7 Deciduous Forest 1.28355157860 1555 7 Deciduous Forest 1.2835517860 1557 7 Deciduous Forest 1.2835517860 1559 7 Deciduous Forest 0.44478968666 1559 7 Deciduous Forest 0.14241909763 1559 7 Deciduous Forest 0.15226422084 15594 7 Deciduous Forest 0.15226422084 15594 7 Deciduous Forest 1.2845680975 15600 7 Deciduous Forest 1.2845680975 15600 7 Deciduous Forest 1.2856600 7 Deciduous Forest 1.285660 1 Deciduous Forest 1.2856600 1 Deciduous Forest 1.285600			
1496 7 Deciduous Forest 0.2239484330 1497 7 Deciduous Forest 0.44478968661 1507 7 Deciduous Forest 0.2239484331 1510 7 Deciduous Forest 1.16532390122 1526 7 Deciduous Forest 1.16532390122 1541 7 Deciduous Forest 1.16532390122 1541 7 Deciduous Forest 1.16532390122 1556 7 Deciduous Forest 1.58355157860 1556 7 Deciduous Forest 1.58355157860 1558 7 Deciduous Forest 1.37259317362 1573 7 Deciduous Forest 1.37259317362 1576 7 Deciduous Forest 1.37259317362 1577 7 Deciduous Forest 1.37484377933 1578 7 Deciduous Forest 1.344478968666 1590 7 Deciduous Forest 0.14241909763 1590 7 Deciduous Forest 0.14241909763 1593 7 Deciduous Forest 0.1522622084 1594 7 Deciduous Forest 0.1526242084 1595 7 Deciduous Forest 0.152642084 1596 7 Deciduous Forest 0.152642084 1597 7 Deciduous Forest 0.152642084 1603 7 Deciduous Forest 0.22239484333 1600 7 Deciduous Forest 0.22239484333 1600 7 Deciduous Forest 0.22239484333 1620 7 Deciduous Forest 0.22239484333 1620 7 Deciduous Forest 0.22239484333 1621 7 Deciduous Forest 0.22239484333 1622 7 Deciduous Forest 0.22239484333 1623 7 Deciduous Forest 0.22239484333 1624 7 Deciduous Forest 0.22239484333 1625 7 Deciduous Forest 0.22239484333 1626 7 Deciduous Forest 0.22239484333 1627 7 Deciduous Forest 0.39264507811 1627 7 Deciduous Forest 0.39264507811 1637 7 Deciduous Forest 0.39264307811 1647 7 Deciduous Forest 0.39264307811 1647 7 Deciduous Forest 0.39264307811 1647 7 Deciduous Forest 0.39264307811 1658 7 Deciduous Forest 0.39264307811 1669 7 Deciduous Forest 0.39264307811 1679 7 Deciduous Forest 0.39264307811 1680 7 Deciduous Forest 0.39284333 1704 7 Deciduous Forest 0.39284333 1704 7 Deciduous Forest 0.22239484333 1751 7 De			
1497 7 Deciduous Forest			
1510 7 Deciduous Forest			
1526 7 Deciduous Forest 1.0.28746855850 1554 7 Deciduous Forest 1.58855157860 1558 7 Deciduous Forest 1.58355157860 1558 7 Deciduous Forest 1.375737 7 Deciduous Forest 1.375739317362 1576 7 Deciduous Forest 1.93484377933 1578 7 Deciduous Forest 1.93484377933 1578 7 Deciduous Forest 1.93484377933 1578 7 Deciduous Forest 1.9441909763 1599 7 Deciduous Forest 1.5226422084 1599 7 Deciduous Forest 1.5226422084 1594 7 Deciduous Forest 3.25114691706 15926422084 7 Deciduous Forest 3.25114691706 15926 7 Deciduous Forest 3.25114691706 15926 7 Deciduous Forest 3.25114691706 7 Deciduous Forest 1.0.1052455481 1609 7 Deciduous Forest 1.0.1052455481 1609 7 Deciduous Forest 1.0.1052455481 1609 7 Deciduous Forest 1.0.1052455481 1620 7 Deciduous Forest 1.0.15226422083 1621 7 Deciduous Forest 1.0.15226422083 1622 7 Deciduous Forest 1.0.15226422083 1623 7 Deciduous Forest 1.0.15226422083 1624 7 Deciduous Forest 1.0.15226422084 1634 7 Deciduous Forest 1.0.15226422084 1634 7 Deciduous Forest 1.0.15226422084 1634 7 Deciduous Forest 1.0.2239484333 1642 7 Deciduous Forest 1.0.39264507811 1647 7 Deciduous Forest 1.0.39264507811 1647 7 Deciduous Forest 1.0.1241909762 1651 7 Deciduous Forest 1.0.1241909762 1651 7 Deciduous Forest 1.0.1241909762 1666 7 Deciduous Forest 1.0.1648122080 1680 7 Deciduous Forest 1.0.1648122080 1680 7 Deciduous Forest 1.0.1648122080 1680 7 Deciduous Forest 1.0.1666 7 Deciduous Forest 1.0.2239484331 1704 7 Deciduous Forest 1.0.2239484331 1704 7 Deciduous Forest 1.0.2239484331 1704 7 Deciduous Forest 1.0.2239484333 1704 7 Deciduous Forest	1507	7 Deciduous Forest	0.22239484333
1541 7 Deciduous Forest 1.5835517860 1556 7 Deciduous Forest 1.5835517860 1556 7 Deciduous Forest 1.5835517860 1558 7 Deciduous Forest 1.37259317362 1577 7 Deciduous Forest 1.37259317362 1576 7 Deciduous Forest 1.93484377933 1578 7 Deciduous Forest 0.44478968666 1590 7 Deciduous Forest 0.44478968666 1590 7 Deciduous Forest 0.15226422084 1594 7 Deciduous Forest 0.15226422084 1594 7 Deciduous Forest 0.15226422084 1594 7 Deciduous Forest 3.25114691706 1598 7 Deciduous Forest 5.59249680975 16000 7 Deciduous Forest 1.01052455481 1609 7 Deciduous Forest 1.01052455481 1609 7 Deciduous Forest 1.01052455481 1609 7 Deciduous Forest 1.012239484333 1620 7 Deciduous Forest 1.012224642084 1632 7 Deciduous Forest 1.015226422084 1632 7 Deciduous Forest 1.015226422084 1634 7 Deciduous Forest 1.01522642084 1634 7 Deciduous Forest 1.01522642084 1634 7 Deciduous Forest 1.01522642084 1647 7 Deciduous Forest 1.01522642084 1651 7 Deciduous Forest 1.01522642085 1.015226450897 1661 7 Deciduous Forest 1.015226450897 1666 7 Deciduous Forest 1.015226450897 1666 7 Deciduous Forest 1.0152289484333 1666 7 Deciduous Forest 1.015289464333 1704 7 Deciduous Forest 1.015289484333 1704 7 Deciduous Forest 1.015239484333 1704 7 Deciduous Forest 1.02239484333 1704 7 Deciduous Forest 1.022	1510	7 Deciduous Forest	2.56612619247
1556 7 Deciduous Forest 0.22239484333 1573 7 Deciduous Forest 1.37259317362 1576 7 Deciduous Forest 1.37259317362 1576 7 Deciduous Forest 1.93484377933 1578 7 Deciduous Forest 0.4447896666 1590 7 Deciduous Forest 0.14241909763 1593 7 Deciduous Forest 0.15226422084 1594 7 Deciduous Forest 3.25114691706 1598 7 Deciduous Forest 3.25114691706 1598 7 Deciduous Forest 5.59249680975 1600 7 Deciduous Forest 1.01052455481 1600 7 Deciduous Forest 1.01052455481 1600 7 Deciduous Forest 0.2223948333 1620 7 Deciduous Forest 0.2223948333 1620 7 Deciduous Forest 0.2223948333 1620 7 Deciduous Forest 0.2223948333 1621 7 Deciduous Forest 0.2223948333 1622 7 Deciduous Forest 0.15226422084 1633 7 Deciduous Forest 0.15226422084 1634 7 Deciduous Forest 0.2223948333 1642 7 Deciduous Forest 0.2223948333 1642 7 Deciduous Forest 0.2223948333 1642 7 Deciduous Forest 0.2223948333 1644 7 Deciduous Forest 0.2223948333 1640 7 Deciduous Forest 0.2223948333 1641 7 Deciduous Forest 0.2223948333 1642 7 Deciduous Forest 0.2223948333 1644 7 Deciduous Forest 0.2223948333 1651 7 Deciduous Forest 0.2223948333 1662 7 Deciduous Forest 0.2223948333 1663 7 Deciduous Forest 0.223948333 1664 7 Deciduous Forest 0.223948333 1670 7 Deciduous Forest 0.223948333 1704 7 Deciduous Forest 0.2223948333 1705 7 Deciduous Forest 0.2223948333 1706 7 Deciduous Forest 0.2223948333 1707 7 Deciduous Forest 0.2223948333 1709 7 Deciduous Forest 0.2223948333 1700 7 Deciduous Forest 0.2223948333 1701 7 Deciduous Forest 0.2223948333 170223948333 1704 7 Deciduous Forest 0.2223948333 1705 7 Deciduous Forest 0.2223948333 1706 7 Deciduous Forest 0.2223948333 1707 7 Deciduous Forest 0.2223948333 1709 7 Deciduous Forest 0.2223948333 1709 7 Deciduous Forest 0.2223948333 1700 7 Deciduous Forest 0.2223948333 1701 7 Deciduous Forest 0			
1558 7 Deciduous Forest 1.37259317362 1573 7 Deciduous Forest 1.37259317362 1576 7 Deciduous Forest 1.9348437793 1578 7 Deciduous Forest 0.44478968666 1590 7 Deciduous Forest 0.15226422084 1594 7 Deciduous Forest 0.15226422084 1594 7 Deciduous Forest 3.25114691706 1598 7 Deciduous Forest 3.25114691706 1598 7 Deciduous Forest 5.59249680975 1600 7 Deciduous Forest 1.01052455481 1609 7 Deciduous Forest 1.01052455481 1609 7 Deciduous Forest 0.15226422084 1620 7 Deciduous Forest 0.15226422084 1621 7 Deciduous Forest 0.15226422084 1622 7 Deciduous Forest 0.15226422084 1623 7 Deciduous Forest 0.15226422084 1634 7 Deciduous Forest 0.22239484331 1642 7 Deciduous Forest 0.44478968666 1634 7 Deciduous Forest 0.44478968666 1634 7 Deciduous Forest 0.39264507811 1647 7 Deciduous Forest 0.39264507811 1647 7 Deciduous Forest 0.14241909762 1651 7 Deciduous Forest 0.328241266897 1661 7 Deciduous Forest 0.328241266897 1661 7 Deciduous Forest 0.39868301528 1680 7 Deciduous Forest 3.98668301528 1680 7 Deciduous Forest 3.98668301528 1680 7 Deciduous Forest 4.57089714884 1696 7 Deciduous Forest 1.450683122980 1680 7 Deciduous Forest 1.45083122980 1731 7 Deciduous Forest 1.25239484333 1751 7 Deciduous Forest 0.22239484331 1751 7 Deciduous Forest 0.2233948333 1751 7 Deciduous Forest 1.263873765871 1808 7 Deciduous Forest 1.9668556425 1797 7 Deciduous Forest 1.146602938790 1731 7 Deciduous Forest 1.146602938790 17329484333 17404 7 Deciduous Forest 1.146602938790 175293484333 1755 7 Deciduous Forest 1.2239484333 1860 7 Deciduous Forest 1.22			
1573 7 Deciduous Forest 1.93484377933 1576 7 Deciduous Forest 1.93484377933 1578 7 Deciduous Forest 0.44478968666 1590 7 Deciduous Forest 0.14241909763 1593 7 Deciduous Forest 0.15226422084 1594 7 Deciduous Forest 3.25114691706 1598 7 Deciduous Forest 5.59249680975 1600 7 Deciduous Forest 5.59249680975 1600 7 Deciduous Forest 1.01052455818 1609 7 Deciduous Forest 1.01052455818 1609 7 Deciduous Forest 0.22239484333 1620 7 Deciduous Forest 0.22239484333 1621 7 Deciduous Forest 0.22239484333 1622 7 Deciduous Forest 0.15226422083 1623 7 Deciduous Forest 0.15226422084 1634 7 Deciduous Forest 0.15226422084 1634 7 Deciduous Forest 0.22239484333 1642 7 Deciduous Forest 0.22239484333 1642 7 Deciduous Forest 0.22239484333 1644 7 Deciduous Forest 0.22239484333 1645 7 Deciduous Forest 0.22239484333 1646 7 Deciduous Forest 0.39264507811 1647 7 Deciduous Forest 0.39264507811 1647 7 Deciduous Forest 0.39264507811 1651 7 Deciduous Forest 0.322441260897 1661 7 Deciduous Forest 0.322441260897 1661 7 Deciduous Forest 0.328668301528 1672 7 Deciduous Forest 0.4241909762 1680 7 Deciduous Forest 0.4241909763 1680 7 Deciduous Forest 0.42683122980 1680 7 Deciduous Forest 0.42834833 1704 7 Deciduous Forest 0.2239484331 1705 7 Deciduous Forest 0.2239484331 1706 7 Deciduous Forest 0.2239484331 1707 7 Deciduous Forest 0.2239484331 1709 7 Deciduous Forest 0.2239484333 1709 7 Deciduous Forest 0.223948333 1709 7 Deciduous Forest 0.223948333 1709 7 Deciduous Fore			
1576 7 Deciduous Forest			
1578 7 Deciduous Forest			
1590 7 Deciduous Forest 0.14241909763 1593 7 Deciduous Forest 0.15226422084 1594 7 Deciduous Forest 3.25114691706 1598 7 Deciduous Forest 5.59249680975 1600 7 Deciduous Forest 78.74796075330 7 Deciduous Forest 1.01052455481 1609 7 Deciduous Forest 1.01052455481 1609 7 Deciduous Forest 1.01052455481 1609 7 Deciduous Forest 1.01052455481 1620 7 Deciduous Forest 1.015226422083 1621 7 Deciduous Forest 1.015226422084 1632 7 Deciduous Forest 1.015226422084 16332 7 Deciduous Forest 1.015226422084 16334 7 Deciduous Forest 1.015226422084 1634 1639 1639 1639 1639 1639 1639 1639 1639			
1594 7 Deciduous Forest 3.25114691706 1598 7 Deciduous Forest 5.59249680975 1600 7 Deciduous Forest 7.874796075330 1603 7 Deciduous Forest 1.01052455481 1609 7 Deciduous Forest 0.22239484333 1620 7 Deciduous Forest 0.15226422083 1621 7 Deciduous Forest 0.15226422084 1632 7 Deciduous Forest 0.15226422084 1632 7 Deciduous Forest 0.14248968664 1634 7 Deciduous Forest 0.22239484333 1642 7 Deciduous Forest 0.39264507811 1647 7 Deciduous Forest 0.142419090762 1651 7 Deciduous Forest 3.28668301528 1661 7 Deciduous Forest 3.98668301528 1672 7 Deciduous Forest 3.98668301528 1672 7 Deciduous Forest 4.38215044116 1696 7 Deciduous Forest 4.38215044116 1697 7 Deciduous Forest 4.38215044116 1698 7 Deciduous Forest 0.22239484331			
1598 7 Deciduous Forest 5.59249680975 1600 7 Deciduous Forest 78.74796075330 1603 7 Deciduous Forest 1.01052455481 1609 7 Deciduous Forest 0.22239484333 1620 7 Deciduous Forest 0.15226422083 1621 7 Deciduous Forest 0.15226422084 1632 7 Deciduous Forest 0.44478968664 1632 7 Deciduous Forest 0.22239484333 1642 7 Deciduous Forest 0.22239484333 1647 7 Deciduous Forest 0.39264507811 1647 7 Deciduous Forest 0.14241909762 1651 7 Deciduous Forest 3.28241266897 1661 7 Deciduous Forest 3.28668301528 1672 7 Deciduous Forest 2.40583122980 1672 7 Deciduous Forest 4.57098714884 1696 7 Deciduous Forest 4.38215044116 1698 7 Deciduous Forest 0.2239484331 1704 7 Deciduous Forest 0.2239484331 1751 7 Deciduous Forest 0.2239484331	1593	7 Deciduous Forest	0.15226422084
1600 7 Deciduous Forest 78.74796075330 1603 7 Deciduous Forest 1.01052455481 1609 7 Deciduous Forest 0.22239484331 1620 7 Deciduous Forest 0.15226422084 1621 7 Deciduous Forest 0.2239484331 1625 7 Deciduous Forest 0.15226422084 1632 7 Deciduous Forest 0.44478968664 1634 7 Deciduous Forest 0.22239484333 1642 7 Deciduous Forest 0.39264507811 1647 7 Deciduous Forest 0.14241909762 1651 7 Deciduous Forest 3.28241266897 1661 7 Deciduous Forest 3.28668301528 1662 7 Deciduous Forest 2.25589641752 1663 7 Deciduous Forest 4.57098714884 1669 7 Deciduous Forest 4.57098714884 1680 7 Deciduous Forest 4.38215044116 1698 7 Deciduous Forest 0.2239484333 1704 7 Deciduous Forest 0.28434333 1704 7 Deciduous Forest 0.28197048745 </td <td>1594</td> <td>7 Deciduous Forest</td> <td>3.25114691706</td>	1594	7 Deciduous Forest	3.25114691706
1603 7 Deciduous Forest 0.22239484333 1609 7 Deciduous Forest 0.15226422083 1620 7 Deciduous Forest 0.15226422084 1621 7 Deciduous Forest 0.22239484331 1625 7 Deciduous Forest 0.15226422084 1632 7 Deciduous Forest 0.44478968664 1634 7 Deciduous Forest 0.22239484333 1642 7 Deciduous Forest 0.39264507811 1647 7 Deciduous Forest 0.14241909762 1651 7 Deciduous Forest 3.28241266897 1661 7 Deciduous Forest 2.55589641752 1666 7 Deciduous Forest 3.98668301528 1672 7 Deciduous Forest 2.4068312298 1680 7 Deciduous Forest 4.38215044116 1698 7 Deciduous Forest 0.22239484333 1704 7 Deciduous Forest 0.222394843318 1751 7 Deciduous Forest 0.222394843318 1751 7 Deciduous Forest 0.2239484331 1751 7 Deciduous Forest 0.2239484331			
1609 7 Deciduous Forest 0.22239484333 1620 7 Deciduous Forest 0.15226422083 1621 7 Deciduous Forest 0.22239484331 1625 7 Deciduous Forest 0.15226422084 1632 7 Deciduous Forest 0.44478968664 1634 7 Deciduous Forest 0.22239484333 1642 7 Deciduous Forest 0.39264507811 1647 7 Deciduous Forest 0.14241909762 1651 7 Deciduous Forest 2.5589641752 1661 7 Deciduous Forest 2.5589641752 1666 7 Deciduous Forest 2.5589641752 1672 7 Deciduous Forest 2.40683122980 1680 7 Deciduous Forest 4.57098714884 1696 7 Deciduous Forest 4.57098714884 1698 7 Deciduous Forest 0.22239484333 1704 7 Deciduous Forest 0.233484333 1704 7 Deciduous Forest 0.2339484333 1704 7 Deciduous Forest 0.2239484333 1705 7 Deciduous Forest 0.22239484333			
1620 7 Deciduous Forest 0.15226422083 1621 7 Deciduous Forest 0.22239484331 1625 7 Deciduous Forest 0.15226422084 1632 7 Deciduous Forest 0.44478968664 1634 7 Deciduous Forest 0.39264507811 1647 7 Deciduous Forest 0.14241909762 1651 7 Deciduous Forest 3.28241266897 1661 7 Deciduous Forest 2.55589641752 1666 7 Deciduous Forest 3.98668301528 1672 7 Deciduous Forest 2.40683122980 1680 7 Deciduous Forest 4.57098714884 1696 7 Deciduous Forest 4.38215044116 1698 7 Deciduous Forest 0.22239484333 1704 7 Deciduous Forest 0.22239484333 1704 7 Deciduous Forest 2.08197048745 1782 7 Deciduous Forest 2.08197048745 1782 7 Deciduous Forest 2.08197048745 1782 7 Deciduous Forest 1.0868556425 1797 7 Deciduous Forest 1.082873765871			
1621 7 Deciduous Forest 0.22239484331 1625 7 Deciduous Forest 0.15226422084 1632 7 Deciduous Forest 0.44478968664 1634 7 Deciduous Forest 0.22239484333 1642 7 Deciduous Forest 0.39264507811 1647 7 Deciduous Forest 0.14241909762 1651 7 Deciduous Forest 3.28241266897 1661 7 Deciduous Forest 2.55589641752 1666 7 Deciduous Forest 3.98668301528 1672 7 Deciduous Forest 2.40683122980 1680 7 Deciduous Forest 4.57098714884 1696 7 Deciduous Forest 4.38215044116 1698 7 Deciduous Forest 0.2239484333 1704 7 Deciduous Forest 0.2239484333 1704 7 Deciduous Forest 2.23194843318 1751 7 Deciduous Forest 2.08197048745 1782 7 Deciduous Forest 2.08197048745 1783 7 Deciduous Forest 1.9668256425 1797 7 Deciduous Forest 1.2602938790 </td <td></td> <td></td> <td></td>			
1625 7 Deciduous Forest 0.15226422084 1632 7 Deciduous Forest 0.44478968664 1634 7 Deciduous Forest 0.22239484333 1642 7 Deciduous Forest 0.39264507811 1647 7 Deciduous Forest 0.14241909762 1651 7 Deciduous Forest 2.55589641752 1661 7 Deciduous Forest 2.55589641752 1666 7 Deciduous Forest 2.55589641752 1667 7 Deciduous Forest 2.40683122980 1680 7 Deciduous Forest 4.57098714884 1696 7 Deciduous Forest 4.57098714884 1696 7 Deciduous Forest 4.57098714884 1698 7 Deciduous Forest 4.2239484333 1704 7 Deciduous Forest 0.2239484331 1704 7 Deciduous Forest 2.2239484331 1731 7 Deciduous Forest 2.2239484331 1782 7 Deciduous Forest 2.08197048745 1782 7 Deciduous Forest 1.9668556425 1797 7 Deciduous Forest 1.14660293879 <td></td> <td></td> <td></td>			
1632 7 Deciduous Forest 0.22239484333 1642 7 Deciduous Forest 0.39264507811 1647 7 Deciduous Forest 0.39264507811 1647 7 Deciduous Forest 0.14241909762 1651 7 Deciduous Forest 2.55588641752 1661 7 Deciduous Forest 3.98668301528 1662 7 Deciduous Forest 2.40683122980 1680 7 Deciduous Forest 4.57098714884 1696 7 Deciduous Forest 4.38215044116 1698 7 Deciduous Forest 0.22239484333 1704 7 Deciduous Forest 0.283657623009 1731 7 Deciduous Forest 2.08197048745 1782 7 Deciduous Forest 0.22239484331 1751 7 Deciduous Forest 0.22239484331 1751 7 Deciduous Forest 0.22239484331 1751 7 Deciduous Forest 1.9668556425 1797 7 Deciduous Forest 1.9668556425 1797 7 Deciduous Forest 1.262373765871 1808 7 Deciduous Forest 0.75145833923			
1642 7 Deciduous Forest 0.39264507811 1647 7 Deciduous Forest 0.14241909762 1651 7 Deciduous Forest 3.28241266897 1661 7 Deciduous Forest 2.55589641752 1666 7 Deciduous Forest 3.98668301528 1672 7 Deciduous Forest 2.40683122980 1680 7 Deciduous Forest 4.38215044116 1698 7 Deciduous Forest 0.22239484333 1704 7 Deciduous Forest 0.83657623009 1731 7 Deciduous Forest 2.08197048745 1782 7 Deciduous Forest 0.222394843318 1751 7 Deciduous Forest 0.22239484331 1783 7 Deciduous Forest 1.96685556425 1797 7 Deciduous Forest 1.146602938790 1807 7 Deciduous Forest 2.62373765871 1808 7 Deciduous Forest 0.14241909763 1835 7 Deciduous Forest 0.22239484333 1841 7 Deciduous Forest 0.22239484333 1861 7 Deciduous Forest 0.22239484333			
1647 7 Deciduous Forest 3.28241266897 1651 7 Deciduous Forest 3.28241266897 1661 7 Deciduous Forest 2.55589641752 1666 7 Deciduous Forest 3.98668301528 1672 7 Deciduous Forest 2.40683122980 1680 7 Deciduous Forest 4.57098714884 1696 7 Deciduous Forest 4.38215044116 1698 7 Deciduous Forest 0.2239484333 1704 7 Deciduous Forest 0.83657623009 1731 7 Deciduous Forest 2.08197048745 1782 7 Deciduous Forest 0.22239484331 1751 7 Deciduous Forest 0.22239484331 1752 7 Deciduous Forest 1.96685556425 1797 7 Deciduous Forest 1.96685556425 1797 7 Deciduous Forest 1.146602938790 1807 7 Deciduous Forest 2.62373765871 1808 7 Deciduous Forest 0.14241909763 1835 7 Deciduous Forest 0.14241909763 1835 7 Deciduous Forest 0.22239484333	1634	7 Deciduous Forest	0.22239484333
1651 7 Deciduous Forest 2.55589641752 1661 7 Deciduous Forest 2.55589641752 1666 7 Deciduous Forest 3.98668301528 1672 7 Deciduous Forest 2.40683122980 1680 7 Deciduous Forest 4.57098714884 1696 7 Deciduous Forest 4.38215044116 1698 7 Deciduous Forest 0.22239484333 1704 7 Deciduous Forest 0.83657623009 1731 7 Deciduous Forest 2.22394843318 1751 7 Deciduous Forest 0.22239484331 1782 7 Deciduous Forest 1.9668556425 1797 7 Deciduous Forest 1.96685566425 1797 7 Deciduous Forest 1.96685566425 1797 7 Deciduous Forest 1.146602938790 1807 7 Deciduous Forest 1.146602938790 1807 7 Deciduous Forest 1.146602938790 1808 7 Deciduous Forest 0.14241909763 1835 7 Deciduous Forest 0.14241909763 1835 7 Deciduous Forest 0.22239484333	1642	7 Deciduous Forest	0.39264507811
1661 7 Deciduous Forest 3.98668301528 1672 7 Deciduous Forest 3.98668301528 1672 7 Deciduous Forest 2.40683122980 1680 7 Deciduous Forest 4.57098714884 1696 7 Deciduous Forest 4.38215044116 1698 7 Deciduous Forest 0.22239484333 1704 7 Deciduous Forest 0.83657623009 1731 7 Deciduous Forest 2.08197048745 1782 7 Deciduous Forest 2.08197048745 1782 7 Deciduous Forest 0.22239484331 1783 7 Deciduous Forest 1.96685556425 1797 7 Deciduous Forest 1.96685556425 1797 7 Deciduous Forest 2.62373765871 1807 7 Deciduous Forest 2.62373765871 1808 7 Deciduous Forest 0.14241909763 1835 7 Deciduous Forest 0.14241909763 1835 7 Deciduous Forest 0.22239484333 1841 7 Deciduous Forest 0.22239484333 1841 7 Deciduous Forest 0.22239484331			
1666 7 Deciduous Forest 3.98668301528 1672 7 Deciduous Forest 2.40683122980 1680 7 Deciduous Forest 4.57098714884 1696 7 Deciduous Forest 4.38215044116 1698 7 Deciduous Forest 0.22239484333 1704 7 Deciduous Forest 0.83657623009 1731 7 Deciduous Forest 2.08197048745 1782 7 Deciduous Forest 0.22239484331 1781 7 Deciduous Forest 0.2223948433 1782 7 Deciduous Forest 0.2223948433 1783 7 Deciduous Forest 1.96685556425 1797 7 Deciduous Forest 1.1.46602938790 1807 7 Deciduous Forest 2.62373765871 1808 7 Deciduous Forest 0.14241909763 1835 7 Deciduous Forest 0.14241909763 1835 7 Deciduous Forest 0.22239484333 1841 7 Deciduous Forest 0.22239484333 1861 7 Deciduous Forest 0.22239484333 1861 7 Deciduous Forest 0.28361601292			
1672 7 Deciduous Forest 2.40683122980 1680 7 Deciduous Forest 4.57098714884 1696 7 Deciduous Forest 4.38215044116 1698 7 Deciduous Forest 0.22239484333 1704 7 Deciduous Forest 0.83657623009 1731 7 Deciduous Forest 2.22394843318 1751 7 Deciduous Forest 2.08197048745 1782 7 Deciduous Forest 0.22239484332 1783 7 Deciduous Forest 1.96685556425 1797 7 Deciduous Forest 1.46602938790 1807 7 Deciduous Forest 2.62373765871 1808 7 Deciduous Forest 2.62373765871 1808 7 Deciduous Forest 0.14241909763 1835 7 Deciduous Forest 0.22239484333 1841 7 Deciduous Forest 0.22239484333 1841 7 Deciduous Forest 0.22239484333 1880 7 Deciduous Forest 0.22239484333 1880 7 Deciduous Forest 0.28361601292 1907 7 Deciduous Forest 0.28361601292			
1680 7 Deciduous Forest 4.57098714884 1696 7 Deciduous Forest 4.38215044116 1698 7 Deciduous Forest 0.22239484333 1704 7 Deciduous Forest 0.83657623009 1731 7 Deciduous Forest 2.22394843318 1751 7 Deciduous Forest 2.08197048745 1782 7 Deciduous Forest 0.22239484332 1783 7 Deciduous Forest 1.96685556425 1797 7 Deciduous Forest 1.1.46602938790 1807 7 Deciduous Forest 2.62373765871 1808 7 Deciduous Forest 2.62373765871 1808 7 Deciduous Forest 2.75145833923 1815 7 Deciduous Forest 0.14241909763 1835 7 Deciduous Forest 0.22239484333 1841 7 Deciduous Forest 0.22239484333 1861 7 Deciduous Forest 0.22239484333 1861 7 Deciduous Forest 0.22239484333 1861 7 Deciduous Forest 0.22239484333 1875 7 Deciduous Forest 0.22239484333			
1696 7 Deciduous Forest 4.38215044116 1698 7 Deciduous Forest 0.22239484333 1704 7 Deciduous Forest 0.83657623009 1731 7 Deciduous Forest 2.22394843318 1751 7 Deciduous Forest 2.08197048745 1782 7 Deciduous Forest 0.22239484332 1783 7 Deciduous Forest 1.96685556425 1797 7 Deciduous Forest 1.96685556425 1797 7 Deciduous Forest 2.62373765871 1808 7 Deciduous Forest 2.62373765871 1808 7 Deciduous Forest 2.75145833923 1815 7 Deciduous Forest 0.1424190763 1835 7 Deciduous Forest 0.22239484333 1841 7 Deciduous Forest 0.22239484333 1861 7 Deciduous Forest 0.22239484333 1880 7 Deciduous Forest 0.8361601292 1907 7 Deciduous Forest 0.22239484333 1951 7 Deciduous Forest 0.22239484333 1951 7 Deciduous Forest 0.22239484333			
1698 7 Deciduous Forest 0.22239484333 1704 7 Deciduous Forest 0.83657623009 1731 7 Deciduous Forest 2.22394843318 1751 7 Deciduous Forest 2.08197048745 1782 7 Deciduous Forest 0.22239484332 1783 7 Deciduous Forest 1.9668556425 1797 7 Deciduous Forest 11.46602938790 1807 7 Deciduous Forest 2.62373765871 1808 7 Deciduous Forest 2.75145833923 1815 7 Deciduous Forest 0.14241909763 1835 7 Deciduous Forest 0.22239484333 1841 7 Deciduous Forest 0.22239484333 1861 7 Deciduous Forest 0.22239484333 1880 7 Deciduous Forest 0.2239484333 1880 7 Deciduous Forest 0.22239484331 1880 7 Deciduous Forest 0.22239484333 1951 7 Deciduous Forest 0.22239484333 1951 7 Deciduous Forest 0.22239484333 1951 7 Deciduous Forest 0.22239484333			
1731 7 Deciduous Forest 2.22394843318 1751 7 Deciduous Forest 2.08197048745 1782 7 Deciduous Forest 0.22239484332 1783 7 Deciduous Forest 1.96685556425 1797 7 Deciduous Forest 11.46602938790 1807 7 Deciduous Forest 2.62373765871 1808 7 Deciduous Forest 2.75145833923 1815 7 Deciduous Forest 0.14241909763 1835 7 Deciduous Forest 0.22239484333 1841 7 Deciduous Forest 0.22239484333 1861 7 Deciduous Forest 0.22239484333 1880 7 Deciduous Forest 0.28361601292 1907 7 Deciduous Forest 0.24357572567 1928 7 Deciduous Forest 0.24357572567 1928 7 Deciduous Forest 0.22239484333 1951 7 Deciduous Forest 0.22239484333 1955 7 Deciduous Forest 0.22239484333 1955 7 Deciduous Forest 0.22239484333 1976 7 Deciduous Forest 0.22239484333			
1751 7 Deciduous Forest 2.08197048745 1782 7 Deciduous Forest 0.22239484332 1783 7 Deciduous Forest 1.96685556425 1797 7 Deciduous Forest 2.62373765871 1807 7 Deciduous Forest 2.62373765871 1808 7 Deciduous Forest 2.75145833923 1815 7 Deciduous Forest 0.14241909763 1835 7 Deciduous Forest 0.22239484333 1841 7 Deciduous Forest 0.22239484333 1861 7 Deciduous Forest 0.22239484331 1880 7 Deciduous Forest 0.8361601292 1907 7 Deciduous Forest 0.8361601292 1907 7 Deciduous Forest 0.44357572567 1928 7 Deciduous Forest 0.22239484333 1951 7 Deciduous Forest 0.22239484333 1955 7 Deciduous Forest 0.22239484333 1955 7 Deciduous Forest 0.22239484333 1976 7 Deciduous Forest 0.22239484333 1976 7 Deciduous Forest 0.22239484333 1976 7 Deciduous Forest 0.88334037323 </td <td>1704</td> <td>7 Deciduous Forest</td> <td>0.83657623009</td>	1704	7 Deciduous Forest	0.83657623009
1782 7 Deciduous Forest 0.22239484332 1783 7 Deciduous Forest 1.96685556425 1797 7 Deciduous Forest 11.46602938790 1807 7 Deciduous Forest 2.62373765871 1808 7 Deciduous Forest 2.75145833923 1815 7 Deciduous Forest 0.14241909763 1835 7 Deciduous Forest 0.22239484333 1841 7 Deciduous Forest 0.22239484333 1861 7 Deciduous Forest 0.22239484331 1880 7 Deciduous Forest 0.88361601292 1907 7 Deciduous Forest 0.88361601292 1907 7 Deciduous Forest 0.22239484331 1950 7 Deciduous Forest 0.22239484330 1951 7 Deciduous Forest 0.66718452997 1953 7 Deciduous Forest 0.22239484333 1955 7 Deciduous Forest 18.15696017400 1974 7 Deciduous Forest 1.77656613094 2003 7 Deciduous Forest 0.22239484333 1976 7 Deciduous Forest 0.8834037323	1731	7 Deciduous Forest	2.22394843318
1783 7 Deciduous Forest 1.96685556425 1797 7 Deciduous Forest 11.46602938790 1807 7 Deciduous Forest 2.62373765871 1808 7 Deciduous Forest 2.75145833923 1815 7 Deciduous Forest 0.14241909763 1835 7 Deciduous Forest 0.22239484333 1841 7 Deciduous Forest 0.24239484333 1861 7 Deciduous Forest 0.22239484333 1880 7 Deciduous Forest 0.88361601292 1907 7 Deciduous Forest 0.88361601292 1907 7 Deciduous Forest 0.2687987859 1920 7 Deciduous Forest 0.2687987859 1928 7 Deciduous Forest 0.26087987859 1928 7 Deciduous Forest 0.22239484330 1951 7 Deciduous Forest 0.22239484333 1955 7 Deciduous Forest 18.15696017400 1974 7 Deciduous Forest 0.22239484333 1976 7 Deciduous Forest 0.88334037323 2003 7 Deciduous Forest 0.88334037323 2009 7 Deciduous Forest 0.92669674810			
1797 7 Deciduous Forest 11.46602938790 1807 7 Deciduous Forest 2.62373765871 1808 7 Deciduous Forest 2.75145833923 1815 7 Deciduous Forest 0.14241909763 1835 7 Deciduous Forest 0.22239484333 1841 7 Deciduous Forest 0.22239484333 1861 7 Deciduous Forest 0.22239484331 1880 7 Deciduous Forest 0.88361601292 1907 7 Deciduous Forest 0.88361601292 1907 7 Deciduous Forest 0.22239484331 1920 7 Deciduous Forest 0.22239484330 1951 7 Deciduous Forest 0.22239484333 1951 7 Deciduous Forest 0.66718452997 1953 7 Deciduous Forest 0.22239484333 1955 7 Deciduous Forest 0.22239484333 1976 7 Deciduous Forest 0.22239484333 1976 7 Deciduous Forest 0.88334037323 2003 7 Deciduous Forest 0.88334037323 2009 7 Deciduous Forest 0.22239484333			
1807 7 Deciduous Forest 2.62373765871 1808 7 Deciduous Forest 2.75145833923 1815 7 Deciduous Forest 0.14241909763 1835 7 Deciduous Forest 0.22239484333 1841 7 Deciduous Forest 0.44478968666 1848 7 Deciduous Forest 0.22239484331 1860 7 Deciduous Forest 0.88361601292 1907 7 Deciduous Forest 0.88361601292 1907 7 Deciduous Forest 0.44357572567 1928 7 Deciduous Forest 0.22239484330 1951 7 Deciduous Forest 0.66718452997 1953 7 Deciduous Forest 0.22239484333 1955 7 Deciduous Forest 18.15696017400 1974 7 Deciduous Forest 0.22239484333 1976 7 Deciduous Forest 0.22239484333 1976 7 Deciduous Forest 0.88334037323 2009 7 Deciduous Forest 0.88334037323 2009 7 Deciduous Forest 0.22239484333 2073 7 Deciduous Forest 0.92669674810			
1808 7 Deciduous Forest 2.75145833923 1815 7 Deciduous Forest 0.14241909763 1835 7 Deciduous Forest 0.22239484333 1841 7 Deciduous Forest 0.44478968666 1848 7 Deciduous Forest 0.22239484331 1880 7 Deciduous Forest 0.88361601292 1907 7 Deciduous Forest 2.56087987859 1920 7 Deciduous Forest 0.44357572567 1928 7 Deciduous Forest 0.22239484330 1951 7 Deciduous Forest 0.66718452997 1953 7 Deciduous Forest 0.22239484333 1955 7 Deciduous Forest 18.15696017400 1974 7 Deciduous Forest 0.22239484333 1976 7 Deciduous Forest 0.22239484333 1976 7 Deciduous Forest 0.88334037323 2009 7 Deciduous Forest 0.88334037323 2009 7 Deciduous Forest 0.88334037323 2007 7 Deciduous Forest 0.92669674810 2028 7 Deciduous Forest 0.92669674810			
1815 7 Deciduous Forest 0.14241909763 1835 7 Deciduous Forest 0.22239484333 1841 7 Deciduous Forest 0.44478968666 1848 7 Deciduous Forest 0.22239484333 1861 7 Deciduous Forest 0.88361601292 1907 7 Deciduous Forest 2.56087987859 1920 7 Deciduous Forest 0.44357572567 1928 7 Deciduous Forest 0.22239484330 1951 7 Deciduous Forest 0.66718452997 1953 7 Deciduous Forest 0.22239484333 1955 7 Deciduous Forest 18.15696017400 1974 7 Deciduous Forest 0.22239484333 1976 7 Deciduous Forest 1.77656613094 2003 7 Deciduous Forest 0.88334037323 2009 7 Deciduous Forest 1.32915668075 2027 7 Deciduous Forest 0.92669674810 2048 7 Deciduous Forest 0.92669674810 2048 7 Deciduous Forest 0.98617488079 2087 7 Deciduous Forest 0.98617488079 2087 7 Deciduous Forest 0.98617488079			
1841 7 Deciduous Forest 0.44478968666 1848 7 Deciduous Forest 0.22239484333 1861 7 Deciduous Forest 0.88361601292 1907 7 Deciduous Forest 0.88361601292 1907 7 Deciduous Forest 0.2687987859 1920 7 Deciduous Forest 0.44357572567 1928 7 Deciduous Forest 0.22239484330 1951 7 Deciduous Forest 0.22239484333 1955 7 Deciduous Forest 18.15696017400 1974 7 Deciduous Forest 0.22239484333 1976 7 Deciduous Forest 0.22239484333 1976 7 Deciduous Forest 0.88334037323 2009 7 Deciduous Forest 0.88334037323 2009 7 Deciduous Forest 4.29668140894 2028 7 Deciduous Forest 0.92669674810 2048 7 Deciduous Forest 0.22239484333 2073 7 Deciduous Forest 0.98617488079 2087 7 Deciduous Forest 0.98617488079 2087 7 Deciduous Forest 0.98617488079 2087 7 Deciduous Forest 0.995769890773			
1848 7 Deciduous Forest 0.22239484333 1861 7 Deciduous Forest 0.22239484331 1880 7 Deciduous Forest 0.88361601292 1907 7 Deciduous Forest 2.56087987859 1920 7 Deciduous Forest 0.44357572567 1928 7 Deciduous Forest 0.22239484330 1951 7 Deciduous Forest 0.66718452997 1953 7 Deciduous Forest 0.22239484333 1955 7 Deciduous Forest 18.15696017400 1974 7 Deciduous Forest 0.22239484333 1976 7 Deciduous Forest 1.77656613094 2003 7 Deciduous Forest 0.88334037323 2009 7 Deciduous Forest 1.32915668075 2027 7 Deciduous Forest 4.29668140894 2028 7 Deciduous Forest 0.92669674810 2048 7 Deciduous Forest 0.92669674810 2048 7 Deciduous Forest 0.98617488079 2087 7 Deciduous Forest 0.98617488079 2087 7 Deciduous Forest 0.995769890773 2110 7 Deciduous Forest 0.22239484333	1835	7 Deciduous Forest	0.22239484333
1861 7 Deciduous Forest 0.22239484331 1880 7 Deciduous Forest 0.88361601292 1907 7 Deciduous Forest 2.56087987859 1920 7 Deciduous Forest 0.44357572567 1928 7 Deciduous Forest 0.22239484330 1951 7 Deciduous Forest 0.66718452997 1953 7 Deciduous Forest 0.22239484333 1955 7 Deciduous Forest 18.15696017400 1974 7 Deciduous Forest 0.22239484333 1976 7 Deciduous Forest 1.77656613094 2003 7 Deciduous Forest 0.88334037323 2009 7 Deciduous Forest 1.32915668075 2027 7 Deciduous Forest 4.29668140894 2028 7 Deciduous Forest 0.92669674810 2048 7 Deciduous Forest 0.92669674810 2048 7 Deciduous Forest 0.98617488079 2087 7 Deciduous Forest 9.95769890773 2110 7 Deciduous Forest 1.33436905986 2158 7 Deciduous Forest 0.22239484333 2203 7 Deciduous Forest 0.22239484333	1841	7 Deciduous Forest	0.44478968666
1880 7 Deciduous Forest 0.88361601292 1907 7 Deciduous Forest 2.56087987859 1920 7 Deciduous Forest 0.44357572567 1928 7 Deciduous Forest 0.22239484330 1951 7 Deciduous Forest 0.66718452997 1953 7 Deciduous Forest 0.22239484333 1955 7 Deciduous Forest 18.15696017400 1974 7 Deciduous Forest 0.22239484333 1976 7 Deciduous Forest 1.77656613094 2003 7 Deciduous Forest 0.88334037323 2009 7 Deciduous Forest 1.32915668075 2027 7 Deciduous Forest 4.29668140894 2028 7 Deciduous Forest 0.92669674810 2048 7 Deciduous Forest 0.92239484333 2073 7 Deciduous Forest 0.98617488079 2087 7 Deciduous Forest 9.95769890773 2110 7 Deciduous Forest 1.33436905986 2158 7 Deciduous Forest 0.22239484333 2203 7 Deciduous Forest 3.59629818740 407 15 Emergent Herbaceuous Wetlands 2.1492445	1848	7 Deciduous Forest	0.22239484333
1907 7 Deciduous Forest 2.56087987859 1920 7 Deciduous Forest 0.44357572567 1928 7 Deciduous Forest 0.22239484330 1951 7 Deciduous Forest 0.66718452997 1953 7 Deciduous Forest 0.22239484333 1955 7 Deciduous Forest 18.15696017400 1974 7 Deciduous Forest 0.22239484333 1976 7 Deciduous Forest 1.77656613094 2003 7 Deciduous Forest 0.88334037323 2009 7 Deciduous Forest 1.32915668075 2027 7 Deciduous Forest 4.29668140894 2028 7 Deciduous Forest 0.92669674810 2048 7 Deciduous Forest 0.22239484333 2073 7 Deciduous Forest 0.98617488079 2087 7 Deciduous Forest 0.98617488079 2087 7 Deciduous Forest 9.95769890773 2110 7 Deciduous Forest 1.33436905986 2158 7 Deciduous Forest 0.22239484333 2203 7 Deciduous Forest 3.59629818740 407 15 Emergent Herbaceuous Wetlands 2.1492445			
1920 7 Deciduous Forest 0.44357572567 1928 7 Deciduous Forest 0.22239484330 1951 7 Deciduous Forest 0.66718452997 1953 7 Deciduous Forest 0.22239484333 1955 7 Deciduous Forest 18.15696017400 1974 7 Deciduous Forest 0.22239484333 1976 7 Deciduous Forest 1.77656613094 2003 7 Deciduous Forest 0.88334037323 2009 7 Deciduous Forest 1.32915668075 2027 7 Deciduous Forest 4.29668140894 2028 7 Deciduous Forest 0.92669674810 2048 7 Deciduous Forest 0.22239484333 2073 7 Deciduous Forest 0.98617488079 2087 7 Deciduous Forest 9.95769890773 2110 7 Deciduous Forest 1.33436905986 2158 7 Deciduous Forest 0.22239484333 2203 7 Deciduous Forest 0.22239484333 2203 7 Deciduous Forest 3.59629818740 407 15 Emergent Herbaceuous Wetlands 2.14924456518			
1928 7 Deciduous Forest 0.22239484330 1951 7 Deciduous Forest 0.66718452997 1953 7 Deciduous Forest 0.22239484333 1955 7 Deciduous Forest 18.15696017400 1974 7 Deciduous Forest 0.22239484333 1976 7 Deciduous Forest 1.77656613094 2003 7 Deciduous Forest 0.88334037323 2009 7 Deciduous Forest 1.32915668075 2027 7 Deciduous Forest 4.29668140894 2028 7 Deciduous Forest 0.92669674810 2048 7 Deciduous Forest 0.22239484333 2073 7 Deciduous Forest 0.98617488079 2087 7 Deciduous Forest 9.95769890773 2110 7 Deciduous Forest 1.33436905986 2158 7 Deciduous Forest 0.22239484333 2203 7 Deciduous Forest 0.22239484333 2203 7 Deciduous Forest 3.59629818740 407 15 Emergent Herbaceuous Wetlands 2.14924456518			
1951 7 Deciduous Forest 0.66718452997 1953 7 Deciduous Forest 0.22239484333 1955 7 Deciduous Forest 18.15696017400 1974 7 Deciduous Forest 0.22239484333 1976 7 Deciduous Forest 1.77656613094 2003 7 Deciduous Forest 0.88334037323 2009 7 Deciduous Forest 1.32915668075 2027 7 Deciduous Forest 4.29668140894 2028 7 Deciduous Forest 0.92669674810 2048 7 Deciduous Forest 0.22239484333 2073 7 Deciduous Forest 4.10429618683 2084 7 Deciduous Forest 9.95769890773 2110 7 Deciduous Forest 1.33436905986 2158 7 Deciduous Forest 0.22239484333 2203 7 Deciduous Forest 0.22239484333 2203 7 Deciduous Forest 3.59629818740 407 15 Emergent Herbaceuous Wetlands 2.14924456518			
1953 7 Deciduous Forest 0.22239484333 1955 7 Deciduous Forest 18.15696017400 1974 7 Deciduous Forest 0.22239484333 1976 7 Deciduous Forest 1.77656613094 2003 7 Deciduous Forest 0.88334037323 2009 7 Deciduous Forest 1.32915668075 2027 7 Deciduous Forest 4.29668140894 2028 7 Deciduous Forest 0.92669674810 2048 7 Deciduous Forest 0.22239484333 2073 7 Deciduous Forest 4.10429618683 2084 7 Deciduous Forest 0.98617488079 2087 7 Deciduous Forest 9.95769890773 2110 7 Deciduous Forest 1.33436905986 2158 7 Deciduous Forest 0.22239484333 2203 7 Deciduous Forest 3.59629818740 407 15 Emergent Herbaceuous Wetlands 2.14924456518			
1974 7 Deciduous Forest 0.22239484333 1976 7 Deciduous Forest 1.77656613094 2003 7 Deciduous Forest 0.88334037323 2009 7 Deciduous Forest 1.32915668075 2027 7 Deciduous Forest 4.29668140894 2028 7 Deciduous Forest 0.92669674810 2048 7 Deciduous Forest 0.22239484333 2073 7 Deciduous Forest 4.10429618683 2084 7 Deciduous Forest 0.98617488079 2087 7 Deciduous Forest 9.95769890773 2110 7 Deciduous Forest 1.33436905986 2158 7 Deciduous Forest 0.22239484333 2203 7 Deciduous Forest 3.59629818740 407 15 Emergent Herbaceuous Wetlands 2.14924456518			
1976 7 Deciduous Forest 1.77656613094 2003 7 Deciduous Forest 0.88334037323 2009 7 Deciduous Forest 1.32915668075 2027 7 Deciduous Forest 4.29668140894 2028 7 Deciduous Forest 0.92669674810 2048 7 Deciduous Forest 0.22239484333 2073 7 Deciduous Forest 4.10429618683 2084 7 Deciduous Forest 0.98617488079 2087 7 Deciduous Forest 9.95769890773 2110 7 Deciduous Forest 1.33436905986 2158 7 Deciduous Forest 0.22239484333 2203 7 Deciduous Forest 3.59629818740 407 15 Emergent Herbaceuous Wetlands 2.14924456518	1955	7 Deciduous Forest	18.15696017400
2003 7 Deciduous Forest 0.88334037323 2009 7 Deciduous Forest 1.32915668075 2027 7 Deciduous Forest 4.29668140894 2028 7 Deciduous Forest 0.92669674810 2048 7 Deciduous Forest 0.22239484333 2073 7 Deciduous Forest 4.10429618683 2084 7 Deciduous Forest 0.98617488079 2087 7 Deciduous Forest 9.95769890773 2110 7 Deciduous Forest 1.33436905986 2158 7 Deciduous Forest 0.22239484333 2203 7 Deciduous Forest 3.59629818740 407 15 Emergent Herbaceuous Wetlands 2.14924456518	1974	7 Deciduous Forest	0.22239484333
2009 7 Deciduous Forest 1.32915668075 2027 7 Deciduous Forest 4.29668140894 2028 7 Deciduous Forest 0.92669674810 2048 7 Deciduous Forest 0.22239484333 2073 7 Deciduous Forest 4.10429618683 2084 7 Deciduous Forest 0.98617488079 2087 7 Deciduous Forest 9.95769890773 2110 7 Deciduous Forest 1.33436905986 2158 7 Deciduous Forest 0.22239484333 2203 7 Deciduous Forest 3.59629818740 407 15 Emergent Herbaceuous Wetlands 2.14924456518			
2027 7 Deciduous Forest 4.29668140894 2028 7 Deciduous Forest 0.92669674810 2048 7 Deciduous Forest 0.22239484333 2073 7 Deciduous Forest 4.10429618683 2084 7 Deciduous Forest 0.98617488079 2087 7 Deciduous Forest 9.95769890773 2110 7 Deciduous Forest 1.33436905986 2158 7 Deciduous Forest 0.22239484333 2203 7 Deciduous Forest 3.59629818740 407 15 Emergent Herbaceuous Wetlands 2.14924456518			
2028 7 Deciduous Forest 0.92669674810 2048 7 Deciduous Forest 0.22239484333 2073 7 Deciduous Forest 4.10429618683 2084 7 Deciduous Forest 0.98617488079 2087 7 Deciduous Forest 9.95769890773 2110 7 Deciduous Forest 1.33436905986 2158 7 Deciduous Forest 0.22239484333 2203 7 Deciduous Forest 3.59629818740 407 15 Emergent Herbaceuous Wetlands 2.14924456518			
2048 7 Deciduous Forest 0.22239484333 2073 7 Deciduous Forest 4.10429618683 2084 7 Deciduous Forest 0.98617488079 2087 7 Deciduous Forest 9.95769890773 2110 7 Deciduous Forest 1.33436905986 2158 7 Deciduous Forest 0.22239484333 2203 7 Deciduous Forest 3.59629818740 407 15 Emergent Herbaceuous Wetlands 2.14924456518			
2073 7 Deciduous Forest 4.10429618683 2084 7 Deciduous Forest 0.98617488079 2087 7 Deciduous Forest 9.95769890773 2110 7 Deciduous Forest 1.33436905986 2158 7 Deciduous Forest 0.22239484333 2203 7 Deciduous Forest 3.59629818740 407 15 Emergent Herbaceuous Wetlands 2.14924456518			
2084 7 Deciduous Forest 0.98617488079 2087 7 Deciduous Forest 9.95769890773 2110 7 Deciduous Forest 1.33436905986 2158 7 Deciduous Forest 0.22239484333 2203 7 Deciduous Forest 3.59629818740 407 15 Emergent Herbaceuous Wetlands 2.14924456518			
2110 7 Deciduous Forest 1.33436905986 2158 7 Deciduous Forest 0.22239484333 2203 7 Deciduous Forest 3.59629818740 407 15 Emergent Herbaceuous Wetlands 2.14924456518			
2158 7 Deciduous Forest 0.22239484333 2203 7 Deciduous Forest 3.59629818740 407 15 Emergent Herbaceuous Wetlands 2.14924456518	2087		9.95769890773
2203 7 Deciduous Forest 3.59629818740 407 15 Emergent Herbaceuous Wetlands 2.14924456518			
407 15 Emergent Herbaceuous Wetlands 2.14924456518			
<u> </u>			
210 13 Filler Bellir Herbacenons Merialins 1.13013023078			
	310	25 Emergent herbaceaous wettallus	1.15015055020

	gridcode	LAND_COVER	acres
1028		Emergent Herbaceuous Wetlands	4.32969946956
1041		Emergent Herbaceuous Wetlands	0.15226429343
1050 1570		Emergent Herbaceuous Wetlands Emergent Herbaceuous Wetlands	0.74990559772 1.56153732897
1737		Emergent Herbaceuous Wetlands	1.03552598921
1766		Emergent Herbaceuous Wetlands	0.88957937328
1905	15	Emergent Herbaceuous Wetlands	1.79043696405
1978		Emergent Herbaceuous Wetlands	1.33436905991
2032		Emergent Herbaceuous Wetlands	1.77915874654
85 107		Evergreen Forest	0.30999111508 0.87166879530
110		Evergreen Forest Evergreen Forest	0.13584801191
122		Evergreen Forest	0.22239484333
134	8	Evergreen Forest	2.03977770360
154		Evergreen Forest	0.22239484332
155		Evergreen Forest	1.09693507328
163 164		Evergreen Forest Evergreen Forest	2.54280993418 1.73385501343
177		Evergreen Forest	0.22239484333
179		Evergreen Forest	0.15226442273
182	8	Evergreen Forest	0.22239484333
195		Evergreen Forest	1.88751877989
200		Evergreen Forest	3.09422705640
211 213		Evergreen Forest Evergreen Forest	0.22239484333 0.22239484333
213		Evergreen Forest	0.29522043070
235		Evergreen Forest	0.22239484333
253	8	Evergreen Forest	7.64463821884
254	8	Evergreen Forest	0.81313114590
256		Evergreen Forest	0.22239484333
258		Evergreen Forest	0.85135525956
269 272		Evergreen Forest Evergreen Forest	0.22239484333 0.22239484333
275		Evergreen Forest	0.14241909763
302		Evergreen Forest	1.33436905992
315	8	Evergreen Forest	1.39183112510
327		Evergreen Forest	0.22239484330
367 369		Evergreen Forest	0.22239484331 12.56889597740
386		Evergreen Forest Evergreen Forest	0.22239484333
389		Evergreen Forest	2.30392417895
404		Evergreen Forest	0.22239484331
430	8	Evergreen Forest	1.03753301571
449		Evergreen Forest	8.95724658942
450 457		Evergreen Forest Evergreen Forest	1.29023092213 5.40800961587
476		Evergreen Forest	72.72189225750
477		Evergreen Forest	0.31028756854
488	8	Evergreen Forest	0.88957937329
491		Evergreen Forest	0.44478968663
508		Evergreen Forest	1.70357924906
511 525		Evergreen Forest Evergreen Forest	0.22239484333 0.39757574046
544		Evergreen Forest	0.22239484333
547		Evergreen Forest	1.48560949843
558		Evergreen Forest	0.59734478422
562		Evergreen Forest	0.22239484331
568		Evergreen Forest	0.22239484333
569 584		Evergreen Forest Evergreen Forest	0.22239484333 0.44478968664
585		Evergreen Forest	4.48705343822
600	8	Evergreen Forest	1.11197421656
602	8	Evergreen Forest	0.44478968666
603		Evergreen Forest	0.58475614947
604 613		Evergreen Forest	1.77915874653 0.22239484333
618		Evergreen Forest Evergreen Forest	0.22239484333
620		Evergreen Forest	0.50262306873
643		Evergreen Forest	0.22239484333
660		Evergreen Forest	8.44997310384
667		Evergreen Forest	0.44478968664
672 684		Evergreen Forest Evergreen Forest	13.05734883550 0.66718452999
689		Evergreen Forest	0.66718452999
693		Evergreen Forest	0.45906578500
702		Evergreen Forest	0.44478968666

g	gridcode LAND_CO	/ER	acres
721	8 Evergreen	Forest	6.72577442020
733	8 Evergreen		0.22239484333
740	8 Evergreen		0.22239484333
748 761	8 Evergreen		0.51523442161
761 765	8 Evergreen 8 Evergreen		3.15175192013 0.44478968664
770	8 Evergreen		4.62018237045
774	8 Evergreen		0.22239484331
780	8 Evergreen		37.83766633550
783	8 Evergreen	Forest	0.22239484333
797	8 Evergreen	Forest	0.38455324936
800	8 Evergreen		0.22239484333
807	8 Evergreen		0.22239484333
809 817	8 Evergreen 8 Evergreen		0.88957937330 0.22239484331
823	8 Evergreen		8.88701353788
830	8 Evergreen		15.21986179140
834	8 Evergreen		0.22239484331
835	8 Evergreen	Forest	0.22239484331
839	8 Evergreen	Forest	0.44478968663
842	8 Evergreen		0.22239484331
844	8 Evergreen		3.87048002779
857 870	8 Evergreen		1.29614494621
870 891	8 Evergreen 8 Evergreen		0.66718452995 1.03552598922
896	8 Evergreen		0.88957937329
897	8 Evergreen		0.66718452994
901	8 Evergreen		0.22239484331
919	8 Evergreen	Forest	0.22239484331
923	8 Evergreen	Forest	0.22239484333
941	8 Evergreen		8.85981584428
943	8 Evergreen		0.21349856033
957 961	8 Evergreen 8 Evergreen		0.22239484331 1.23291939808
976	8 Evergreen		0.20972806575
991	8 Evergreen		9.93745173315
1010	8 Evergreen	Forest	4.76083769667
1011	8 Evergreen	Forest	0.95443794588
1019	8 Evergreen		18.43725210900
1030	8 Evergreen		19.02754396460
1040 1042	8 Evergreen		0.44478968664 2.28472558840
1042	8 Evergreen 8 Evergreen		1.21798034903
1057	8 Evergreen		0.22239484332
1066	8 Evergreen		0.22239484332
1073	8 Evergreen	Forest	0.44478968664
1074	8 Evergreen	Forest	0.22239484333
1075	8 Evergreen		0.15226422084
1085	8 Evergreen		0.22239484333
1089 1090	8 Evergreen 8 Evergreen		0.32018506548 0.44478968664
1105	8 Evergreen		0.88904597740
1110	8 Evergreen		0.22239484333
1111	8 Evergreen		2.26394689074
1121	8 Evergreen	Forest	0.44478968661
1132	8 Evergreen		2.20975437148
1134	8 Evergreen		0.22239484333
1138 1150	8 Evergreen 8 Evergreen		0.44478968664 1.03778411125
1150	8 Evergreen		0.22239484332
1155	8 Evergreen		0.88957937332
1171	8 Evergreen	_	0.22239484330
1172	8 Evergreen	Forest	0.44478968661
1173	8 Evergreen		1.03639471909
1180	8 Evergreen		0.22239484331
1187	8 Evergreen		0.22239484333 0.22239484333
1194 1199	8 Evergreen 8 Evergreen		0.22239484333
1207	8 Evergreen		0.22239484333
1211	8 Evergreen		13.35562769570
1221	8 Evergreen		0.22239484333
1230	8 Evergreen		1.65651916677
1234	8 Evergreen		29.65948525730
1235	8 Evergreen		0.66718452997
1237 1238	8 Evergreen 8 Evergreen		0.22239484331 5.26486169593
1230	o Evergreen	. 5. 650	5.20700105555

Id	gridcode	LAND_COVER	acres
	1241	_ B Evergreen Forest	3.00369456216
	1243	B Evergreen Forest	2.60393083698
	1248	B Evergreen Forest	0.22239484331
	1258	B Evergreen Forest	0.22239484333
	1263 1266	B Evergreen Forest B Evergreen Forest	1.28864366749 0.22239484331
	1268	B Evergreen Forest	0.22239484331
	1274	B Evergreen Forest	231.53106355300
	1285	B Evergreen Forest	0.30020075488
	1297	B Evergreen Forest	0.44478968664
	1298	B Evergreen Forest	0.81313114589
	1303 1304	3 Evergreen Forest	0.88957937325 3.34732133570
	1316	B Evergreen Forest B Evergreen Forest	2.23163380797
	1321	B Evergreen Forest	0.22239484333
	1326	B Evergreen Forest	0.22239484332
	1334	B Evergreen Forest	0.22239484333
	1343 1352	B Evergreen Forest B Evergreen Forest	0.22239484333 0.22239484333
	1356	B Evergreen Forest	1.61903249120
	1357	B Evergreen Forest	2.04545668570
	1398	B Evergreen Forest	3.81762259760
	1425	B Evergreen Forest	0.22239484331
	1434	3 Evergreen Forest	1.85560697395
	1442 1443	B Evergreen Forest B Evergreen Forest	0.14241909763 0.15226422084
	1445	B Evergreen Forest	0.14241909763
	1472	B Evergreen Forest	0.88957937327
	1481	B Evergreen Forest	0.31028756854
	1482	B Evergreen Forest	5.24658877194
	1485 1493	B Evergreen Forest B Evergreen Forest	0.22239484331 17.36591935330
	1499	B Evergreen Forest	1.72666167278
	1503	B Evergreen Forest	0.31028756852
	1504	B Evergreen Forest	1.06165575444
	1517	B Evergreen Forest	20.25580213550
	1534 1535	B Evergreen Forest B Evergreen Forest	0.22239484333 0.22239484333
	1543	B Evergreen Forest	0.22239484333
	1544	B Evergreen Forest	0.88957937328
	1550	B Evergreen Forest	0.46497408191
	1557	B Evergreen Forest	1.74093463288
	1560 1581	B Evergreen Forest B Evergreen Forest	0.22239484333 0.04806750271
	1589	B Evergreen Forest	0.22239484331
	1604	B Evergreen Forest	2.91613439764
	1610	B Evergreen Forest	3.30242425072
	1616	B Evergreen Forest	0.22239484331
	1624 1627	B Evergreen Forest B Evergreen Forest	4.02669157190 0.22239484331
	1633	B Evergreen Forest	0.22239484331
	1669	B Evergreen Forest	0.22239484331
	1683	B Evergreen Forest	2.44634327650
	1693	B Evergreen Forest	3.97874647600
	1695 1699	B Evergreen Forest B Evergreen Forest	0.22239484333 2.07035477293
	1701	B Evergreen Forest	0.22239484331
	1708	B Evergreen Forest	0.05289949834
	1711	B Evergreen Forest	5.11795482217
	1712	B Evergreen Forest	0.22239484333
	1728 1732	B Evergreen Forest B Evergreen Forest	0.22239484331 65.21584748800
	1742	B Evergreen Forest	26.84893658400
	1755	B Evergreen Forest	0.22239484331
	1763	B Evergreen Forest	0.88957937328
	1764	B Evergreen Forest	1.54991586868
	1791 1810	B Evergreen Forest B Evergreen Forest	0.81399987573 14.13315309840
	1858	B Evergreen Forest	10.20896417240
	1863	B Evergreen Forest	0.30365895195
	1865	3 Evergreen Forest	2.81252282503
	1875	B Evergreen Forest	1.55421879625
	1887 1890	B Evergreen Forest B Evergreen Forest	1.74107881835 7.58734917210
	1925	B Evergreen Forest	0.22239484332
	1926	B Evergreen Forest	0.75076076797

Id	gridcode	LAND_COVER	acres
193	_	Evergreen Forest	0.14241909762
193		Evergreen Forest	1.58349431432
195		Evergreen Forest	0.22239484333
195 196		Evergreen Forest Evergreen Forest	5.97621515607 0.03648602625
197		Evergreen Forest	0.55889918075
199		Evergreen Forest	1.86873146566
199	7 8	Evergreen Forest	2.02832896393
200		Evergreen Forest	0.15226422084
201		Evergreen Forest	0.22239484331
202 206		Evergreen Forest Evergreen Forest	0.22239484333 0.44478968664
200		Evergreen Forest	0.26066940884
208		Evergreen Forest	1.02742745872
210		Evergreen Forest	2.87890796591
210		Evergreen Forest	2.66873811991
212		Evergreen Forest	0.21697673678
214 219		Evergreen Forest Evergreen Forest	0.15226422083 62.83060202250
219		Evergreen Forest	0.35028768379
219		Evergreen Forest	2.03295791156
220	2 8	Evergreen Forest	0.02578283218
221		Evergreen Forest	47.62448760560
13		Hay/Pasture	2.54439150891
14. 63:		Hay/Pasture Hay/Pasture	0.22239484333 0.59764711644
78		Hay/Pasture	2.74258015767
80		Hay/Pasture	11.13148109090
81	8 12	Hay/Pasture	0.22239484333
82		Hay/Pasture	0.22239484333
85		Hay/Pasture	1.45531339305
89: 90:		Hay/Pasture Hay/Pasture	5.64662194803 1.07375010292
90		Hay/Pasture	0.22239484331
92		Hay/Pasture	0.22239484331
93	1 12	Hay/Pasture	18.52652057660
95		Hay/Pasture	0.85135525959
98		Hay/Pasture	15.89248517960
999 100		Hay/Pasture Hay/Pasture	3.96122277799 0.25846240302
101		Hay/Pasture	0.14241899158
102		Hay/Pasture	0.22239484332
103		Hay/Pasture	0.22239484333
105		Hay/Pasture	0.81399987578
110 131		Hay/Pasture Hay/Pasture	1.24952884908 0.22239484333
134		Hay/Pasture	0.22259484555
134		Hay/Pasture	0.31028756855
134	8 12	Hay/Pasture	3.49413895068
137		Hay/Pasture	0.22239484331
138		Hay/Pasture	0.44478968664
138 139		Hay/Pasture Hay/Pasture	0.66718452993 4.88870081484
140		Hay/Pasture	0.22239484331
140		Hay/Pasture	0.22239484333
141	7 12	Hay/Pasture	6.55717295853
141		Hay/Pasture	0.22239484331
142		Hay/Pasture	0.22239484331
142 149		Hay/Pasture Hay/Pasture	0.14241909763 2.89113296318
153		Hay/Pasture	4.66108011919
154		Hay/Pasture	0.15226422083
161		Hay/Pasture	8.19248825151
173		Hay/Pasture	0.44478968664
183 220		Hay/Pasture Hay/Pasture	5.92885815104 5.43219139203
220		Hay/Pasture Hay/Pasture	5.43219139203 0.21472419356
2.20		Herbaceuous	0.04795230587
5		Herbaceuous	0.22239484331
5		Herbaceuous	0.44478968661
7:		Herbaceuous	0.22239484333
7. 8.		Herbaceuous Herbaceuous	0.12684381246 0.54547729169
8		Herbaceuous	3.15684031652
10		Herbaceuous	0.21292478657
10		Herbaceuous	0.56421502889

Id	gridcode	LAND_COVER	acres	
12	_	Herbaceuous		0.22239484333
12		Herbaceuous		3.79148413026
13		Herbaceuous		1.33436905993
14 14		Herbaceuous Herbaceuous		0.22239484333 0.66718452999
14		Herbaceuous		0.15226442273
15	9 11	Herbaceuous		0.22239484330
16		Herbaceuous		1.11197421663
18		Herbaceuous		0.14241899158
18 19		Herbaceuous Herbaceuous		0.31028756854 4.06954384420
20		Herbaceuous		2.22394843317
21		Herbaceuous		0.15226442273
22	.4 11	Herbaceuous		0.25846240300
23		Herbaceuous		0.32018506547
27	_	Herbaceuous		1.02268708511
30 31		Herbaceuous Herbaceuous		0.66718452998 6.48097495395
32		Herbaceuous		2.17850481314
33		Herbaceuous		0.58475508902
34		Herbaceuous		3.72741124293
36		Herbaceuous		0.14241909763
38 39		Herbaceuous Herbaceuous		0.44478968666 3.26520395823
39		Herbaceuous		0.32018506548
39		Herbaceuous		0.95721786650
40	3 11	Herbaceuous		0.66718452992
41		Herbaceuous		0.88957937326
43		Herbaceuous		1.33436905995
42 42		Herbaceuous Herbaceuous		1.07375010291 2.07566940783
45		Herbaceuous		0.22239484330
46		Herbaceuous		0.79594684360
47		Herbaceuous		0.22239484333
47		Herbaceuous		1.40994855742
49 49		Herbaceuous Herbaceuous		0.22239484332 0.15226422085
43		Herbaceuous		0.22239484333
50		Herbaceuous		0.22239484331
53	32 11	Herbaceuous		0.44478968661
53		Herbaceuous		0.00330936090
54 55		Herbaceuous Herbaceuous		2.92935707686 0.44478968664
55		Herbaceuous		0.22239484333
55		Herbaceuous		5.24295095721
56	66 11	Herbaceuous		2.37346672722
57		Herbaceuous		0.22239484331
57		Herbaceuous		0.08526744326
57 57		Herbaceuous Herbaceuous		0.22239484330 5.39250926033
58		Herbaceuous		3.29793108468
58	37 11	Herbaceuous		1.11197421661
59		Herbaceuous		0.14241909763
60 61		Herbaceuous		6.83563261541
61		Herbaceuous Herbaceuous		0.22239484333 0.22239484333
62		Herbaceuous		2.65579329740
62	27 11	Herbaceuous		1.02453055757
62		Herbaceuous		0.22239484333
64		Herbaceuous Herbaceuous		0.22239484333 0.97561586710
65 65		Herbaceuous		4.65328614663
65		Herbaceuous	<u>.</u>	13.90188529010
68	35 11	Herbaceuous		0.88957937328
68		Herbaceuous		0.44478968666
69		Herbaceuous		0.66718452995
70 71		Herbaceuous Herbaceuous		0.22239484333 30.14169650850
72		Herbaceuous	:	0.92780348698
72		Herbaceuous	, -	13.38231235600
74	2 11	Herbaceuous		1.55676390326
75		Herbaceuous		0.22239484331
75		Herbaceuous		1.67935998345
75 76		Herbaceuous Herbaceuous		1.11197421662 0.76998734038
76		Herbaceuous	<u>,</u>	11.74153618420

	gridcode LAN	ID_COVER	acres
771	_	baceuous	0.22239484331
782	11 Her	baceuous	0.44478968666
784		baceuous	0.22239484333
793		baceuous	3.72271274135
794 799		baceuous baceuous	0.22239484333 0.22239484331
804		baceuous	0.94914505754
806		baceuous	0.44478968663
812	11 Her	baceuous	0.15226422084
813	11 Her	baceuous	0.14241909763
814		baceuous	0.44478968666
815		baceuous	0.25846325139
819 825		baceuous baceuous	0.88957937331 3.96275293886
826		baceuous	0.22239484331
831	11 Her	baceuous	0.22239484330
833	11 Her	baceuous	11.31475266210
836		baceuous	2.47395174892
837		baceuous	0.22239484332
838		baceuous	0.22239484331
840 847		baceuous baceuous	1.85560697394 1.03639471906
854		baceuous	3.35522118653
855		baceuous	11.92614344470
860		baceuous	1.55676390321
861	11 Her	baceuous	0.14241909763
866		baceuous	0.44478968666
867		baceuous	1.11197421661
873		baceuous	0.59073630258
874 877		baceuous baceuous	7.35874024899 0.15226422083
885		baceuous	0.13220422083
886		baceuous	0.15226422084
887	11 Her	baceuous	0.22239484333
892		baceuous	0.32018464127
898		baceuous	0.44478968664
903		baceuous	0.15226422083
904 906		baceuous baceuous	0.22239484331 1.04874866846
908		baceuous	0.22239484331
909		baceuous	1.51853978959
911		baceuous	0.12335683412
921	11 Her	baceuous	1.15019833029
938		baceuous	0.44478968663
939		baceuous	0.66718452998
947 948		baceuous baceuous	0.32018506549 0.32018506549
953		baceuous	0.69799162932
958		baceuous	0.22239484333
972	11 Her	baceuous	0.14241909763
973	11 Her	baceuous	0.22239484331
974		baceuous	0.30365967315
980		baceuous	0.87859286800
986 988		baceuous baceuous	1.53324758829 0.22239484333
998		baceuous	4.63948836215
1002		baceuous	0.15226422084
1008	11 Her	baceuous	0.44478968664
1027	11 Her	baceuous	1.78355510074
1051		baceuous	0.15226422084
1061		baceuous	27.16607227630
1069 1079		baceuous baceuous	0.22239484331 0.22239484333
1073		baceuous	0.15226422084
1084		baceuous	0.14241909763
1086		baceuous	1.33436905992
1087	11 Her	baceuous	0.18523447737
1099		baceuous	3.22171833751
1109		baceuous	0.59073630258
1114 1116		baceuous baceuous	3.11352780652 0.14241909763
1116		baceuous baceuous	0.14241909763 24.57247166690
1110		baceuous	3.33921686663
1135		baceuous	0.44478968664
1144	11 Her	baceuous	9.17665148331
1151	11 Her	baceuous	0.22239484333

Id	gridcode	LAND_COVER	acres
1	_	Herbaceuous	0.22239484333
		Herbaceuous	0.44478968666
		Herbaceuous	0.66718452996
		Herbaceuous Herbaceuous	0.25846325139 0.22239484330
		Herbaceuous	0.12281962933
1	181 11	Herbaceuous	0.22239484330
1	193 11	Herbaceuous	0.09361933947
		Herbaceuous	0.22239484333
		Herbaceuous Herbaceuous	1.01175903770 0.44478968666
		. Herbaceuous	0.22084147203
		Herbaceuous	0.14241909763
1	222 11	Herbaceuous	0.22239484333
		Herbaceuous	3.60802220952
		Herbaceuous	2.84595875572 0.00905560275
		Herbaceuous Herbaceuous	0.77213116885
		Herbaceuous	0.15226422083
1	246 11	Herbaceuous	1.19986694182
1		Herbaceuous	0.15226422084
		Herbaceuous	0.23302153050
		. Herbaceuous . Herbaceuous	57.27207716210 0.22239484331
		. Herbaceuous	1.00859626114
		Herbaceuous	0.22239484333
1	278 11	Herbaceuous	0.22222468687
		Herbaceuous	0.22239484331
		Herbaceuous	1.27798815288
		. Herbaceuous . Herbaceuous	0.31028756852 5.59625253927
		Herbaceuous	4.52434509382
		Herbaceuous	0.22239484333
1	300 11	Herbaceuous	5.14864578240
		Herbaceuous	21.56604305250
		Herbaceuous	0.88957937325 0.14241909763
		Herbaceuous Herbaceuous	4.66042348156
		Herbaceuous	0.22239484331
1	325 11	Herbaceuous	1.37259317363
		Herbaceuous	0.22239484333
		Herbaceuous	6.69301169783
		. Herbaceuous . Herbaceuous	6.53074005453 0.59073630259
		Herbaceuous	0.22239484333
1	342 11	Herbaceuous	0.22239484331
		Herbaceuous	0.22239484333
		Herbaceuous	4.79008527943
		. Herbaceuous . Herbaceuous	0.22239484333 1.14129421339
		Herbaceuous	0.44478968666
1	365 11	Herbaceuous	0.22239484330
1		Herbaceuous	0.22239484330
		Herbaceuous	0.22239484331
		. Herbaceuous . Herbaceuous	2.43240627058 0.15226422083
		. Herbaceuous	3.73454260672
1	379 11	Herbaceuous	5.51189920950
1		Herbaceuous	3.45059499086
		Herbaceuous	0.44478968661
		. Herbaceuous . Herbaceuous	0.44478968661 0.15226422084
		. Herbaceuous	0.22239484332
		Herbaceuous	11.48872978880
		Herbaceuous	0.22239484333
		Herbaceuous	1.11197421662
		Herbaceuous	0.22239484331
		Herbaceuous Herbaceuous	0.69353826461 0.22239484333
		. Herbaceuous	0.22239484333
		Herbaceuous	0.44478968662
		Herbaceuous	0.22239484331
		Herbaceuous	0.44478968664
		. Herbaceuous . Herbaceuous	0.75071664510 5.65993216381
		. Herbaceuous . Herbaceuous	1.01052455474
_			

gridcode		LAND_COVER	acres
1444	11	Herbaceuous	1.81882169406
1448		Herbaceuous	2.64140677413
1454		Herbaceuous	0.22239484331
1455		Herbaceuous	1.58945495431
1457		Herbaceuous	0.22239484331
1459 1466		Herbaceuous Herbaceuous	0.14241909763 2.42026865527
1474		Herbaceuous	0.22239484331
1476		Herbaceuous	0.22239484333
1480		Herbaceuous	0.15226422083
1483	11	Herbaceuous	2.93467124575
1494	11	Herbaceuous	0.22239484331
1502		Herbaceuous	0.44478968664
1505		Herbaceuous	1.04372802072
1508		Herbaceuous	0.22239484333
1509 1513		Herbaceuous Herbaceuous	2.51647389902 0.44478968664
1516		Herbaceuous	0.66718452997
1518		Herbaceuous	0.28950258576
1523		Herbaceuous	1.04017391762
1524	11	Herbaceuous	0.22239484333
1525	11	Herbaceuous	10.46241124180
1529	11	Herbaceuous	0.22239484332
1530		Herbaceuous	3.23387385115
1531		Herbaceuous	0.15226422084
1532		Herbaceuous	4.91090491628
1536 1545		Herbaceuous Herbaceuous	0.27594212012 0.15226422084
1547		Herbaceuous	0.22239484331
1555		Herbaceuous	0.44478968664
1563		Herbaceuous	25.79742057060
1564	11	Herbaceuous	1.30918320154
1568	11	Herbaceuous	2.38593097387
1574		Herbaceuous	0.66718452996
1586		Herbaceuous	0.83201562775
1587		Herbaceuous	0.44478968666
1591 1607		Herbaceuous Herbaceuous	0.22239484333 0.22239484333
1617		Herbaceuous	0.22239484330
1618		Herbaceuous	9.58712385384
1622		Herbaceuous	0.22239484331
1636	11	Herbaceuous	0.44478968664
1639	11	Herbaceuous	3.07079291484
1640		Herbaceuous	0.22239484333
1649		Herbaceuous	0.22239484333
1650		Herbaceuous	0.31028756852
1662 1663		Herbaceuous Herbaceuous	3.25281809047 0.69154523373
1667		Herbaceuous	0.31028756852
1674		Herbaceuous	1.12219262976
1679		Herbaceuous	3.96066741496
1692	11	Herbaceuous	0.22239484333
1694	11	Herbaceuous	0.44478968666
1700		Herbaceuous	1.03639471906
1703		Herbaceuous	0.66718452999
1709		Herbaceuous	0.22239484333
1714 1715		Herbaceuous Herbaceuous	1.28708436533 0.22239484333
1715		Herbaceuous	0.22239484331
1730		Herbaceuous	0.66718452992
1733		Herbaceuous	0.44478968661
1736	11	Herbaceuous	0.44478968664
1740	11	Herbaceuous	20.82088164210
1752	11	Herbaceuous	0.44478968666
1762		Herbaceuous	0.22239484333
1765		Herbaceuous	0.44478968664
1767 1773		Herbaceuous Herbaceuous	0.92040231579 2.78167300126
1775		Herbaceuous	2.78167300126 0.66718452997
1777		Herbaceuous	1.32510889234
1788		Herbaceuous	0.44478968661
1790		Herbaceuous	15.16391600200
1796		Herbaceuous	0.44478968664
1803		Herbaceuous	0.22239484333
1805		Herbaceuous	0.66718452997
1809	11	Herbaceuous	0.34437763641

gridcode		LAND_COVER	acres	
1813	11	Herbaceuous	(0.44478968664
1814		Herbaceuous		0.22239484331
1831		Herbaceuous		0.22239484333
1834		Herbaceuous Herbaceuous		0.22239484333
1836 1839		Herbaceuous		0.22239484333 0.22239484333
1847		Herbaceuous		0.22239484333
1859		Herbaceuous		3.93565257016
1862		Herbaceuous		1.33436905983
1872	11	Herbaceuous	(0.31953719578
1873	11	Herbaceuous	(0.44478968661
1903	11	Herbaceuous		0.66718452996
1906		Herbaceuous		0.81399987578
1919		Herbaceuous		1.66875996201
1922 1923		Herbaceuous Herbaceuous		0.66718452996 0.22239484331
1923		Herbaceuous		1.66205635593
1929		Herbaceuous		0.22239484330
1948		Herbaceuous		3.09635571515
1950	11	Herbaceuous	(0.15226422083
1952	11	Herbaceuous	(0.22239484333
1956	11	Herbaceuous	(0.22239484333
1970		Herbaceuous		0.22239484333
1977		Herbaceuous		1.90010392807
1993		Herbaceuous		0.14241909762
2000 2044		Herbaceuous Herbaceuous		1.59498801696 0.43839563578
2044		Herbaceuous		3.56845882594
2052		Herbaceuous		1.77915874655
2058		Herbaceuous		0.22239484333
2072	11	Herbaceuous	(0.22239484330
2088	11	Herbaceuous	(0.22239484333
2090	11	Herbaceuous		0.44478968666
2092		Herbaceuous		0.44478968665
2104		Herbaceuous		1.33436905998
2108 2111		Herbaceuous Herbaceuous		7.92627765210 0.88957937330
2111		Herbaceuous		0.88957937325
2122		Herbaceuous		0.22239484331
2144		Herbaceuous		0.18743654104
2156		Herbaceuous		0.15226422084
2157	11	Herbaceuous	(0.22239484333
2172	11	Herbaceuous		0.11922765253
2173		Herbaceuous		0.97497538884
2191		Herbaceuous		2.42706161437
2192 2195		Herbaceuous Herbaceuous		1.59365277840 0.02142029466
2195		Herbaceuous		8.32232828252
2199		Herbaceuous		0.34437852135
2201		Herbaceuous		0.04293350558
109	9	Mixed Forest	:	1.97521735284
111	9	Mixed Forest	(0.03188290550
125		Mixed Forest		0.22239484332
141		Mixed Forest		1.19634409111
165 193		Mixed Forest Mixed Forest		0.85135525958 0.04386689526
193		Mixed Forest		0.66718452999
214		Mixed Forest		0.22239484333
216		Mixed Forest		0.18057560424
257	9	Mixed Forest	(0.15226429345
274	9	Mixed Forest		2.41885070143
284		Mixed Forest		1.01533938701
301		Mixed Forest		1.90010307969
303		Mixed Forest		1.11197421660
318 331		Mixed Forest Mixed Forest		0.22239484333 0.22239484330
348	_	Mixed Forest		0.22239484330
384		Mixed Forest		0.31206821952
441		Mixed Forest		0.22239484333
486	9	Mixed Forest		3.12524319378
524	9	Mixed Forest		0.00021490801
531	_	Mixed Forest		0.66718452995
543		Mixed Forest		0.85135525957
545		Mixed Forest		2.18375153193
552 556	_	Mixed Forest Mixed Forest		0.30020017347 0.01072756932
550	J	IVIIACU I UI CSL	'	0.010/2/30332

gridcode	LAND_COVER	acres
559	9 Mixed Forest	0.66718452995
561	9 Mixed Forest	0.97719868233
563	9 Mixed Forest	0.44478968666
577	9 Mixed Forest	0.22239484331
579	9 Mixed Forest	0.59073630255
594	9 Mixed Forest	1.00437013356
598	9 Mixed Forest	0.66718452997
612	9 Mixed Forest	0.22239484333
628	9 Mixed Forest	0.71138345929
631	9 Mixed Forest	0.14241909763
634	9 Mixed Forest	1.11197421660
639	9 Mixed Forest	0.22239484331
648	9 Mixed Forest	0.22239484330
650	9 Mixed Forest	1.41081728729
658	9 Mixed Forest	3.91079614887
670	9 Mixed Forest	1.11197421657
683	9 Mixed Forest	2.22394843318
687 706	9 Mixed Forest 9 Mixed Forest	0.44478968666 0.14241909763
706 731	9 Mixed Forest	1.05440983479
731	9 Mixed Forest	1.48031567586
764	9 Mixed Forest	0.15226422083
790	9 Mixed Forest	0.44478968666
805	9 Mixed Forest	0.92780348701
810	9 Mixed Forest	2.27823259628
820	9 Mixed Forest	1.51863997463
822	9 Mixed Forest	0.66718452997
915	9 Mixed Forest	0.22239484331
933	9 Mixed Forest	0.91393901658
1000	9 Mixed Forest	1.35788537484
1004	9 Mixed Forest	0.88957937323
1024	9 Mixed Forest	0.44478968664
1037	9 Mixed Forest	0.89923834650
1059	9 Mixed Forest	0.22239484331
1078	9 Mixed Forest	0.22239484333
1092	9 Mixed Forest	1.11197421661
1096	9 Mixed Forest	0.22239484331
1097	9 Mixed Forest	0.66718452997
1115	9 Mixed Forest	0.66718453000
1123	9 Mixed Forest	0.22239484331
1125	9 Mixed Forest	0.66718452994
1126	9 Mixed Forest	1.90801666574
1129	9 Mixed Forest	0.66718452994
1131	9 Mixed Forest	0.22239484331
1137 1139	9 Mixed Forest 9 Mixed Forest	0.44478968666 1.05440983478
1139	9 Mixed Forest	0.14241909763
1141	9 Mixed Forest	0.14241909703
1158	9 Mixed Forest	0.44478968665
1159	9 Mixed Forest	0.14241909763
1161	9 Mixed Forest	0.22239484333
1168	9 Mixed Forest	0.44478968666
1177	9 Mixed Forest	0.22239484331
1183	9 Mixed Forest	0.94262068051
1191	9 Mixed Forest	0.15226422084
1213	9 Mixed Forest	1.46558205142
1218	9 Mixed Forest	0.00114594743
1232	9 Mixed Forest	0.14241909763
1253	9 Mixed Forest	0.83201499145
1254	9 Mixed Forest	0.14241909763
1256	9 Mixed Forest	1.77394636740
1259	9 Mixed Forest	0.14241909763
1262	9 Mixed Forest	4.48173162492
1276	9 Mixed Forest	2.63420931174
1281	9 Mixed Forest	0.22239484333
1283	9 Mixed Forest 9 Mixed Forest	0.22239484333
1294 1295		0.66718452999
1295 1296	9 Mixed Forest 9 Mixed Forest	0.68791302344 0.14241909762
1315	9 Mixed Forest 9 Mixed Forest	0.14241909762
1315	9 Mixed Forest 9 Mixed Forest	0.22239484333
1324	9 Mixed Forest	3.07321500828
1324	9 Mixed Forest	0.22239484333
1336	9 Mixed Forest	0.22239484331
1351	9 Mixed Forest	1.41434480565
1353	9 Mixed Forest	0.14241909763

Id	gridcode	LAND_COVER	acres
	1354	9 Mixed Forest	8.27963458584
	1355	9 Mixed Forest	0.25846325140
	1364	9 Mixed Forest	0.14241904460
	1373 1382	9 Mixed Forest9 Mixed Forest	0.15226422083 3.05565207326
	1385	9 Mixed Forest	0.78813034771
	1393	9 Mixed Forest	0.44478968664
	1410	9 Mixed Forest	1.88023342932
	1415	9 Mixed Forest	1.27763523139
	1416	9 Mixed Forest	0.22239484330
	1432 1433	9 Mixed Forest9 Mixed Forest	4.11213362515 0.22239484333
	1435	9 Mixed Forest	0.77627163372
	1439	9 Mixed Forest	1.45899785960
	1452	9 Mixed Forest	0.14241909763
	1453	9 Mixed Forest	0.22239484333
	1460	9 Mixed Forest	0.22239484333 2.87668438353
	1462 1463	9 Mixed Forest9 Mixed Forest	1.39790511113
	1465	9 Mixed Forest	0.22239484333
	1473	9 Mixed Forest	0.22239484331
	1479	9 Mixed Forest	0.22239484333
	1486	9 Mixed Forest	2.00155358988
	1489	9 Mixed Forest	0.44478968663
	1498 1500	9 Mixed Forest9 Mixed Forest	0.88957937328 2.18572431946
	1527	9 Mixed Forest	3.00649889713
	1539	9 Mixed Forest	0.85135525956
	1540	9 Mixed Forest	0.22239484330
	1542	9 Mixed Forest	0.22239484331
	1559	9 Mixed Forest	0.22239484333
	1562 1599	9 Mixed Forest9 Mixed Forest	1.51103851081 0.14241909763
	1605	9 Mixed Forest	2.22394843320
	1606	9 Mixed Forest	0.88957937329
	1626	9 Mixed Forest	0.22239484331
	1630	9 Mixed Forest	0.00210800767
	1635	9 Mixed Forest	3.78114198396
	1638 1648	9 Mixed Forest9 Mixed Forest	1.06624882421 0.14241909763
	1681	9 Mixed Forest	0.81313114587
	1713	9 Mixed Forest	0.44478968666
	1776	9 Mixed Forest	2.22916081238
	1829	9 Mixed Forest	2.56141649863
	1878 1879	9 Mixed Forest9 Mixed Forest	0.14241909763 2.77018778169
	1892	9 Mixed Forest	0.15226422084
	1973	9 Mixed Forest	0.22239484333
	1981	9 Mixed Forest	3.08158501630
	2001	9 Mixed Forest	0.66718452996
	2025	9 Mixed Forest	1.07375010292
	2026 2049	9 Mixed Forest9 Mixed Forest	1.50839329630 0.22239484333
	2051	9 Mixed Forest	0.22239484332
	2059	9 Mixed Forest	0.44478968666
	2060	9 Mixed Forest	0.14241909762
	2062	9 Mixed Forest	1.62769334034
	2075 2091	9 Mixed Forest9 Mixed Forest	0.22239484331 1.11197421664
	2113	9 Mixed Forest	1.27054180518
	2123	9 Mixed Forest	1.11197421658
	2204	9 Mixed Forest	0.04088143689
	161	1 Open Water	0.22239484331
	239	1 Open Water	1.90602681625
	479 888	1 Open Water 1 Open Water	3.63649808995 1.91395530680
	1165	1 Open Water	5.29926930448
	1201	1 Open Water	4.25224091725
	1491	1 Open Water	0.15226422083
	1571	1 Open Water	2.66396469413
	1673	1 Open Water	6.25822364831
	1840 2012	1 Open Water	3.37414676350 1.77915874656
	2012	1 Open Water 1 Open Water	0.22239484333
	2074	1 Open Water	11.34213700940
		10 Shrub/Scrub	0.53695913666

Id	gridcode	LAND_COVER	acres
7	_	Shrub/Scrub	0.30019912510
42		Shrub/Scrub	0.15226429344
46		Shrub/Scrub	2.59291259532
55 56		Shrub/Scrub Shrub/Scrub	3.69676183283 0.15226422085
57		Shrub/Scrub	1.30989361900
59		Shrub/Scrub	0.22239484333
64		Shrub/Scrub	1.11197421663
64		Shrub/Scrub	0.22239484331
64 67		Shrub/Scrub Shrub/Scrub	6.13862317595 0.31028756852
68		Shrub/Scrub	0.22239484333
71		Shrub/Scrub	8.04364260397
73		Shrub/Scrub	0.15226422083
74		Shrub/Scrub	2.30364534071
75 77		Shrub/Scrub Shrub/Scrub	3.46092612422 0.66718452996
82		Shrub/Scrub	0.66718452999
82		Shrub/Scrub	0.22239484333
84	5 10	Shrub/Scrub	0.22239484330
85		Shrub/Scrub	3.69169590207
86 87		Shrub/Scrub Shrub/Scrub	14.61574702770 2.03083425157
88		Shrub/Scrub	1.33450771548
88		Shrub/Scrub	1.42040725051
89	0 10	Shrub/Scrub	0.14241909763
89		Shrub/Scrub	1.63673964897
90 91		Shrub/Scrub Shrub/Scrub	0.80715099279 0.22239484333
91		Shrub/Scrub	0.66718452999
91		Shrub/Scrub	0.44478968666
92	5 10	Shrub/Scrub	0.66718452997
93		Shrub/Scrub	0.14241909763
93 93		Shrub/Scrub Shrub/Scrub	0.44478968666 3.41589839553
93		Shrub/Scrub	0.44478968663
95		Shrub/Scrub	0.22239484333
95		Shrub/Scrub	0.14241909762
96		Shrub/Scrub	0.31028756853
100 101		Shrub/Scrub Shrub/Scrub	0.22239484333 1.32136267685
101		Shrub/Scrub	0.82186684533
103		Shrub/Scrub	1.00470786362
103		Shrub/Scrub	0.88957937330
104		Shrub/Scrub	0.22239484333
105 105		Shrub/Scrub Shrub/Scrub	0.22239484330 0.44478968661
108		Shrub/Scrub	0.83305299047
110		Shrub/Scrub	5.14665938067
110		Shrub/Scrub	0.22239484333
111		Shrub/Scrub	1.29614494625
113 114		Shrub/Scrub Shrub/Scrub	0.22239484331 4.74587120726
124		Shrub/Scrub	0.31028746249
124	7 10	Shrub/Scrub	8.15464966593
126		Shrub/Scrub	0.22239484333
126 127		Shrub/Scrub Shrub/Scrub	0.14241909763 0.22239484333
145		Shrub/Scrub	0.22239484333
146		Shrub/Scrub	0.44478968664
148	4 10	Shrub/Scrub	0.02257323575
151		Shrub/Scrub	0.44478968664
154 155		Shrub/Scrub Shrub/Scrub	0.58475699785
158		Shrub/Scrub	0.86477268352 1.01052519106
160		Shrub/Scrub	3.87259193006
161	5 10	Shrub/Scrub	0.22239484331
161		Shrub/Scrub	0.15226422083
163		Shrub/Scrub	0.22239484333
179 186		Shrub/Scrub Shrub/Scrub	5.95762335770 0.22239484331
192		Shrub/Scrub	1.33436905996
197		Shrub/Scrub	0.22239484333
199		Shrub/Scrub	0.22239484333
202		Shrub/Scrub	0.44478968661
204	10 د.	Shrub/Scrub	0.64819217087

	gridcode	LAND_COVER	acres
2046		Shrub/Scrub	0.66718452999
2190		Shrub/Scrub	1.80003838557
23 121		Woody Wetlands Woody Wetlands	0.03487488087 0.44478968664
156		Woody Wetlands	0.42791117326
166		Woody Wetlands	0.44478968663
184	14	Woody Wetlands	0.14241909763
210		Woody Wetlands	1.78395793039
222 299		Woody Wetlands	12.13789659970 0.98643126833
317		Woody Wetlands Woody Wetlands	0.98643126833
401		Woody Wetlands	0.50550923100
408	14	Woody Wetlands	8.06014411639
415		Woody Wetlands	1.55676390321
418 447		Woody Wetlands Woody Wetlands	0.22239484331 4.34821266054
490		Woody Wetlands	0.14241909763
493		Woody Wetlands	0.44478968666
506		Woody Wetlands	1.48118440573
527		Woody Wetlands	3.06866383822
653 655		Woody Wetlands Woody Wetlands	3.70219367099 0.22239484332
690		Woody Wetlands	0.22239484333
707		Woody Wetlands	0.15226422083
708		Woody Wetlands	0.15226422083
739		Woody Wetlands	0.88957937331
754 773		Woody Wetlands Woody Wetlands	0.44478968664 0.22239484330
785		Woody Wetlands	3.18910730398
811		Woody Wetlands	0.22239484331
869		Woody Wetlands	1.55676390328
871		Woody Wetlands	0.22239484333
920 937		Woody Wetlands Woody Wetlands	0.32018464130 1.88060840842
956		Woody Wetlands	0.44478968666
1009		Woody Wetlands	0.22239484331
1021		Woody Wetlands	0.22239484333
1031		Woody Wetlands	0.22239484333
1076 1093		Woody Wetlands Woody Wetlands	0.44478968664 2.12056364166
1103		Woody Wetlands	0.22239484333
1112		Woody Wetlands	20.98257241600
1113		Woody Wetlands	0.66718452997
1122		Woody Wetlands	12.86366364460
1127 1157		Woody Wetlands Woody Wetlands	0.88957937323 0.44478968663
1164		Woody Wetlands	1.10055516987
1166		Woody Wetlands	0.10582877755
1174		Woody Wetlands	0.22239484331
1182 1184		Woody Wetlands	6.15807143368 0.22239484331
1185		Woody Wetlands Woody Wetlands	1.16835936550
1196		Woody Wetlands	0.22239484333
1200	14	Woody Wetlands	0.66718452998
1215		Woody Wetlands	0.14241909763
1216 1217		Woody Wetlands Woody Wetlands	7.77125439545 0.22239484331
1236		Woody Wetlands	2.43879817759
1267		Woody Wetlands	3.29866991861
1428		Woody Wetlands	0.15226422083
1488		Woody Wetlands	0.22239484330 0.66718452999
1514 1528		Woody Wetlands Woody Wetlands	0.66718452999 2.92676318871
1577		Woody Wetlands	2.23635923197
1595		Woody Wetlands	0.22239484331
1602		Woody Wetlands	32.82632096370
1608		Woody Wetlands	2.00155358992
1623 1641		Woody Wetlands Woody Wetlands	0.22239484331 0.22239484332
1685		Woody Wetlands	0.31762674798
1738		Woody Wetlands	3.50117305395
1741		Woody Wetlands	2.55867012588
1756 1816		Woody Wetlands	7.44285051412
1816 1980		Woody Wetlands Woody Wetlands	3.75663035268 0.22239484333
2010		Woody Wetlands	49.31278040370

Land Use within One Mile of the CDBG-DR Bagpipe Road Improvements

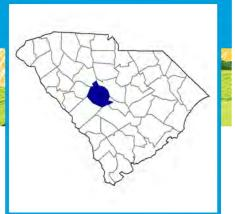
gridcode		LAND_COVER	acre	s		
2030	14	Woody Wetlands		0.22239484333		
2033	14	Woody Wetlands		0.44478968664		
2162	14	Woody Wetlands		189.90715189200		
2209	14	Woody Wetlands		7.67177398220		
		Total Undeveloped Acre	es	3410.22051453066	93.41806	Percent Undeveloped

Id

TOTAL ACRES 3650.49400020265



Lexington County South Carolina



Total and Per Farm Overview, 2017 and change since 2012

	2017	% change since 2012
Number of farms	1,137	+12
Land in farms (acres)	102,585	-5
Average size of farm (acres)	90	-15
Total	(\$)	
Market value of products sold	222,183,000	+35
Government payments	600,000	-9
Farm-related income	3,996,000	(D)
Total farm production expenses	165,011,000	-25
Net cash farm income	61,767,000	+256
Per farm average	(\$)	
Market value of products sold	195,411	+20
Government payments		
(average per farm receiving)	5,659	+14
Farm-related income	12,973	(D)
Total farm production expenses	145,129	-33
Net cash farm income	54,324	+239

7 Percent of state agriculture

Share of Sales by Type (%)	
Crops	32
Livestock, poultry, and products	68
Land in Farms by Use (%) ^a	
Cropland	47
Pastureland	14
Woodland	31
Other	8
Acres irrigated: 13,177	
13% of land	d in farms
Land Use Practices (% of farm	าร)
No till	5
Reduced till	4
Intensive till	13
Cover crop	7

Farms by Value of Sal	es		Farms by Size		
	Number	Percent of Total a		Number	Percent of Total ^a
Less than \$2,500	638	56	1 to 9 acres	220	19
\$2,500 to \$4,999	111	10	10 to 49 acres	502	44
\$5,000 to \$9,999	113	10	50 to 179 acres	294	26
\$10,000 to \$24,999	113	10	180 to 499 acres	93	8
\$25,000 to \$49,999	39	3	500 to 999 acres	18	2
\$50,000 to \$99,999	24	2	1,000 + acres	10	1
\$100,000 or more	99	9			

CENSUS OF County Profile

Market Value of Agricultural Products Sold

		Rank	Counties	Rank	Counties
	Sales	in	Producing	in	Producing
	(\$1,000)	State ^b	Item	U.S. b	Item
Total	222,183	1	46	436	3,077
Crops	72,143	2	46	813	3,073
Grains, oilseeds, dry beans, dry peas	5,497	16	46	1,612	2,916
Tobacco	(D)	13	13	(D)	323
Cotton and cottonseed	1,037	22	31	433	647
Vegetables, melons, potatoes, sweet potatoes	(D)	1	46	57	2,821
Fruits, tree nuts, berries	(D)	(D)	45	(D)	2,748
Nursery, greenhouse, floriculture, sod	6,435	9	41	334	2,601
Cultivated Christmas trees, short rotation					
woody crops	160	1	31	202	1,384
Other crops and hay	3,485	17	46	742	3,040
Livestock, poultry, and products	150,040	2	46	303	3,073
Poultry and eggs	146,094	2	45	82	3,007
Cattle and calves	2,606	13	46	2,041	3,055
Milk from cows	(D)	17	26	(D)	1,892
Hogs and pigs	197	12	44	753	2,856
Sheep, goats, wool, mohair, milk	213	4	46	750	2,984
Horses, ponies, mules, burros, donkeys	342	8	46	634	2,970
Aquaculture	(D)	12	22	(D)	1,251
Other animals and animal products	(D)	(D)	45	(D)	2,878

Total Producers ^c	1,755	Percent of farms	s that:	Top Crops in Acres d
Sex Male Female	1,120 635	Have internet access	80	Forage (hay/haylage), all 13,350 Vegetables harvested, all 8,397 Corn for grain 6,784 Soybeans for beans 2,898
Age <35 35 – 64 65 and older	125 1,031 599	Farm organically	1	Collards (D)
Race American Indian/Alaska Native Asian	23	Sell directly to consumers	4	Livestock Inventory (Dec 31, 2017) Broilers and other
Black or African American Native Hawaiian/Pacific Islander White More than one race	28 - 1,704 -	Hire farm labor	14	meat-type chickens 8,130,325 Cattle and calves 8,692 Goats 2,348 Hogs and pigs 895 Horses and ponies 2,175
Other characteristics Hispanic, Latino, Spanish origin With military service New and beginning farmers	15 233 410	Are family farms	98	Layers 79,777 Pullets 289,180 Sheep and lambs 563 Turkeys 32

See 2017 Census of Agriculture, U.S. Summary and State Data, for complete footnotes, explanations, definitions, commodity descriptions, and methodology.

^a May not add to 100% due to rounding. ^b Among counties whose rank can be displayed. ^c Data collected for a maximum of four producers per farm. ^d Crop commodity names may be shortened; see full names at www.nass.usda.gov/go/cropnames.pdf. ^e Position below the line does not indicate rank.

⁽D) Withheld to avoid disclosing data for individual operations. (NA) Not available. (Z) Less than half of the unit shown. (-) Represents zero.

Appendix F Floodplain Management and Wetlands Protection

FLOODPLAIN AND WETLAND 8-STEP DECISION MAKING PROCESS IN ACCORDANCE WITH EXECUTIVE ORDER 11988: FLOODPLAIN MANAGEMENT AND EXECUTIVE ORDER 11990: PROTECTION OF WETLANDS

CDBG-DR BAGPIPE ROAD IMPROVEMENTS LEXINGTON COUNTY, SOUTH CAROLINA

Introduction & Overview

The purpose of Executive Order (EO) 11988, Floodplain Management, is "to avoid to the extent possible the long- and short-term adverse impacts associated with occupancy and modification of floodplains and to avoid direct or indirect support of floodplain development wherever there is a practicable alternative." The purpose of EO 11990, Protection of Wetlands, is "to avoid to the extent possible the long- and short-term adverse impacts associated with the destruction or modification of wetlands and to avoid direct or indirect support of new construction in wetlands wherever there is a practicable alternative." The analysis that follows is prescribed by 24 CFR Part 55 and documents the eight-step decision making process for the Proposed Action.

The proposed project would involve regrading and paving approximately 1.3 miles of Bagpipe road between Quattlebaum Road and Fairview Road (US Highway 178). The construction activities would include clearing vegetation, grubbing, utility relocation, fine grading, and surfacing approximately 1.3 miles of roadway using aggregate base course and asphalt. A new 50-foot ROW (25 feet on either side of the road center) would be acquired for the improved road. The improved road would primarily follow the existing alignment. Additional ROW may be needed for drainage easements at portions of the road; these easements are estimated to add an additional 25 feet on either side of the road centerline.

Step 1: Determine whether the Proposed Action is in the 100-year floodplain or involves construction in a wetland

Approximately 0.62 acres of the project area are within the 100-year floodplain according to the Flood Insurance Rate Map (FIRM) Panel 45063C0330J (effective July 5, 2018), with all of those acres within Flood Zone A (areas subject to inundation by 1% annual chance flood).

The project area also contains 1.22 acres of wetlands based on the National Wetlands Inventory (NWI) database; of those, 0.15 acres are freshwater pond and 1.07 acres are freshwater forested/shrub wetland associated with Thrasher Branch and Lightwood Knot Creek. A wetland and stream delineation was completed on December 19, 2021. Six wetlands (totaling 2.2 acres), a pond (0.5 acres), an intermittent stream (Thrasher Branch with 225.2 linear feet), and a perennial stream (Lightwood Knot Creek with 130.7 linear feet) were found within the project area. The delineation report concluded the wetlands, ponds, and streams likely would be considered jurisdictional by the U.S. Army Corps of Engineers.

Step 2: Provide early notice to the public and agencies of a Proposed Action in the 100-year floodplain and wetland

A "Public Notice for Early Review of Proposed Activity in a 100-year Floodplain and Wetlands Along Bagpipe Road, Quattlebaum Road and Fairview Road" was published in the Lexington Chronicle on March 4, 2021. The notice targeted local residents, including those in the 100-year

floodplain. The 15-day comment period for the notice expired on March 19, 2021. The early notice publication affidavit is attached.

Lexington County e-mailed the notice to the Lexington County Floodplain Manager, State Coordinator of the South Carolina Flood Mitigation Program, US Fish and Wildlife Service, and US Army Corps of Engineers.

No comments were received.

Step 3: Identify and evaluate practicable alternatives

Due to the location of the existing road, Lexington County identified one alternative to the Proposed Action for impacts to floodplains: the No Action Alternative.

Bagpipe Road is a dirt road that crosses over two perennial water courses: Thrasher Branch and Lightwood Knot Creek. The 100-year floodplain is associated with Lightwood Knot Creek. Portions of the road have drainage ditches along one or both sides of the road. Bagpipe Road is vulnerable to flooding and erosion issues that affect public safety response and access for citizens and cause temporary road closures. Storms in 2015 washed out a crossline culvert pipe under Bagpipe Road near Quattlebaum Road.

Under the No Action Alternative, Bagpipe Road would continue to be vulnerable to flooding and erosion due to storm events. Public safety vehicle access would continue to be impaired. Residents, structures, and infrastructure would continue to be subject to damaging floods, and residents would continue to be exposed to health and safety hazards and economic hardships from flooding. The No Action Alternative would provide no benefit. As a result, the No Action Alternative is not considered practicable.

The Proposed Action is to improve the existing road and drainage along Bagpipe Road. Due to its purpose to improve the existing road, the proposed project is limited to the location of Bagpipe Road. No other locations were considered.

There are no practicable alternatives to the Proposed Action regarding impacts in the floodplain.

Originally, plans were to improve the segment of Bagpipe Road that crosses a dam associated a the pond. This alternative would involve no impact to the wetland associated with Thrasher Branch. However, the changes required to make that segment more resistant to flooding and the resulting ownership and maintenance responsibility issues for an improved dam road resulted in the proposed new alignment and stream crossing.

Step 4: Identify and evaluate the Proposed Action's potential direct and indirect effects associated with occupying or modifying the 100-year floodplain and construction in a wetland. The Proposed Action would result in temporary ground disturbance within the floodplain and wetlands during road improvement activities, including clearing vegetation, grubbing, relocating utility infrastructure, fine grading, and surfacing approximately 1.3 miles of roadway. The improvements to the road, including paving and new drainage features, would remain in place and be permanent following completion of the construction activities. Those changes would allow the

floodplain to return to its current condition and function, with only negligible changes possible to its natural and beneficial values. The Proposed Action may result in permanent disturbance of the wetlands associated with Thrasher Branch and Lightwood Knot Creek, decreasing their natural and beneficial values.

The Proposed Action would not increase floodplain development or occupancy, while it would directly and permanently affect the wetland.

Step 5: Design or modify the Proposed Action to minimize the potential adverse 100-year floodplain and wetland impacts and to restore and preserve the natural and beneficial values

Disturbance of the floodplain by the Proposed Action would occur only during clearing vegetation, grubbing, relocating utility infrastructure, fine grading, and surfacing approximately 1.3 miles of roadway. This temporary disturbance would cease once these activities are completed. The floodplain is previously disturbed in the project area by the existing road, drainage ditches, and utilities. Because the Proposed Action is expected to cause only negligible changes to the natural and beneficial values of the floodplain, no additional measures to address adverse impacts are proposed. The activities under the Proposed Action would preserve the values of the floodplain.

To minimize impacts on the wetlands, Lexington County would undertake the following measures. With the exception of the wetlands associated with Thrasher Branch and Lightwood Knot Creek, the Proposed Action activities that would occur in delineated wetlands would be limited to the existing width of disturbance along Bagpipe Road, wherever possible. For all wetlands and other jurisdictional waters that would be filled or otherwise physically disturbed, Lexington County would obtain permits and agency approvals in accordance with Sections 401 and 404 of the Clean Water Act and implement any mitigation measures required by those permits and approvals. In addition, Lexington County would take precautions during construction to preclude contamination of the wetlands by suspended solids, sediments, or any other environmentally deleterious materials, including but not limited to implementing and maintaining erosion and sedimentation control measures sufficient to prevent deposition of sediment and eroded soil.

Step 6: Reevaluate the Proposed Action and alternatives

Following the analysis under Steps 4 and 5, the Proposed Action is still practicable because it would not substantially alter the floodplain conditions and would involve mitigation measures to preserve the natural and beneficial values of the wetlands. The improvement of the existing road and drainage precludes the Proposed Action from being implemented in another location.

Step 7: Determine no practicable alternative and publish a final notice

As stated under Step 6, there is no practicable alternative to locating the Proposed Action in the 100-year floodplain or wetland.

A "Final Notice and Explanation of Proposed Activity in a 100-year Floodplain and Wetlands Along Bagpipe Road, Quattlebaum Road and Fairview Road" was published in the Lexington Chronicle on June 3, 2021. The notice explained the alternatives to the Proposed Action and presented the reasons that these alternatives are not practicable. The seven-day comment period expired on June 10, 2021. The final notice publication affidavit is attached.

Lexington County e-mailed the notice to the Lexington County Floodplain Manager, State Coordinator of the South Carolina Flood Mitigation Program, US Fish and Wildlife Service, and US Army Corps of Engineers.

No comments were received.

Step 8: Implement the Proposed Action

Lexington County will implement the Proposed Action. Implementation may require additional local and state permits, which could place additional design modifications or mitigation requirements on the project.

The Dispatch-News

A Paid Newspaper of General Circulation in the County of Lexington, SC

I hereby certify that on the dates appearing below, I did publish the attached notice in the Lexington County Chronicle & The Dispatch-News, a newspaper of general circulation in the County of Lexington, State of South Carolina, in accordance with the laws of said county and state.

Publication Dates: 3-04-2021

Lexington County Chronicle & The Dispatch-News

Sworn to before me this 4th day of March, 2021

Jewel Hull

Notary Public for South Carolina

My Comission Expires October 3, 2028



Post Office Box 9 Lexington, SC 29071 (803) 359-7633

Affidavit of Publication

PUBLIC NOTICE

Of Proposed Activity Along Bagpipe Road, Quattlebaum Road and Fairview Road

To: All Interested Agencies, Groups, and ndividuals

This is to give notice that Lexington County, South Carolina has determined that portions of the following proposed action are located in the 100-year floodplain and in National Wetlands Inventory (NWI) wetlands. Lexington County will be identifying and evaluating practicable alternatives and the potential impacts of the floodplain and wetlands along Bagpipe Road, Quattlebaum Road and Fairview Road as required by Section 2(a)(4) of Executive Order 11988 for Floodplain Management and by Section 2(b) of Executive Order 11990 for the Protection of Wetlands, in accordance with U.S. Department of Housing and Urban Development (HUD) regulations found at 24 CFR 55, Subpart C, Procedures for Making Determinations on Floodplain Management and Protection of Wetlands.

Lexington County will regrade, pave, and improve stormwater drainage for approximately 1.3 miles of Bagpipe Road between Quattlebaum Road and Fairview Road (SH 178). The construction activities would include clearing vegetation, grubbing, utility relocation. fine grading, and surfacing approximately 1.3 miles of roadway using aggregate base course and asphalt.

Approximately 0.62 acres of the project area are within the 100-year floodplain according to the Effective Flood Insurance Rate Map (FIRM) Panel 45063C0330J, with all of those acres within Flood Zone A (areas subject to inundation by 1% annual chance flood).

The project area also contains 1.22 acres of wetlands based on the NWI database. Of those, 0.15 acres are freshwater pond and 1.07 acres are freshwater forested/shrub wetland associated with Thrasher Branch and Lightwood Knot Creek

There are three primary purposes for this notice. First, people who may be affected by activities in floodplains and wetlands and those who have an interest in the protection of the natural environment should be given an opportunity to express their concerns and provide information about these areas. Second, an adequate public notice program can be an important public educational tool. The dissemination of information about floodplains and wetlands can facilitate and enhance Federal efforts to reduce the risks associated with the occupancy and modification of these special areas. Third, as a matter of fairness, when the Federal government determines it will participate in actions taking place in floodplains or wetlands, it must inform those who may be put at greater or continued risk.

Additional information is available for public review Monday - Friday, 9:00 A.M. - 4:00 P.M.. at the Lexington County Community Development Department, 212 South Lake Drive #401, Lexington, and online at https://www.lex-co. sc.gov/departments/community-development/ grant-programs/disaster-recovery.

Written comments must be received by Lexington County at the following address on or before March 19, 2021, between the hours of 8:00 A.M. and 5:00 P.M.: Lexington County Community Development Department, 212 South Lake Drive #401, Lexington, SC 29072; Attention: Cindi Hennigan. Comments also may be sent via e-mail to cdcustomerservice@ lex-co.com.

Chronicle

The Dispatch-News

SINCE 1870

A Paid Newspaper of General Circulation in the County of Lexington, SC

I hereby certify that on the dates appearing below, I did publish the attached notice in the Lexington County Chronicle & The Dispatch-News, a newspaper of general circulation in the County of Lexington, State of South Carolina, in accordance with the laws of said county and state.

Publication Dates:
6-3-2021
Mulial Belluse
Lexington County Chronicle
& The Dispatch-News
Sworn to before me this 3rd day of
June, 2021
Jeule Hun
Jewel Hull
Notary Public for South Carolina

My Comission Expires October 3, 2028

Post Office Box 9 Lexington, SC 29071 (803) 359-7633

Affidavit of Publication

FINAL NOTICE AND EXPLANATION OF PROPOSED ACTIVITY IN A 100YEAR FLOODPLAIN AND WETLANDS ALONG BAGPIPE ROAD, QUATTLEBAUM ROAD AND FAIRVIEW ROAD

To: All interested Agencies, Groups, and Individuals his is to give notice that Lexington County, South Carolina, has conducted an evaluation as required by Section 2(a)(4) of Executive Order 11988 for Floodplain Management and by Section 2(b) of Executive Order 11990 for the Protection of Wetlands, in accordance with U.S. Department of Housing and Urban Development (HUD) regulations found at 24 CFR 55, Subpart C, Procedures for Making Determinations on Floodplain Management and Protection of Wetlands.

Lexington County would regrade, pave, and improve storm water drainage for approximately 1.3 miles of Bagpipe Road between Quattlebaum Road and Fairview Road (SH 178). The construction activities would include clearing vegetation, grubbing, utility relocation, fine grading, and surfacing approximately 1.3 miles of roadway using aggregate base course and asphalt. The Proposed Action must be located in a floodplain and wetland because it would improve an existing road that crosses a floodplain and wetlands.

Because the Proposed Action is intended to improve the existing road and drainage along Bagpipe Road, the alternatives available to Lexington County are limited. As a result; Lexington County identified one alternative to the Proposed Action: the No Action Alternative. Under the No Action Alternative, Bagpipe Road would continue to be vulnerable to flooding and erosion due to storm events. Public safety vehicle access would continue to be impaired. Residents, structures, and infrastructure would continue to be subject to damaging floods, and residents would continue to be exposed to health and safety hazards and economic hardships from flooding. The No Action Alternative would provide no benefit. As a result, the No Action Alternative is not considered practicable.

Lexington County has considered the following alternatives and mitigation measures to be taken to minimize adverse impacts and to restore and preserve natural and beneficial

Locating the road and drainage improvements within the floodplain is the only viable option for the rehabilitation of the existing road and maintaining access for local homes and businesses. The no action alternative is also impracticable because it denies access to residents and safety response during storm events.

Bagpipe road would continue to be vulnerable to erosion and washouts.

The road and drainage improvements will have minimal environmental impact because Lexington County would complete a geotechnical investigation and implement all resulting recommended measures regarding slope stability, erosion, and drainage.

No adverse effects are anticipated on the related natural and beneficial functions and values of the floodplain.

Adverse impacts to wetlands could occur

due to the road widening activities. To minimize impacts on the two wetlands, Lexington County would undertake the following measures. Where the Proposed Action activities cross the two wetlands, they would be limited to the existing width of disturbance along Bagpipe Road.

Lexington County would not conduct any activities that directly or indirectly affect wetlands. In addition,

Lexington County would take precautions during construction to preclude contamination of the wetlands by suspended solids, sediments, or any other environmentally deleterious materials, including but not limited to implementing and maintaining erosion and sedimentation control measures sufficient to prevent deposition of sediment and eroded soil.

Lexington County has reevaluated the alternatives to building in the floodplain and has determined that it has no practicable alternative. Environmental files that document compliance with steps 1 through 6 of 24 CFR Part 55 are available for public inspection, review and copying upon request at the times and location in the last paragraph of this notice.

There are three primary purposes for this notice. First, people who may be affected by activities in floodplains and wetlands and those who have an interest in the protection of the natural environment should be given an opportunity to express their concerns and provide information about these areas. Second, an adequate public notice program can be an important public educational tool. The dissemination of information about floodplains and wetlands can facilitate and enhance Federal efforts to reduce the risks associated with the occupancy and modification of these special areas. Third, as a matter of fairness, when the Federal government determines it will participate in actions taking place in floodplains or wetlands, it must inform those who may be put at greater or continued risk.

Written comments must be received by Lexington County at the following address on or before June 10, 2021, between the hours of 8:00 A.M. and 5:00 P.M.: Lexington County Community Development Department, 212 South Lake Drive #401, Lexington, SC 29072; Attention: Sandy Fox. Comments also may be sent via e-mail to odcustomerservice @lex-co.

Date: June 3, 2021

6/3

Appendix G Historic Preservation



County of Lexington

212 South Lake Drive, Ste. 401, Lexington SC 29072 Phone: (803)785-8121 Fax: (803)785-8188

DISASTER RECOVERY PROGRAM

March 30, 2022 VIA E-MAIL

John D. Sylvest, Project Review Coordinator South Carolina Department of Archives and History State Historic Preservation Office 8301 Parklane Road Columbia, SC 29223

Subject: Section 106 Consultation

SC-SHPO Project No. 21-JS0044

CDBG-DR Bagpipe Road Improvements Project—Design Revision

Samaria Vicinity, Lexington County, South Carolina

Dear Mr. Sylvest:

Lexington County, South Carolina, is developing an environmental assessment for a proposed infrastructure improvement project involving 1.3 miles of Bagpipe Road, an existing rural road, to enhance the county's resiliency and to reduce the impacts of major storms on public safety and damage to property. Funding for the county's infrastructure and facilities improvements program has been provided through a U.S. Department of Housing and Urban Development (HUD) Community Development Block Grant – Disaster Recovery (CDBG-DR) program grant. As a direct recipient of a HUD CDBG-DR grant, the county has assumed, pursuant to 24 CFR Part 58, responsibility for the federal agency's obligations to address various environmental and related laws, including Section 106 of the National Historic Preservation Act of 1966, as amended.

In February 2021, the county, through its consultant, Tetra Tech, Inc., provided information on the proposed improvements to Bagpipe Road, which were then limited to a project area with a maximum width of 50 feet on either side of the centerline of the existing road (previous submittal and correspondence is attached). On February 23, 2021, the South Carolina State Historic Preservation Office (SC SHPO) concurred that the undertaking as then proposed would result in no historic properties affected pursuant to Section 106 and 36 CFR 800.5. Since that consultation, we have determined that it is necessary to relocate a section of Bagpipe Road off an earthen dam or dike that impounds a pond on Thrasher Branch Pond in the middle portion of the project area and re-route it a short distance to the east beyond the foot of the dam. As a result, the project area has been expanded over a distance of 2,100 feet (0.4 mile) by 150 feet, so this section of the project area is now 250 feet wide. The final alignment, comprising a two-lane road on a low fill prism, with one to three prefabricated box culverts to carry Thrasher Branch under Bagpipe Road, will occupy a 50-foot right-of-way within the expanded section of the project area, and permanent disturbances will be limited to the 50-foot corridor.

The expanded project area crosses moderately sloping, excessively drained terrain at its southern end, and then level to gently sloping, moderately well drained terrain on either side of Thrasher Branch. Very poorly drained soils in an area of wooded wetland extends from 250 feet south of the stream to 100 feet north of it. Available information does not indicate the presence of any landforms in the vicinity of the stream, such as well-drained benches or terraces that would represent areas of elevated archaeological sensitivity within the expanded project area. There are no recorded prehistoric archaeological sites within at least 1 mile of the expanded project area. Review of historic maps and aerial photographs indicates that Thrasher Branch Pond was created after 1943 and before 1955. The pond appears to have been constructed for agricultural and/or recreational purposes and was not associated with small-scale water-powered industry. No houses or other buildings are documented as historically situated in or adjacent to the expanded project area. This information indicates that it is unlikely that either prehistoric or historic archaeological deposits are present in the expanded project area.

On this basis, Lexington County concludes that the proposed expansion of the project area in the vicinity of Thrasher Branch is unlikely result in adverse effects to archaeological or historical resources that are potentially eligible for the National Register of Historic Places (NRHP) in the expanded section. A finding of no historic properties affected for the project therefore remains appropriate, and no further cultural resources investigations are judged to be warranted. This letter requests review of the accompanying report and concurrence with our no effects finding, in accordance with 36 CFR 800, the enabling regulations for Section 106.

We would appreciate a response at your earliest opportunity.

Please contact me with your comments or any questions at sfox@lex-co.com or at the address in the letterhead.

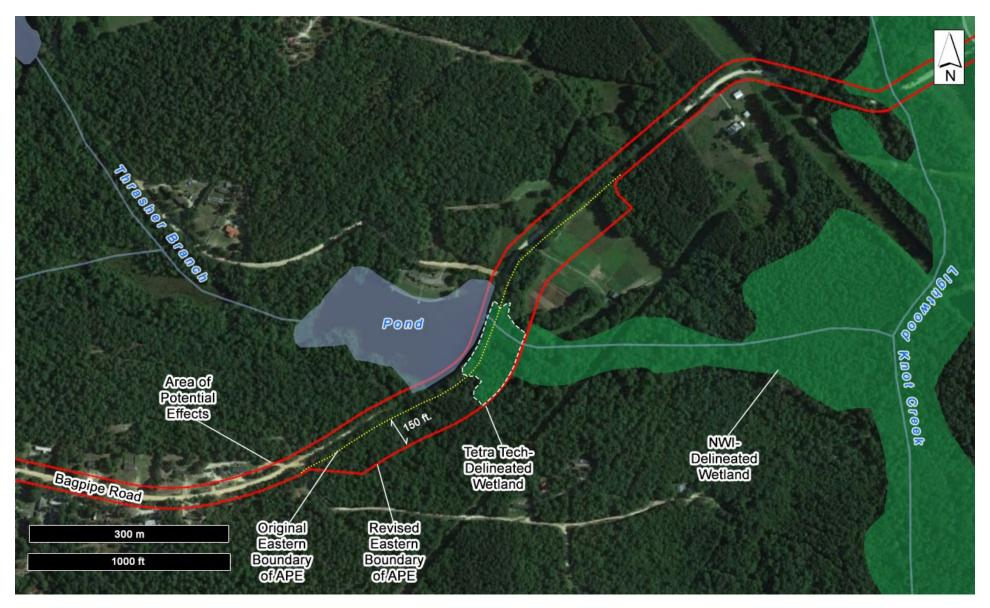
Sincerely yours,

Grants Manager

Attachments (2):

A-Location Map

B-Previous submittal and correspondence



Attachment A. Map of the central portion of the Bagpipe Road Improvement Project in western Lexington County, SC, showing expanded project area section, which is begins approximately 0.45 mile east of Fairview Road (US Highway 178) and ends approximately 0.45 mile west of Quattlebaum Road.



State Historic Preservation Office

South Carolina Department of Archives and History 8301 Parklane Road | Columbia, SC | 29223 scdah.sc.gov

SECTION 106 PROJECT REVIEW FORM

Section 106 of the National Historic Preservation Act, and the <u>implementing regulations at 36 CFR 800</u>, requires the South Carolina State Historic Preservation Office (SHPO) to review all projects/undertakings that are federally funded, licensed, permitted, or assisted. The responsibility for preparing review documentation pursuant to 36 CFR 800.11, including the identification of historic properties and the assessment of effects resulting from the undertaking, rests with the federal agency or its delegated authority (including applicants). Consultation with the SHPO is NOT a substitution for consultation with appropriate Native American tribes or other participants who are entitled to comment on the Section 106 process (per 36 CFR 800.2).

For guidance regarding this Form or the Section 106 review process, please visit our Review and Compliance Program website.

STATUS UF PRUJECT (check one)					
[] Federal Undertaking Anticipated (You are applying for Federal assistance)					
[] Federal Undertaking Established (You have received Federal assistance)					
[] Due Diligence Project (No anticipated Federal assistance)					
[] Additional Information for Previous Project Submission (SHPO Project No.)					
GENERAL INFORMATION					
1. Project Name:					
2. City/Town:	3. County:				
4. Federal Agency (providing funds, license, permit, or assistance):					
· · · · · · · · · · · · · · · · · · ·					
5. Agency Contact Name:	Email:				
Address:		Phone:			
6. Federal Agency Delegated Authority (includes Applicants):					
Delegated Authority Contact Name:	Email:				
Address:		Phone:			
7. Consultant for the Agency/Delegated Authority:					
Consultant Contact Name:	Email:				
Address:		Phone:			

PROJECT DESCRIPTION

THOUSE TELEVISION THEN
 Indicate the type of project (new construction, rehabilitation, replacement/repair, demolition, relocation, acquisition, infrastructure, other) and provide a detailed description of the proposed project, including related activities (staging areas, temporary roads, excavations, etc.), which will be carried out in conjunction with the project. Attach additional pages if necessary. If a detailed scope of work is not available yet, please explain and include all preliminary information:
2. Describe the length, width, and depth of all proposed ground disturbing activities, as applicable (defined as any construction activity that affects the soil within a project area, including excavating, digging, trenching, drilling, augering, backfilling, clearing, or grading):
3. Will this project involve phases of construction? If so, please describe the work to be conducted under each phase.
4. How many acres are in the project area? For building rehabilitation projects, list the building's approximate square footage.
5. Describe the current land use and conditions within and immediately adjacent to the project area (e.g. farmland, forest, developed, etc.) as well as prior land use and previous disturbances within and immediately adjacent to the project area (e.g. grading, plowing, mining, timbering, housing, commercial, industrial, road or other construction, draining, etc.).
DETERMINING THE AREA OF POTENTIAL EFFECTS (APE)

All projects/undertakings have an APE. The APE is the geographic area or areas within which a project/undertaking may directly or indirectly cause changes in the character or use of historic properties, if such properties exist. These changes can be direct (physical) or indirect (visual, noise, vibration) effects. The APE varies with the project type and should factor in the setting, topography, vegetation, existing and planned development, and orientation of resources to the project. For example, if your project includes:

- Rehabilitation, demolition, or new construction then your APE might be the building or property itself and the surrounding properties with a view of the project.
- Road/Highway construction or improvements, streetscapes, etc., then the APE might be the length of the project corridor and the surrounding properties/setting with a view of the project.
- Above-ground utilities, such as water towers, pump stations, retention ponds, transmission lines, etc., then your APE might be the area of ground disturbance and the surrounding properties/setting with a view of the project.
- Underground utilities, then your APE might be the area of ground disturbance and the setting of the project.
- 6. Provide a written description of the Area of Potential Effect (APE).

IDENTIFICATION OF HISTORIC PROPERTIES

National Register of Historic Places (NRHP). 7. Is the project located within or adjacent to a property or historic district listed in or eligible for listing in the NRHP? []YES [] NO If yes, provide the name of the property or district: 8. Are there any buildings or structures that are 50 years old or older within the project APE? []YES [] NO If yes, provide approximate age: 9. Are any of the buildings or structures in Question 8 listed in or eligible for listing in the NRHP? If yes, identify the properties by name, address, or SHPO site survey number. If no, provide an explanation as to why []YES the properties are not eligible for the NRHP. 10. List all historical societies, local governments, members of the public, Indian tribes, and any other sources consulted in addition to the SHPO to identify known and potential historic properties and note any comments received. 11. Does the landowner know of any archaeological resources found within the APE? []YES [] DO NOT KNOW [] NO If yes, please describe: 12. Has a cultural resources and/or a historic properties identification survey been conducted in the APE? []YES [] NO [] DO NOT KNOW If yes, provide the title, author, and date of the report(s): 13. Based on the information contained in questions 7 - 12, please check one finding: [] Historic Properties are present in the APE [] Historic Properties are not present in the APE ASSESSMENT OF PROJECT EFFECT PLEASE CHOOSE ONE DETERMINATION: [] No Historic Properties Affected (i.e., none are present or they are present but the project will have no effect upon them) [] No Adverse Effect on historic properties (i.e., historic properties are present but will not be adversely effected) Adverse Effect on historic properties (i.e., historic properties are present and will be adversely effected) Due Diligence Project (An effect determination does not apply due to no federal involvement) Please explain the basis for you determination. If No Adverse Effect or Adverse Effect, explain why the Criteria of Adverse Effect (found at 36

CFR 800.5(a)(1) were found not applicable, or applicable, including any conditions on the project to avoid or minimize potential adverse

effects, or efforts taken to avoid or minimize potential adverse effects.

A historic property is defined as any prehistoric or historic district, site, building, structure, or object listed in or eligible for listing in the

SUBMITTAL CHECKLIST -- Did you provide the following documentation?

A completed Section 106 Project Review Form:

- The Form must be completed in its entirety, as it is not the SHPO's responsibility to identify historic properties or to make a determination of effect of the undertaking on historic properties.
- The appropriate federal agency information must be indicated on the Form. Contact the federal agency requiring consultation with the SHPO for this information. For US Housing and Urban Development projects under 24 CFR 58, the local government is the federal agency/responsible entity.
- Include email contact information for all parties that are to receive our response via email. We no longer respond via mailed hard copy, unless requested.
- One (1) Project Review Form may be utilized for batching undertakings that are duplicative in scope and within geographic areas no larger than a single county.
- The Form is a fillable PDF, but you may also print and complete by hand. A double-sided print is acceptable.

Map(s) indicating:

- The precise location of the project and extent of the Area of Potential Effect (APE), not too zoomed in or out in scale.
- Include a subscriber or public view SC ArchSite (GIS) map indicating the precise location of the project and extent of the APE.
 SC ArchSite is an online inventory of all known cultural resources in South Carolina. SC ArchSite can be directly accessed at http://www.scarchsite.org/default.aspx.
- In urban areas, a detailed city map and/or parcel map.

Current, high resolution color photographs (2 photos max per page) illustrating:

- For all projects, views to and from the overall project location and extent of the Area of Potential Effect (APE), showing the relationship to adjacent buildings, structures, or sites.
- For new construction or projects including ground disturbing activities, ground and/or aerial views documenting previous ground disturbance and existing site conditions.
- For building or structure rehabilitation projects, full views of each side (if possible), views of important architectural details, and views of areas that will be affected by proposed alterations or rehabilitation work to the exterior or interior.
- Photographs must describe or label the views presented, or be keyed to a site map.
- Black and white photocopied, unclear, thumbnail, or obstructed view photographs are not acceptable.

Project plans (if applicable and available) including:

- Scopes of work and/or project narratives
- Site plans or sketches (existing vs proposed)
- Project drawings and specifications for work on a historic building or structure
- Elevations

Our ability to complete a timely project review largely depends on the quality and detail of the documentation submitted. If insufficient documentation is provided we may need to request additional materials, which will prolong the review process. For complex projects, some may find it advantageous to hire a preservation professional with expertise in history, architectural history and/or archaeology.

NOTE: If the project involves the rehabilitation of a building or structure listed in or eligible for listing in the National Register of Historic Places, please complete and submit the Historic Building Supplement in addition to this Form.

When planning to submit a project for review, please remember that our office has 30 calendar days per regulations from the date of receipt to review federal projects and 45 days per SHPO policy to review due diligence projects.

Please **DO NOT** send Project Review Forms by email or fax. We recommend that you use certified mail, FedEx, or UPS to determine if your project has been delivered.

Please send this completed Form along with supporting documentation to:

Review & Compliance Program, SC Department of Archives & History, 8301 Parklane Road, Columbia, SC 29223



February 23, 2021

Christopher L. Borstel, Ph.D., RPA Historic Preservation Specialist / Archaeologist Tetra Tech, Inc. chris.borstel@tetratech.com

Re: Bagpipe Road Improvements Project

Samaria, Lexington County, South Carolina

SHPO Project No. 21-JS0044

Dear Mr. Borstel:

Thank you for your February 11, 2021 letter and project review submittal, which we received electronically on February 11, 2021, regarding the above referenced proposed undertaking. We also received a Section 106 Project Review Form, project description, photographs, and maps as supporting documentation. The State Historic Preservation Office is providing comments to Lexington County and the U.S. Department of Housing and Urban Development (HUD) pursuant to Section 106 of the National Historic Preservation Act and its implementing regulations, 36 CFR 800. Consultation with the SHPO is not a substitution for consultation with Tribal Historic Preservation Offices, other Native American tribes, local governments, or the public.

Based on the description of the proposed undertaking's Area of Potential Effect (APE) and the identification of historic properties within the APE, our office concurs that no properties listed in or eligible for listing in the National Register of Historic Places will be affected by this undertaking.

If archaeological materials are encountered during construction, the procedures codified at 36 CFR 800.13(b) will apply. Archaeological materials consist of any items, fifty years old or older, which were made or used by man. These items include, but are not limited to, stone projectile points (arrowheads), ceramic sherds, bricks, worked wood, bone and stone, metal and glass objects, and human skeletal materials. The federal agency or the applicant receiving federal assistance should contact our office immediately.

Please refer to SHPO Project Number 21-JS0044 in any future correspondence regarding this project. If you have any questions, please contact me at (803) 896-6129 or jsylvest@scdah.sc.gov.

Sincerely,

'John D. Sylvest'

Project Review Coordinator State Historic Preservation Office



February 11, 2021

John D. Sylvest, Project Review Coordinator South Carolina Department of Archives and History State Historic Preservation Office (SHPO) 8301 Parklane Road Columbia, SC 29223

Subject: Section 106 Consultation

CDBG-DR Bagpipe Road Improvements Project Samaria Vicinity, Lexington County, South Carolina

Dear Mr. Sylvest:

Under contract to Lexington County, South Carolina, Tetra Tech, Inc. (Tetra Tech), is developing an environmental assessment for a proposed infrastructure improvement project involving an existing rural road to enhance the county's resiliency and to reduce the impacts of major storms on public safety and damage to property.

Funding for the county's infrastructure and facilities improvements program has been provided through a U.S. Department of Housing and Urban Development (HUD) Community Development Block Grant – Disaster Recovery (CDBG-DR) program grant. As a direct recipient of a HUD CDBG-DR grant, the county has assumed, pursuant to 24 CFR Part 58, responsibility for the federal agency's obligations to address various environmental and related laws, including Section 106 of the National Historic Preservation Act of 1966, as amended.

Bagpipe Road is a two-lane dirt road in southwestern Lexington County. Heavy rainfall from Hurricane Joaquin in October 2015 caused a major washout of the road, rendering it impassable by emergency vehicles and other traffic for many months until the damage was repaired. The proposed improvements to Bagpipe Road involve an approximately 1.3-mile section of the road between Fairview Road (U.S. Highway 178) and Quattlebaum Road, 1.7 miles north-northwest of Exit 39 of Interstate 20. Improvements will include acquisition of right-of-way (ROW), regrading, paving, erosion repair, slope stabilization, drainage improvements, and, as necessary, relocation of utility lines. Maps in Attachment A depict the location of the road. Attachment B is a project description, while Attachment C includes selected street-level views of the project corridor from Google Earth.

Situated in the Sandhills region of South Carolina's Upper Coastal Plain physiographic province, the project area crosses moderately well drained to excessively drained soils (comprising in combination over 80 percent of the local soils), with small areas of very poorly drained soils only along Thrasher Branch and Lightwood Knot Creek. Historical maps and aerial photographs show that Bagpipe Road was in existence by the late 1930s, but approximately 55 percent of the present alignment was established in the 1950s after Thrasher Branch was dammed to create the 7-acre pond immediately southwest of the road's intersection with Brightleaf Road.

Page 2

Bagpipe Road appears to average around 20 feet wide, with its shoulders cleared of vegetation to variable widths. Drainage ditches flank the road along some sections, and the road crosses the detention berm/dam of the Thrasher Branch dam for a distance of approximately 630 feet (0.12 mile).

Review of archaeological site and historic property inventories using the South Carolina State Historic Preservation Office's (SHPO) online SCArchSite Geographic Information System found that there are no recorded archaeological sites within approximately 1 mile of the project area and that the nearest property listed on or eligible for the National Register of Historic Places (NRHP), the NRHP-eligible Kneece's Grocery (Property No. 340 0627), is 2.9 miles west-southwest of the Fairview Road end of the project area. All extant houses along Bagpipe Road were erected since 1995, based upon a review of aerial imagery dating to 1961 and 1962, the 1986 edition of the Steedman, SC, USGS 7.5-minute series quadrangle map (based on aerial photographs of 1981), and aerial imagery from 1995 and later available on Google Earth. All or nearly all the dwellings adjacent to the project area appear to be manufactured housing units (mobile homes or prefabricated homes).

On balance, the setting of the project and the history of local development suggest that it is unlikely that the proposed improvements will adversely affect any archaeological or historical resources that are potentially eligible for the NRHP. Tetra Tech therefore recommends a finding of no historic properties affected for the project, so no further cultural resources investigations are judged to be warranted.

This letter requests review and concurrence with this recommended finding pursuant to Section 106 and its enabling regulations, 36 CFR Part 800. We would appreciate a response at your earliest opportunity. Should you require additional information on this project, please feel free to contact me at chris.borstel@tetratech.com.

Sincerely yours,

Christopher L. Borstel, Ph.D., RPA

Historic Preservation Specialist / Archaeologist

Attachments

A - Maps

B - Project Description

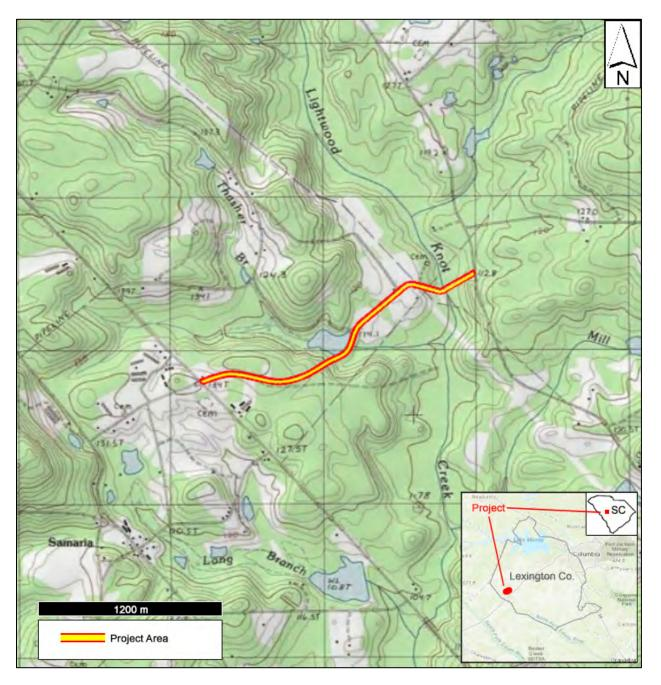
C – Project Area Streetviews

Copy - EA file

Attachment A Maps

Attachment A

Project: CDBG-DR Bagpipe Road Improvements Project Address: Fairview Road to Quattlebaum Road



Project Location on a Portion of the Steedman, SC, USGS 7.5-Minute Series Quadrangle Map (1988 Edition)

BASE IMAGE SOURCE: GOOGLE EARTH

Attachment A

roject: CDBG-DR Bagpipe Road Improvements Project Address: Fairview Road to Quattlebaum Road



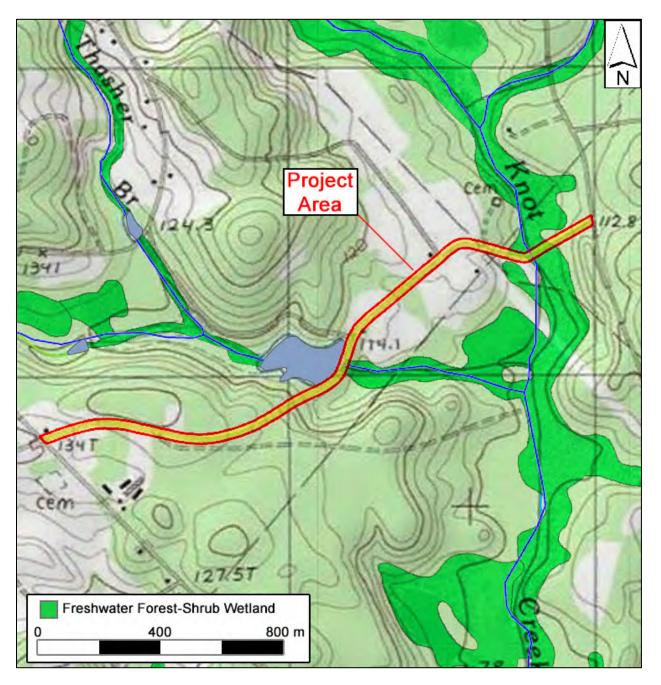
Project Location on the South Carolina SHPO's GIS Application

There are no inventoried resources within this map frame.

BASE IMAGE SOURCE: SC SHPO ARCSIITE v. 3.2

Attachment A

Project: CDBG-DR Bagpipe Road Improvements Project Address: Fairview Road to Quattlebaum Road

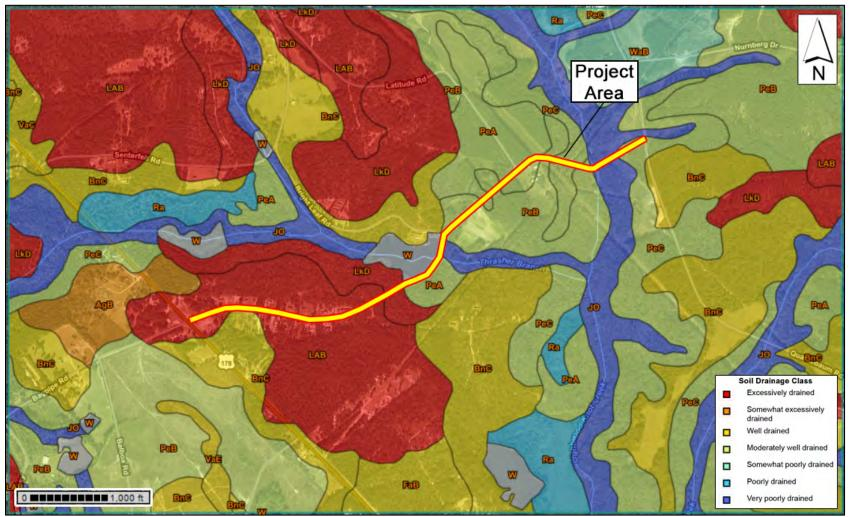


National Wetland Inventory (NWI) Mapping in the Project Vicinity

SOURCE: NWI (2021) ON USGS STEDMAN, SC, USGS 7.5-MINUTE SERIES QUADRANGLE MAP (1988 EDITION)

Attachment A

Project: CDBG-DR Bagpipe Road Improvements Project Address: Fairview Road to Quattlebaum Road



Soils Map of Project Vicinity Emphasizing Drainage Class

<u>Key</u>: Alaga loamy sand, 0 to 4 percent slopes (**AgB**); Blaney sand, 2 to 10 percent slopes (**BnC**); Fuquay loamy sand, 0 to 6 percent slopes (**FaB**); Johnston soils (**JO**); Lakeland soils, undulating (**LAB**); Lakeland sand, 6 to 15 percent slopes (**LkD**); Pelion loamy sand, 0 to 2 percent slopes (**PeA**); Pelion loamy sand, 2 to 6 percent slopes (**PeB**); Pelion loamy sand, 6 to 10 percent slopes (**PeC**); Rains sandy loam (**Ra**); Vaucluse loamy sand, 6 to 10 percent slopes (**VaC**); Vaucluse loamy sand, 10 to 25 percent slopes (**VaE**); Water (**W**); Wahee sandy loam, 0 to 4 percent slopes (**WaB**).

Attachment B

Project Description

Attachment B

Project: CDBG-DR Bagpipe Road Improvements Project Address: Fairview Road to Quattlebaum Road

Project Location:

The proposed project will improve the resiliency of a section of Bagpipe Road, approximately 5.1 miles southeast of Batesburg-Leesville, and 1.7 miles west-northwest of Exit 39 of Interstate 20, Lexington County, South Carolina. Bagpipe Road is a dirt road that runs northeast-southwest between Samaria Highway and Quattlebaum Road. The proposed project begins at Fairview Road (U.S. Highway 178) (33.835436°, -81.473162°) and ends at Quattlebaum Road (33.841818°, -81.453944°).

Description of the Proposed Project:

The proposed project involves regrading and paving approximately 1.3 miles of Bagpipe Road. Currently, Lexington County does not have a uniform, dedicated, right-of-way (ROW) along this road. A new 50-foot ROW (25 feet on either side of the road center) would be acquired for the improved road. The improved road will generally follow the existing alignment. Additional ROW may be needed for drainage easements along certain portions of the road; these easements are estimated to add an additional 25 feet on either side of the road centerline. This 100-foot-wide project corridor is expected to encompass all project activity areas, including those needed for staging equipment, vehicles, and supplies.

Lexington County anticipates that construction activities will include clearing vegetation, grubbing, relocating utility infrastructure, fine grading, and surfacing approximately 1.3 miles of roadway using 2-inch Hot Mix Asphalt Surface Course Type C and 6-inch Graded Aggregate Base Course. The new road and associated drainage will be designed and constructed to carry a 25-year storm event. Where needed, the project will also involve erosion repairs and slope stabilization. The depth of disturbance is expected to be no more than 6 feet below the current ground surface.

The proposed improvements are expected to involve minimal changes to the existing designs of the Fairview Road and Quattlebaum Road intersections. Subject to approval by the South Carolina Department of Transportation, there would be no new turn lanes or acceleration/deceleration lanes. If necessary, detour plans for resident and emergency access will be determined during design phase.

Modification of existing utilities, including movement of existing lines, will be coordinated with the utility providers. Easements for utilities would be the responsibility of the individual utility providers.

Statement of Purpose and Need for the Proposal:

Bagpipe Road is vulnerable to flooding and erosion issues that affect public safety response and access for citizens and cause temporary road closures. Storms in 2015 washed out a crossline culvert pipe under Bagpipe Road near Quattlebaum Road. The purpose of the proposed project is to mitigate the effects of future flooding and erosion issues by stabilizing the road surface and improving existing storm drainage features. This will limit the number of temporary road closures affecting public safety response and access for residents. Without the proposed project, Bagpipe Road would remain vulnerable to flooding and erosion.

Attachment B

Project: CDBG-DR Bagpipe Road Improvements Project Address: Fairview Road to Quattlebaum Road

Existing Conditions and Trends:

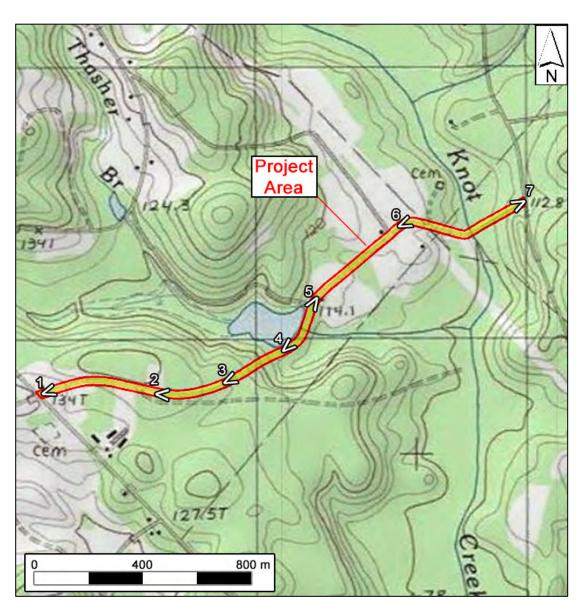
Bagpipe Road is a dirt road that runs southwest to northeast between Samaria Highway (also known as the Old Charlestown Road) and Quattlebaum Road. The road crosses over two perennial water courses: Thasher Branch and Lightwood Knot Creek. The road borders an artificial pond on Thrasher Branch approximately 3,000 feet east-northeast of Fairview Road. The road is graded and is wide enough for two vehicles to pass each other. Portions of the road have drainage ditches along one or both sides of the road. The disturbed area is estimated to be up to 26 feet wide along the existing road corridor.

Historical U.S. Geological Survey (USGS) topographic and South Carolina Department of Transportation county highway maps and historical aerial imagery curated by the USGS indicates that Bagpipe Road was in existence between Fairview and Quattlebaum Roads by the late 1930s. However, approximately 55 percent of the present alignment of the road between these points was shifted by up to 750 feet (primarily to the south) when Thrasher Branch was dammed sometime between 1951 and 1961. The principal relocated sections of the road were from approximately 0.11 to 0.72 mile of the present road northeast of Fairview Road, which shifted the road onto its present alignment over the impoundment berm at the Thrasher Branch pond, and from 1.02 to 1.16 miles northeast of Fairview Road, which replaced a sharp 90-degree turn in the road with a more gentle curve. All extant houses along Bagpipe Road appear to have been erected since 1995, based upon a review of aerial imagery dating to 1961 and 1962, the 1986 edition of the *Steedman, SC*, USGS 7.5-minute series quadrangle map (itself based on aerial photographs of 1981), and aerial imagery from 1995 and later available on Google Earth.

Attachment C Project Area Streetviews

Attachment C

Project: CDBG-DR Bagpipe Road Improvements Project Address: Fairview Road to Quattlebaum Road



Locations of Google Earth streetview images of Bagpipe Road taken in October 2007. Open ends of vees indicate directions of views.

Attachment C



Photo 1. Google Earth streetview of Bagpipe Road 0.0 mile east of Fairview Road (U.S. 178), looking east-northeast in October 2007. Red lines mark approximate boundaries of the 100-foot-wide corridor centered on the road.

Attachment C



Photo 2. Google Earth streetview of Bagpipe Road 0.3 mile east of Fairview Road (U.S. 178), looking east in October 2007. Red lines mark approximate boundaries of the 100-foot-wide corridor centered on the road.

Attachment C



Photo 3. Google Earth streetview of Bagpipe Road 0.4 mile east of Fairview Road (U.S. 178), looking northeast in October 2007. Red lines mark approximate boundaries of the 100-foot-wide corridor centered on the road.

Attachment C



Photo 4. Google Earth streetview of Bagpipe Road 0.6 mile east of Fairview Road (U.S. 178), looking northeast in October 2007. Red lines mark approximate boundaries of the 100-foot-wide corridor centered on the road. Artificial pond on Thrasher Branch is to the left.

Attachment C




Photo 5. Google Earth streetview of Bagpipe Road 0.7 miles east of Fairview Road (U.S. 178), looking southwest in October 2007. Red line marks approximate western boundary of the 100-foot-wide corridor centered on the road. Intersection of Brightleaf Road is at center.

Attachment C



Photo 6. Google Earth streetview of Bagpipe Road 1.0 mile east of Fairview Road (U.S. 178), looking northeast in October 2007. Red lines mark approximate boundaries of the 100-foot-wide corridor centered on the road. View shows road crossing an electrical utility corridor.

Attachment C



Photo 7. Google Earth streetview of Bagpipe Road at Quattlebaum Road, 1.3 miles east of Fairview Road (U.S. 178), looking southwest in October 2007. Red lines mark approximate boundaries of the 100-foot-wide corridor centered on the road.



State Historic Preservation Office

South Carolina Department of Archives and History 8301 Parklane Road | Columbia, SC | 29223 scdah.sc.gov

SECTION 106 PROJECT REVIEW FORM

Section 106 of the National Historic Preservation Act, and the <u>implementing regulations at 36 CFR 800</u>, requires the South Carolina State Historic Preservation Office (SHPO) to review all projects/undertakings that are federally funded, licensed, permitted, or assisted. The responsibility for preparing review documentation pursuant to 36 CFR 800.11, including the identification of historic properties and the assessment of effects resulting from the undertaking, rests with the federal agency or its delegated authority (including applicants). Consultation with the SHPO is NOT a substitution for consultation with appropriate Native American tribes or other participants who are entitled to comment on the Section 106 process (per 36 CFR 800.2).

For guidance regarding this Form or the Section 106 review process, please visit our Review and Compliance Program website.

STATUS UF PRUJECT (check one)								
[] Federal Undertaking Anticipated (You are applying for Federal assistance] Federal Undertaking Anticipated (You are applying for Federal assistance)							
[] Federal Undertaking Established (You have received Federal assistance)								
[] Due Diligence Project (No anticipated Federal assistance)								
[] Additional Information for Previous Project Submission (SHPO Project N)							
GENERAL INFORMATION								
1. Project Name:								
2. City/Town:	3. County:							
4. Federal Agency (providing funds, license, permit, or assistance):								
5. Agency Contact Name:	Email:							
Address:		Phone:						
6. Federal Agency Delegated Authority (includes Applicants):								
Delegated Authority Contact Name:	Email:							
Address:		Phone:						
7. Consultant for the Agency/Delegated Authority:								
Consultant Contact Name:	Email:							
Address:		Phone:						

PROJECT DESCRIPTION

TROOLST BESCRIFTION
 Indicate the type of project (new construction, rehabilitation, replacement/repair, demolition, relocation, acquisition, infrastructure, other) and provide a detailed description of the proposed project, including related activities (staging areas, temporary roads, excavations, etc.), which will be carried out in conjunction with the project. Attach additional pages if necessary. If a detailed scope of work is not available yet, please explain and include all preliminary information:
2. Describe the length, width, and depth of all proposed ground disturbing activities, as applicable (defined as any construction activity that affects the soil within a project area, including excavating, digging, trenching, drilling, augering, backfilling, clearing, or grading):
3. Will this project involve phases of construction? If so, please describe the work to be conducted under each phase.
4. How many acres are in the project area? For building rehabilitation projects, list the building's approximate square footage.
5. Describe the current land use and conditions within and immediately adjacent to the project area (e.g. farmland, forest, developed, etc.) as well as prior land use and previous disturbances within and immediately adjacent to the project area (e.g. grading, plowing, mining, timbering, housing, commercial, industrial, road or other construction, draining, etc.).
DETERMINING THE AREA OF POTENTIAL EFFECTS (APE)

All projects/undertakings have an APE. The APE is the geographic area or areas within which a project/undertaking may directly or indirectly cause changes in the character or use of historic properties, if such properties exist. These changes can be direct (physical) or indirect (visual, noise, vibration) effects. The APE varies with the project type and should factor in the setting, topography, vegetation, existing and planned development, and orientation of resources to the project. For example, if your project includes:

- Rehabilitation, demolition, or new construction then your APE might be the building or property itself and the surrounding properties with a view of the project.
- Road/Highway construction or improvements, streetscapes, etc., then the APE might be the length of the project corridor and the surrounding properties/setting with a view of the project.
- Above-ground utilities, such as water towers, pump stations, retention ponds, transmission lines, etc., then your APE might be the area of ground disturbance and the surrounding properties/setting with a view of the project.
- Underground utilities, then your APE might be the area of ground disturbance and the setting of the project.
- 6. Provide a written description of the Area of Potential Effect (APE).

IDENTIFICATION OF HISTORIC PROPERTIES

National Register of Historic Places (NRHP). 7. Is the project located within or adjacent to a property or historic district listed in or eligible for listing in the NRHP? []YES [] NO If yes, provide the name of the property or district: 8. Are there any buildings or structures that are 50 years old or older within the project APE? []YES [] NO If yes, provide approximate age: 9. Are any of the buildings or structures in Question 8 listed in or eligible for listing in the NRHP? If yes, identify the properties by name, address, or SHPO site survey number. If no, provide an explanation as to why []YES the properties are not eligible for the NRHP. 10. List all historical societies, local governments, members of the public, Indian tribes, and any other sources consulted in addition to the SHPO to identify known and potential historic properties and note any comments received. 11. Does the landowner know of any archaeological resources found within the APE? []YES [] DO NOT KNOW [] NO If yes, please describe: 12. Has a cultural resources and/or a historic properties identification survey been conducted in the APE? []YES [] NO [] DO NOT KNOW If yes, provide the title, author, and date of the report(s): 13. Based on the information contained in questions 7 - 12, please check one finding: [] Historic Properties are present in the APE [] Historic Properties are not present in the APE ASSESSMENT OF PROJECT EFFECT PLEASE CHOOSE ONE DETERMINATION: [] No Historic Properties Affected (i.e., none are present or they are present but the project will have no effect upon them) [] No Adverse Effect on historic properties (i.e., historic properties are present but will not be adversely effected) Adverse Effect on historic properties (i.e., historic properties are present and will be adversely effected) Due Diligence Project (An effect determination does not apply due to no federal involvement)

Please explain the basis for you determination. If No Adverse Effect or Adverse Effect, explain why the Criteria of Adverse Effect (found at $\underline{36}$ CFR 800.5(a)(1) were found not applicable, or applicable, including any conditions on the project to avoid or minimize potential adverse

effects, or efforts taken to avoid or minimize potential adverse effects.

A historic property is defined as any prehistoric or historic district, site, building, structure, or object listed in or eligible for listing in the

SUBMITTAL CHECKLIST -- Did you provide the following documentation?

A completed Section 106 Project Review Form:

- The Form must be completed in its entirety, as it is not the SHPO's responsibility to identify historic properties or to make a determination of effect of the undertaking on historic properties.
- The appropriate federal agency information must be indicated on the Form. Contact the federal agency requiring consultation with the SHPO for this information. For US Housing and Urban Development projects under 24 CFR 58, the local government is the federal agency/responsible entity.
- Include email contact information for all parties that are to receive our response via email. We no longer respond via mailed hard copy, unless requested.
- One (1) Project Review Form may be utilized for batching undertakings that are duplicative in scope and within geographic areas no larger than a single county.
- The Form is a fillable PDF, but you may also print and complete by hand. A double-sided print is acceptable.

Map(s) indicating:

- The precise location of the project and extent of the Area of Potential Effect (APE), not too zoomed in or out in scale.
- Include a subscriber or public view SC ArchSite (GIS) map indicating the precise location of the project and extent of the APE.
 SC ArchSite is an online inventory of all known cultural resources in South Carolina. SC ArchSite can be directly accessed at http://www.scarchsite.org/default.aspx.
- In urban areas, a detailed city map and/or parcel map.

Current, high resolution color photographs (2 photos max per page) illustrating:

- For all projects, views to and from the overall project location and extent of the Area of Potential Effect (APE), showing the relationship to adjacent buildings, structures, or sites.
- For new construction or projects including ground disturbing activities, ground and/or aerial views documenting previous ground disturbance and existing site conditions.
- For building or structure rehabilitation projects, full views of each side (if possible), views of important architectural details, and views of areas that will be affected by proposed alterations or rehabilitation work to the exterior or interior.
- Photographs must describe or label the views presented, or be keyed to a site map.
- Black and white photocopied, unclear, thumbnail, or obstructed view photographs are not acceptable.

Project plans (if applicable and available) including:

- Scopes of work and/or project narratives
- Site plans or sketches (existing vs proposed)
- Project drawings and specifications for work on a historic building or structure
- Elevations

Our ability to complete a timely project review largely depends on the quality and detail of the documentation submitted. If insufficient documentation is provided we may need to request additional materials, which will prolong the review process. For complex projects, some may find it advantageous to hire a preservation professional with expertise in history, architectural history and/or archaeology.

NOTE: If the project involves the rehabilitation of a building or structure listed in or eligible for listing in the National Register of Historic Places, please complete and submit the Historic Building Supplement in addition to this Form.

When planning to submit a project for review, please remember that our office has 30 calendar days per regulations from the date of receipt to review federal projects and 45 days per SHPO policy to review due diligence projects.

Please **DO NOT** send Project Review Forms by email or fax. We recommend that you use certified mail, FedEx, or UPS to determine if your project has been delivered.

Please send this completed Form along with supporting documentation to:

Review & Compliance Program, SC Department of Archives & History, 8301 Parklane Road, Columbia, SC 29223



Tribal Directory Assessment Information



Contact Information for Tribes with Interests in Lexington County, South Carolina

	Tribal Name Coun					County Name					
-	Catawba Indian Nation	Catawba Indian Nation Lexington									
Contac	Name	Title	Mailing Address	Work Phone	Fax Number	Cell Phone	Email Address	URL			
Dr. W	enonah G. Haire	THPO and Catawba Cultural Center Executive Director	1536 Tom Steven Road Rock Hill, SC 29730	(803) 328-2427 ext. 224	(803) 328-5791		wenonah.haire@catawba.com	http://www.catawbaindian.net/			
Bill H	arris	Chief	996 Avenue of the Nations Rock Hill, SC 29730	(803) 366-4792	(803) 327-4853		bill.harris@catawbaindian.net	http://www.catawbaindian.net/			
-	- Eastern Band of Cherokee Indians Lexington										
Contac	Name	Title	Mailing Address	Work Phone	Fax Number	Cell Phone	Email Address	URL			
Russ	ell Townsend	Tribal Historic Preservation Specialist	PO Box 455 Cherokee, NC 28719	(828) 554-6851	(828) 497-1590		russtown@nc-cherokee.com	https://ebci.com/			
Richa	rd Sneed	Principal Chief	PO Box 455 Cherokee, NC 28719	(828) 359-7002	(828) 497-7007		paxtmyer@nc-cherokee.com	https://ebci.com/			
-	- Muscogee (Creek) Nation Lexington										
Contac	Name	Title	Mailing Address	Work Phone	Fax Number	Cell Phone	Email Address	URL			
David	Hill	Principal Chief	PO Box 580 Okmulgee, OK 74447	(800) 482-1979	(918) 756-2911		dhill@mcn-nsn.gov	http://www.mcn-nsn.gov			
Cora	n Lowe-Zepeda	THPO	PO Box 580 Okmulgee, OK 74447	(918) 732-7835	(918) 758-0649		section106@mcn-nsn.gov	http://www.mcn-nsn.gov			
1 - 3 (of 3 results							« (1) » 10 ~			



County of Lexington

212 South Lake Drive, Ste. 401, Lexington SC 29072 Phone: (803)785-8121 Fax: (803)785-8188

DISASTER RECOVERY PROGRAM

April 9, 2021 VIA E-MAIL

Dr. Wenonah G. Haire THPO and Catawba Cultural Center Executive Director Catawba Indian Nation 1536 Tom Steven Road Rock Hill, SC 29730

Subject: Invitation to Comment Pursuant to Section 106 of the National Historic

Preservation Act

CDBG-DR Bagpipe Road Improvements Project Samaria Vicinity, Lexington County, South Carolina

Respond by May 10, 2021

Dear Dr. Haire:

Lexington County, South Carolina, is proposing to make improvements to a 1.3-mile segment of Bagpipe Road, an existing dirt road in the southwestern part of the county (Maps 1 and 2). The road was seriously damaged by heavy rainfall from Hurricane Joaquin in October 2015, and the proposed project will improve the flood resistance of the road and enhance the county's storm resilience and public safety. Funding for the proposed improvements is being provided by the U.S. Department of Housing and Urban Development (HUD) under a Community Development Block Grant – Disaster Recovery (CDBG-DR) grant. Lexington County is a direct recipient of the CDBG-DR grant, and it has assumed, pursuant to 24 CFR Part 58, responsibility for the federal agency's obligations to address various environmental and related laws, including Section 106 of the National Historic Preservation Act of 1966, as amended (54 U.S.C. § 306108). We are hereby inviting your comment on the project as a representative of the federally recognized Catawba Indian Nation, which has an established historical interest in the cultural resources of Lexington County.

The proposed improvements to Bagpipe Road will extend between Fairview Road (U.S. Highway 178) (33.835436°, -81.473162°) and Quattlebaum Road (33.841818°, 81.453944°). The project area is approximately 5.1 miles southeast of Batesburg-Leesville and 1.7 miles north-northwest of Exit 39 of Interstate 20 (Maps 1 and 2). The proposed project involves regrading and paving the road as a two-lane thoroughfare, generally following its existing alignment. Construction activities will include clearing vegetation, grubbing, relocating utility infrastructure, fine grading, and roadway surfacing using 2-inch hot mix asphalt surface course Type C on a 6-inch graded aggregate base course. The new road and associated drainage will be designed and constructed to carry a 25-year storm event. Where needed along that alignment, the project will also involve erosion repairs and slope stabilization.

Currently, Lexington County does not have a uniform, dedicated, right-of-way (ROW) along Bagpipe Road. A new 50-foot ROW (25 feet on either side of the road center) will be acquired for

Page 2

the improved road. Additional ROW may be needed for drainage easements along certain portions of the road. These easements are estimated to add an additional 25 feet on either side of the road centerline. This 100-foot-wide project corridor is expected to encompass all project activity areas, including those needed for staging equipment, vehicles, and supplies. So defined, the project's area of potential effects (APE) encompasses approximately 1.3 miles by 100 feet, or 16 acres. Its depth of disturbance is expected to be no more than 6 feet below the current ground surface.

Situated in the Sandhills region of South Carolina's Upper Coastal Plain physiographic province, the project area crosses moderately well drained to excessively drained soils, with small areas of very poorly drained soils located only along Thrasher Branch and Lightwood Knot Creek. Historical maps and aerial photographs show that Bagpipe Road was in existence by the late 1930s, but approximately 55 percent of the present alignment was established in the 1950s after Thrasher Branch was dammed to create the 7-acre pond immediately southwest of the road's intersection with Brightleaf Road. As currently configured, Bagpipe Road averages around 20 feet wide. Its shoulders are cleared of vegetation to variable widths. Drainage ditches flank the road along some sections, and the road crosses the detention berm and dam of the Thrasher Branch dam for a distance of approximately 630 feet (0.12 mile). Review of the archaeological site inventory of the South Carolina State Historic Preservation Office's (SHPO) online SCArchSite Geographic Information System found that there are no recorded pre-contact or historic-period Native American archaeological sites within approximately 1 mile of the project area, and the inventory shows that site density is generally low in the project vicinity.

Available information indicates that the existing road occupies a corridor that has already been disturbed by construction and maintenance activities, and the corridor is situated in an upland area with a relatively low overall potential for containing significant archaeological resources. Consequently, Lexington County's archaeological consultant recommended a finding of No Historic Properties Affected to the SHPO. On February 23, the SHPO responded in concurrence with that recommendation.

We invite your comments should you have information regarding cultural resources that might be pertinent to assessing the potential environmental effects of the project or if you have other concerns. Please provide your comments within 30 days. We will incorporate all comments received into the environmental review and will take them into consideration in planning for the proposed activity.

Please contact me with your comments or any questions at chennigan@lex-co.com or at the address in the letterhead.

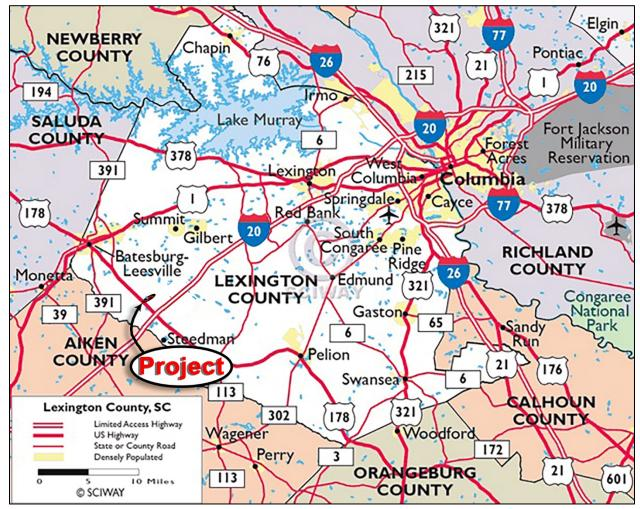
Sincerely yours,

Cindi Hennigan

Administrative, Grants & Title VI Manager

Encl. (2)

Cc: Bill Harris, Chief, Catawba Indian Nation

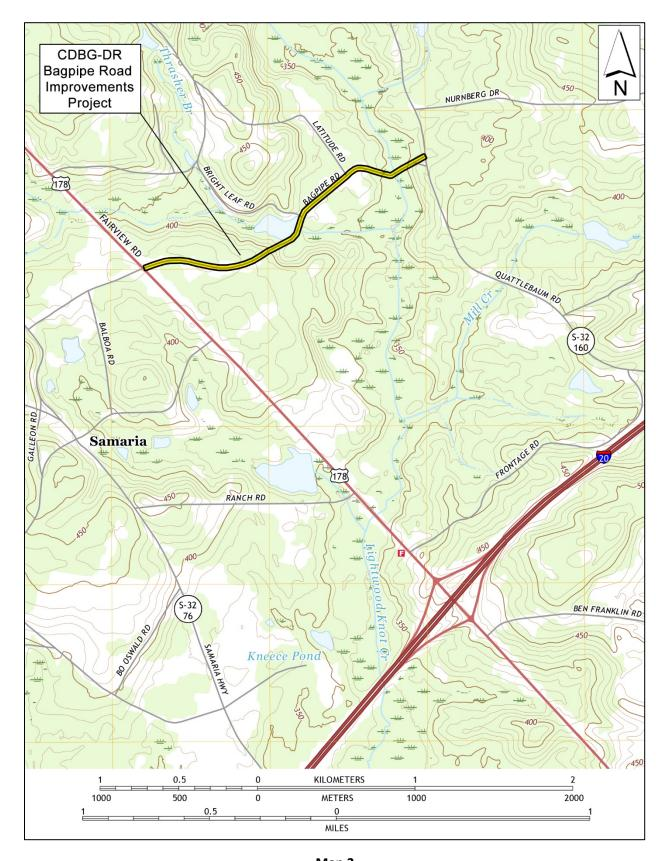


SOURCE: https://www.sciway.net/maps/cnty/lexington.html, Accessed 2/11/2021



SOURCE: HTTPS://EN.WIKIPEDIA.ORG

Map 1: Project Location



Map 2
Location of Project on a Portion of the *Steedman, SC,* USGS 7.5-minute Series Quadrangle Map, 2020 Edition



County of Lexington

212 South Lake Drive, Ste. 401, Lexington SC 29072 Phone: (803)785-8121 Fax: (803)785-8188

DISASTER RECOVERY PROGRAM

April 9, 2021 VIA E-MAIL

Mr. Bill Harris Chief Catawba Indian Nation 996 Avenue of the Nations Rock Hill, SC 29730

Subject: Invitation to Comment Pursuant to Section 106 of the National Historic

Preservation Act

CDBG-DR Bagpipe Road Improvements Project Samaria Vicinity, Lexington County, South Carolina

Respond by May 10, 2021

Dear Chief Harris:

Lexington County, South Carolina, is proposing to make improvements to a 1.3-mile segment of Bagpipe Road, an existing dirt road in the southwestern part of the county (Maps 1 and 2). The road was seriously damaged by heavy rainfall from Hurricane Joaquin in October 2015, and the proposed project will improve the flood resistance of the road and enhance the county's storm resilience and public safety. Funding for the proposed improvements is being provided by the U.S. Department of Housing and Urban Development (HUD) under a Community Development Block Grant – Disaster Recovery (CDBG-DR) grant. Lexington County is a direct recipient of the CDBG-DR grant, and it has assumed, pursuant to 24 CFR Part 58, responsibility for the federal agency's obligations to address various environmental and related laws, including Section 106 of the National Historic Preservation Act of 1966, as amended (54 U.S.C. § 306108). We are hereby inviting your comment on the project as a representative of the federally recognized Catawba Indian Nation, which has an established historical interest in the cultural resources of Lexington County.

The proposed improvements to Bagpipe Road will extend between Fairview Road (U.S. Highway 178) (33.835436°, -81.473162°) and Quattlebaum Road (33.841818°, 81.453944°). The project area is approximately 5.1 miles southeast of Batesburg-Leesville and 1.7 miles north-northwest of Exit 39 of Interstate 20 (Maps 1 and 2). The proposed project involves regrading and paving the road as a two-lane thoroughfare, generally following its existing alignment. Construction activities will include clearing vegetation, grubbing, relocating utility infrastructure, fine grading, and roadway surfacing using 2-inch hot mix asphalt surface course Type C on a 6-inch graded aggregate base course. The new road and associated drainage will be designed and constructed to carry a 25-year storm event. Where needed along that alignment, the project will also involve erosion repairs and slope stabilization.

Currently, Lexington County does not have a uniform, dedicated, right-of-way (ROW) along Bagpipe Road. A new 50-foot ROW (25 feet on either side of the road center) will be acquired for

Page 2

the improved road. Additional ROW may be needed for drainage easements along certain portions of the road. These easements are estimated to add an additional 25 feet on either side of the road centerline. This 100-foot-wide project corridor is expected to encompass all project activity areas, including those needed for staging equipment, vehicles, and supplies. So defined, the project's area of potential effects (APE) encompasses approximately 1.3 miles by 100 feet, or 16 acres. Its depth of disturbance is expected to be no more than 6 feet below the current ground surface.

Situated in the Sandhills region of South Carolina's Upper Coastal Plain physiographic province, the project area crosses moderately well drained to excessively drained soils, with small areas of very poorly drained soils located only along Thrasher Branch and Lightwood Knot Creek. Historical maps and aerial photographs show that Bagpipe Road was in existence by the late 1930s, but approximately 55 percent of the present alignment was established in the 1950s after Thrasher Branch was dammed to create the 7-acre pond immediately southwest of the road's intersection with Brightleaf Road. As currently configured, Bagpipe Road averages around 20 feet wide. Its shoulders are cleared of vegetation to variable widths. Drainage ditches flank the road along some sections, and the road crosses the detention berm and dam of the Thrasher Branch dam for a distance of approximately 630 feet (0.12 mile). Review of the archaeological site inventory of the South Carolina State Historic Preservation Office's (SHPO) online SCArchSite Geographic Information System found that there are no recorded pre-contact or historic-period Native American archaeological sites within approximately 1 mile of the project area, and the inventory shows that site density is generally low in the project vicinity.

Available information indicates that the existing road occupies a corridor that has already been disturbed by construction and maintenance activities, and the corridor is situated in an upland area with a relatively low overall potential for containing significant archaeological resources. Consequently, Lexington County's archaeological consultant recommended a finding of No Historic Properties Affected to the SHPO. On February 23, the SHPO responded in concurrence with that recommendation.

We invite your comments should you have information regarding cultural resources that might be pertinent to assessing the potential environmental effects of the project or if you have other concerns. **Please provide your comments within 30 days**. We will incorporate all comments received into the environmental review and will take them into consideration in planning for the proposed activity.

Please contact me with your comments or any questions at chennigan@lex-co.com or at the address in the letterhead.

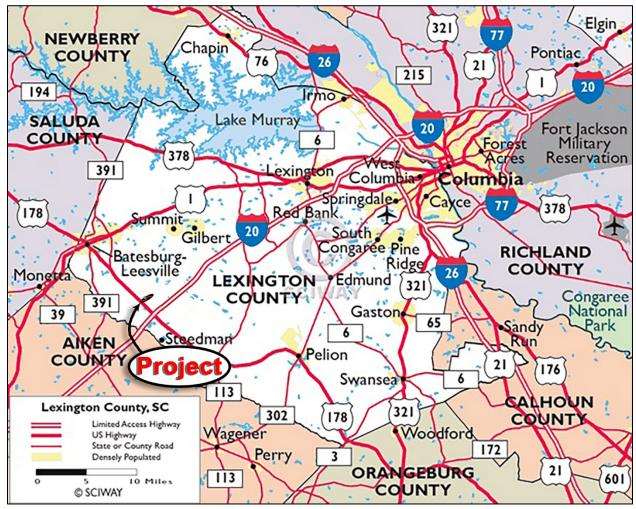
Sincerely yours,

Cindi Hennigan

Administrative, Grants & Title VI Manager

Encl. (2)

Cc: Wenonah G. Haire, THPO, Catawba Indian Nation

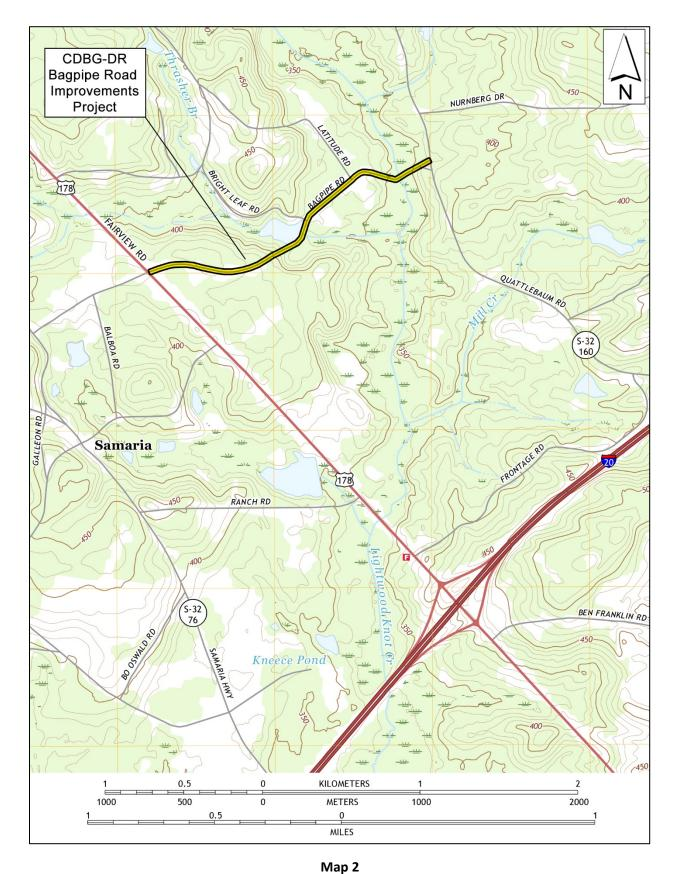


SOURCE: https://www.sciway.net/maps/cnty/lexington.html, Accessed 2/11/2021



SOURCE: HTTPS://EN.WIKIPEDIA.ORG

Map 1: Project Location



Location of Project on a Portion of the *Steedman, SC,* USGS 7.5-minute Series Quadrangle Map, 2020 Edition



County of Lexington

212 South Lake Drive, Ste. 401, Lexington SC 29072 Phone: (803)785-8121 Fax: (803)785-8188

DISASTER RECOVERY PROGRAM

April 9, 2021 VIA E-MAIL

Mr. Russell Townsend Tribal Historic Preservation Specialist Eastern Band of Cherokee Indians P.O. Box 455 Cherokee, NC 28719

Subject: Invitation to Comment Pursuant to Section 106 of the National Historic

Preservation Act

CDBG-DR Bagpipe Road Improvements Project Samaria Vicinity, Lexington County, South Carolina

Respond by May 10, 2021

Dear Mr. Townsend:

Lexington County, South Carolina, is proposing to make improvements to a 1.3-mile segment of Bagpipe Road, an existing dirt road in the southwestern part of the county (Maps 1 and 2). The road was seriously damaged by heavy rainfall from Hurricane Joaquin in October 2015, and the proposed project will improve the flood resistance of the road and enhance the county's storm resilience and public safety. Funding for the proposed improvements is being provided by the U.S. Department of Housing and Urban Development (HUD) under a Community Development Block Grant – Disaster Recovery (CDBG-DR) grant. Lexington County is a direct recipient of the CDBG-DR grant, and it has assumed, pursuant to 24 CFR Part 58, responsibility for the federal agency's obligations to address various environmental and related laws, including Section 106 of the National Historic Preservation Act of 1966, as amended (54 U.S.C. § 306108). We are hereby inviting your comment on the project as a representative of the federally recognized Eastern Band of Cherokee Indians, which has an established historical interest in the cultural resources of Lexington County.

The proposed improvements to Bagpipe Road will extend between Fairview Road (U.S. Highway 178) (33.835436°, -81.473162°) and Quattlebaum Road (33.841818°, 81.453944°). The project area is approximately 5.1 miles southeast of Batesburg-Leesville and 1.7 miles north-northwest of Exit 39 of Interstate 20 (Maps 1 and 2). The proposed project involves regrading and paving the road as a two-lane thoroughfare, generally following its existing alignment. Construction activities will include clearing vegetation, grubbing, relocating utility infrastructure, fine grading, and roadway surfacing using 2-inch hot mix asphalt surface course Type C on a 6-inch graded aggregate base course. The new road and associated drainage will be designed and constructed to carry a 25-year storm event. Where needed along that alignment, the project will also involve erosion repairs and slope stabilization.

Currently, Lexington County does not have a uniform, dedicated, right-of-way (ROW) along Bagpipe Road. A new 50-foot ROW (25 feet on either side of the road center) will be acquired for

Page 2

the improved road. Additional ROW may be needed for drainage easements along certain portions of the road. These easements are estimated to add an additional 25 feet on either side of the road centerline. This 100-foot-wide project corridor is expected to encompass all project activity areas, including those needed for staging equipment, vehicles, and supplies. So defined, the project's area of potential effects (APE) encompasses approximately 1.3 miles by 100 feet, or 16 acres. Its depth of disturbance is expected to be no more than 6 feet below the current ground surface.

Situated in the Sandhills region of South Carolina's Upper Coastal Plain physiographic province, the project area crosses moderately well drained to excessively drained soils, with small areas of very poorly drained soils located only along Thrasher Branch and Lightwood Knot Creek. Historical maps and aerial photographs show that Bagpipe Road was in existence by the late 1930s, but approximately 55 percent of the present alignment was established in the 1950s after Thrasher Branch was dammed to create the 7-acre pond immediately southwest of the road's intersection with Brightleaf Road. As currently configured, Bagpipe Road averages around 20 feet wide. Its shoulders are cleared of vegetation to variable widths. Drainage ditches flank the road along some sections, and the road crosses the detention berm and dam of the Thrasher Branch dam for a distance of approximately 630 feet (0.12 mile). Review of the archaeological site inventory of the South Carolina State Historic Preservation Office's (SHPO) online SCArchSite Geographic Information System found that there are no recorded pre-contact or historic-period Native American archaeological sites within approximately 1 mile of the project area, and the inventory shows that site density is generally low in the project vicinity.

Available information indicates that the existing road occupies a corridor that has already been disturbed by construction and maintenance activities, and the corridor is situated in an upland area with a relatively low overall potential for containing significant archaeological resources. Consequently, Lexington County's archaeological consultant recommended a finding of No Historic Properties Affected to the SHPO. On February 23, the SHPO responded in concurrence with that recommendation.

We invite your comments should you have information regarding cultural resources that might be pertinent to assessing the potential environmental effects of the project or if you have other concerns. Please provide your comments within 30 days. We will incorporate all comments received into the environmental review and will take them into consideration in planning for the proposed activity.


Please contact me with your comments or any questions at chennigan@lex-co.com or at the address in the letterhead.

Sincerely yours,

Cindi Hennigan

Administrative, Grants & Title VI Manager

Cc: Richard Sneed, Principal Chief, Eastern Band of Cherokee Indians




SOURCE: https://www.sciway.net/maps/cnty/lexington.html, Accessed 2/11/2021



SOURCE: HTTPS://EN.WIKIPEDIA.ORG

Map 1: Project Location



Location of Project on a Portion of the *Steedman, SC,* USGS 7.5-minute Series Quadrangle Map, 2020 Edition



County of Lexington

212 South Lake Drive, Ste. 401, Lexington SC 29072 Phone: (803)785-8121 Fax: (803)785-8188

DISASTER RECOVERY PROGRAM

April 9, 2021 VIA E-MAIL

Mr. Richard Sneed Principal Chief Eastern Band of Cherokee Indians P.O. Box 455 Cherokee, NC 28719

Subject: Invitation to Comment Pursuant to Section 106 of the National Historic

Preservation Act

CDBG-DR Bagpipe Road Improvements Project Samaria Vicinity, Lexington County, South Carolina

Respond by May 10, 2021

Dear Chief Sneed:

Lexington County, South Carolina, is proposing to make improvements to a 1.3-mile segment of Bagpipe Road, an existing dirt road in the southwestern part of the county (Maps 1 and 2). The road was seriously damaged by heavy rainfall from Hurricane Joaquin in October 2015, and the proposed project will improve the flood resistance of the road and enhance the county's storm resilience and public safety. Funding for the proposed improvements is being provided by the U.S. Department of Housing and Urban Development (HUD) under a Community Development Block Grant – Disaster Recovery (CDBG-DR) grant. Lexington County is a direct recipient of the CDBG-DR grant, and it has assumed, pursuant to 24 CFR Part 58, responsibility for the federal agency's obligations to address various environmental and related laws, including Section 106 of the National Historic Preservation Act of 1966, as amended (54 U.S.C. § 306108). We are hereby inviting your comment on the project as a representative of the federally recognized Eastern Band of Cherokee Indians, which has an established historical interest in the cultural resources of Lexington County.

The proposed improvements to Bagpipe Road will extend between Fairview Road (U.S. Highway 178) (33.835436°, -81.473162°) and Quattlebaum Road (33.841818°, 81.453944°). The project area is approximately 5.1 miles southeast of Batesburg-Leesville and 1.7 miles north-northwest of Exit 39 of Interstate 20 (Maps 1 and 2). The proposed project involves regrading and paving the road as a two-lane thoroughfare, generally following its existing alignment. Construction activities will include clearing vegetation, grubbing, relocating utility infrastructure, fine grading, and roadway surfacing using 2-inch hot mix asphalt surface course Type C on a 6-inch graded aggregate base course. The new road and associated drainage will be designed and constructed to carry a 25-year storm event. Where needed along that alignment, the project will also involve erosion repairs and slope stabilization.

Currently, Lexington County does not have a uniform, dedicated, right-of-way (ROW) along Bagpipe Road. A new 50-foot ROW (25 feet on either side of the road center) will be acquired for the improved road. Additional ROW may be needed for drainage easements along certain portions

Page 2

of the road. These easements are estimated to add an additional 25 feet on either side of the road centerline. This 100-foot-wide project corridor is expected to encompass all project activity areas, including those needed for staging equipment, vehicles, and supplies. So defined, the project's area of potential effects (APE) encompasses approximately 1.3 miles by 100 feet, or 16 acres. Its depth of disturbance is expected to be no more than 6 feet below the current ground surface.

Situated in the Sandhills region of South Carolina's Upper Coastal Plain physiographic province, the project area crosses moderately well drained to excessively drained soils, with small areas of very poorly drained soils located only along Thrasher Branch and Lightwood Knot Creek. Historical maps and aerial photographs show that Bagpipe Road was in existence by the late 1930s, but approximately 55 percent of the present alignment was established in the 1950s after Thrasher Branch was dammed to create the 7-acre pond immediately southwest of the road's intersection with Brightleaf Road. As currently configured, Bagpipe Road averages around 20 feet wide. Its shoulders are cleared of vegetation to variable widths. Drainage ditches flank the road along some sections, and the road crosses the detention berm and dam of the Thrasher Branch dam for a distance of approximately 630 feet (0.12 mile). Review of the archaeological site inventory of the South Carolina State Historic Preservation Office's (SHPO) online SCArchSite Geographic Information System found that there are no recorded pre-contact or historic-period Native American archaeological sites within approximately 1 mile of the project area, and the inventory shows that site density is generally low in the project vicinity.

Available information indicates that the existing road occupies a corridor that has already been disturbed by construction and maintenance activities, and the corridor is situated in an upland area with a relatively low overall potential for containing significant archaeological resources. Consequently, Lexington County's archaeological consultant recommended a finding of No Historic Properties Affected to the SHPO. On February 23, the SHPO responded in concurrence with that recommendation.

We invite your comments should you have information regarding cultural resources that might be pertinent to assessing the potential environmental effects of the project or if you have other concerns. **Please provide your comments within 30 days**. We will incorporate all comments received into the environmental review and will take them into consideration in planning for the proposed activity.

Please contact me with your comments or any questions at chennigan@lex-co.com or at the address in the letterhead.


Sincerely yours,

Cindi Hennigan

Administrative, Grants & Title VI Manager

Encl. (2)

Cc: Russell Townsend, Tribal Historic Preservation Specialist, Eastern Band of Cherokee Indians




SOURCE: https://www.sciway.net/maps/cnty/lexington.html, Accessed 2/11/2021



SOURCE: HTTPS://EN.WIKIPEDIA.ORG

Map 1: Project Location



Location of Project on a Portion of the *Steedman, SC,* USGS 7.5-minute Series Quadrangle Map, 2020 Edition



County of Lexington

212 South Lake Drive, Ste. 401, Lexington SC 29072 Phone: (803)785-8121 Fax: (803)785-8188

DISASTER RECOVERY PROGRAM

April 9, 2021 VIA E-MAIL

Mr. David Hill Principal Chief Muscogee (Creek) Nation P.O. Box 580 Okmulgee, OK 74447

Subject: Invitation to Comment Pursuant to Section 106 of the National Historic

Preservation Act

CDBG-DR Bagpipe Road Improvements Project Samaria Vicinity, Lexington County, South Carolina

Respond by May 10, 2021

Dear Chief Hill:

Lexington County, South Carolina, is proposing to make improvements to a 1.3-mile segment of Bagpipe Road, an existing dirt road in the southwestern part of the county (Maps 1 and 2). The road was seriously damaged by heavy rainfall from Hurricane Joaquin in October 2015, and the proposed project will improve the flood resistance of the road and enhance the county's storm resilience and public safety. Funding for the proposed improvements is being provided by the U.S. Department of Housing and Urban Development (HUD) under a Community Development Block Grant – Disaster Recovery (CDBG-DR) grant. Lexington County is a direct recipient of the CDBG-DR grant, and it has assumed, pursuant to 24 CFR Part 58, responsibility for the federal agency's obligations to address various environmental and related laws, including Section 106 of the National Historic Preservation Act of 1966, as amended (54 U.S.C. § 306108). We are hereby inviting your comment on the project as a representative of the federally recognized Muscogee (Creek) Nation, which has an established historical interest in the cultural resources of Lexington County.

The proposed improvements to Bagpipe Road will extend between Fairview Road (U.S. Highway 178) (33.835436°, -81.473162°) and Quattlebaum Road (33.841818°, 81.453944°). The project area is approximately 5.1 miles southeast of Batesburg-Leesville and 1.7 miles north-northwest of Exit 39 of Interstate 20 (Maps 1 and 2). The proposed project involves regrading and paving the road as a two-lane thoroughfare, generally following its existing alignment. Construction activities will include clearing vegetation, grubbing, relocating utility infrastructure, fine grading, and roadway surfacing using 2-inch hot mix asphalt surface course Type C on a 6-inch graded aggregate base course. The new road and associated drainage will be designed and constructed to carry a 25-year storm event. Where needed along that alignment, the project will also involve erosion repairs and slope stabilization.

Currently, Lexington County does not have a uniform, dedicated, right-of-way (ROW) along Bagpipe Road. A new 50-foot ROW (25 feet on either side of the road center) will be acquired for

Page 2

the improved road. Additional ROW may be needed for drainage easements along certain portions of the road. These easements are estimated to add an additional 25 feet on either side of the road centerline. This 100-foot-wide project corridor is expected to encompass all project activity areas, including those needed for staging equipment, vehicles, and supplies. So defined, the project's area of potential effects (APE) encompasses approximately 1.3 miles by 100 feet, or 16 acres. Its depth of disturbance is expected to be no more than 6 feet below the current ground surface.

Situated in the Sandhills region of South Carolina's Upper Coastal Plain physiographic province, the project area crosses moderately well drained to excessively drained soils, with small areas of very poorly drained soils located only along Thrasher Branch and Lightwood Knot Creek. Historical maps and aerial photographs show that Bagpipe Road was in existence by the late 1930s, but approximately 55 percent of the present alignment was established in the 1950s after Thrasher Branch was dammed to create the 7-acre pond immediately southwest of the road's intersection with Brightleaf Road. As currently configured, Bagpipe Road averages around 20 feet wide. Its shoulders are cleared of vegetation to variable widths. Drainage ditches flank the road along some sections, and the road crosses the detention berm and dam of the Thrasher Branch dam for a distance of approximately 630 feet (0.12 mile). Review of the archaeological site inventory of the South Carolina State Historic Preservation Office's (SHPO) online SCArchSite Geographic Information System found that there are no recorded pre-contact or historic-period Native American archaeological sites within approximately 1 mile of the project area, and the inventory shows that site density is generally low in the project vicinity.

Available information indicates that the existing road occupies a corridor that has already been disturbed by construction and maintenance activities, and the corridor is situated in an upland area with a relatively low overall potential for containing significant archaeological resources. Consequently, Lexington County's archaeological consultant recommended a finding of No Historic Properties Affected to the SHPO. On February 23, the SHPO responded in concurrence with that recommendation.

We invite your comments should you have information regarding cultural resources that might be pertinent to assessing the potential environmental effects of the project or if you have other concerns. **Please provide your comments within 30 days**. We will incorporate all comments received into the environmental review and will take them into consideration in planning for the proposed activity.

Please contact me with your comments or any questions at chennigan@lex-co.com or at the address in the letterhead.


Sincerely yours,

Ciliui rieillilgali

Administrative, Grants & Title VI Manager

Encl. (2)

Cc: Corain Lowe-Zepeda, THPO, Muscogee (Creek) Nation




SOURCE: https://www.sciway.net/maps/cnty/lexington.html, Accessed 2/11/2021



SOURCE: HTTPS://EN.WIKIPEDIA.ORG

Map 1: Project Location



Location of Project on a Portion of the *Steedman, SC,* USGS 7.5-minute Series Quadrangle Map, 2020 Edition



County of Lexington

212 South Lake Drive, Ste. 401, Lexington SC 29072 Phone: (803)785-8121 Fax: (803)785-8188

DISASTER RECOVERY PROGRAM

April 9, 2021 VIA E-MAIL

Ms. Corain Lowe-Zepeda Tribal Historic Preservation Officer Muscogee (Creek) Nation P.O. Box 580 Okmulgee, OK 74447

Subject: Invitation to Comment Pursuant to Section 106 of the National Historic

Preservation Act

CDBG-DR Bagpipe Road Improvements Project Samaria Vicinity, Lexington County, South Carolina

Respond by May 10, 2021

Dear Ms. Lowe-Zepeda:

Lexington County, South Carolina, is proposing to make improvements to a 1.3-mile segment of Bagpipe Road, an existing dirt road in the southwestern part of the county (Maps 1 and 2). The road was seriously damaged by heavy rainfall from Hurricane Joaquin in October 2015, and the proposed project will improve the flood resistance of the road and enhance the county's storm resilience and public safety. Funding for the proposed improvements is being provided by the U.S. Department of Housing and Urban Development (HUD) under a Community Development Block Grant – Disaster Recovery (CDBG-DR) grant. Lexington County is a direct recipient of the CDBG-DR grant, and it has assumed, pursuant to 24 CFR Part 58, responsibility for the federal agency's obligations to address various environmental and related laws, including Section 106 of the National Historic Preservation Act of 1966, as amended (54 U.S.C. § 306108). We are hereby inviting your comment on the project as a representative of the federally recognized Muscogee (Creek) Nation, which has an established historical interest in the cultural resources of Lexington County.

The proposed improvements to Bagpipe Road will extend between Fairview Road (U.S. Highway 178) (33.835436°, -81.473162°) and Quattlebaum Road (33.841818°, 81.453944°). The project area is approximately 5.1 miles southeast of Batesburg-Leesville and 1.7 miles north-northwest of Exit 39 of Interstate 20 (Maps 1 and 2). The proposed project involves regrading and paving the road as a two-lane thoroughfare, generally following its existing alignment. Construction activities will include clearing vegetation, grubbing, relocating utility infrastructure, fine grading, and roadway surfacing using 2-inch hot mix asphalt surface course Type C on a 6-inch graded aggregate base course. The new road and associated drainage will be designed and constructed to carry a 25-year storm event. Where needed along that alignment, the project will also involve erosion repairs and slope stabilization.

Currently, Lexington County does not have a uniform, dedicated, right-of-way (ROW) along Bagpipe Road. A new 50-foot ROW (25 feet on either side of the road center) will be acquired for

Page 2

the improved road. Additional ROW may be needed for drainage easements along certain portions of the road. These easements are estimated to add an additional 25 feet on either side of the road centerline. This 100-foot-wide project corridor is expected to encompass all project activity areas, including those needed for staging equipment, vehicles, and supplies. So defined, the project's area of potential effects (APE) encompasses approximately 1.3 miles by 100 feet, or 16 acres. Its depth of disturbance is expected to be no more than 6 feet below the current ground surface.

Situated in the Sandhills region of South Carolina's Upper Coastal Plain physiographic province, the project area crosses moderately well drained to excessively drained soils, with small areas of very poorly drained soils located only along Thrasher Branch and Lightwood Knot Creek. Historical maps and aerial photographs show that Bagpipe Road was in existence by the late 1930s, but approximately 55 percent of the present alignment was established in the 1950s after Thrasher Branch was dammed to create the 7-acre pond immediately southwest of the road's intersection with Brightleaf Road. As currently configured, Bagpipe Road averages around 20 feet wide. Its shoulders are cleared of vegetation to variable widths. Drainage ditches flank the road along some sections, and the road crosses the detention berm and dam of the Thrasher Branch dam for a distance of approximately 630 feet (0.12 mile). Review of the archaeological site inventory of the South Carolina State Historic Preservation Office's (SHPO) online SCArchSite Geographic Information System found that there are no recorded pre-contact or historic-period Native American archaeological sites within approximately 1 mile of the project area, and the inventory shows that site density is generally low in the project vicinity.

Available information indicates that the existing road occupies a corridor that has already been disturbed by construction and maintenance activities, and the corridor is situated in an upland area with a relatively low overall potential for containing significant archaeological resources. Consequently, Lexington County's archaeological consultant recommended a finding of No Historic Properties Affected to the SHPO. On February 23, the SHPO responded in concurrence with that recommendation.

We invite your comments should you have information regarding cultural resources that might be pertinent to assessing the potential environmental effects of the project or if you have other concerns. **Please provide your comments within 30 days**. We will incorporate all comments received into the environmental review and will take them into consideration in planning for the proposed activity.

Please contact me with your comments or any questions at chennigan@lex-co.com or at the address in the letterhead.


Sincerely yours,

Cindi Hennigan

Administrative, Grants & Title VI Manager

Encl. (2)

Cc: David Hill, Principal Chief, Muscogee (Creek) Nation




SOURCE: https://www.sciway.net/maps/cnty/lexington.html, Accessed 2/11/2021



SOURCE: HTTPS://EN.WIKIPEDIA.ORG

Map 1: Project Location



Location of Project on a Portion of the *Steedman, SC,* USGS 7.5-minute Series Quadrangle Map, 2020 Edition